




GOVERNMENT OF MAKUENI COUNTY

EMALI-SULTAN HAMUD MUNICIPAL INTEGRATED DEVELOPMENT PLAN (IDeP) 2023-2027



EMALI-SULTAN HAMUD MUNICIPALITY

Vision

A well planned, economically resilient and green municipality with a high quality of life

Mission

To improve the livelihoods of each household through integration of technology, socio-economic development and nature-based solutions for inclusive, effective and efficient service delivery

Core Values

Citizen focused

Creativity & Innovativeness

Transparency and Accountability

Teamwork

Integrity

Efficiency

TABLE OF CONTENTS

LIST OF TABLES	VII
LIST OF FIGURES	VIII
LIST OF MAPS	VIII
LIST OF CHARTS	IX
LIST OF ABBREVIATIONS	
PREFACE	
ACKNOWLEDGEMENT	XIV
EXECUTIVE SUMMARY	XVI
1 CHAPTER ONE	1
INTRODUCTION	1
1.1 Overview	
1.3 OBJECTIVES OF EMALI-SULTAN HAMUD MUNICIPALITY	
1.4 THE MUNICIPAL BOARD AND ITS FUNCTIONS	
1.5 OBJECTIVES OF PREPARATION OF INTEGRATED DEVELOPMENT PLAN	5
1.6 CONSULTANCY SCOPE OF WORK	
1.7 Methodology	6
1.7.1 Overview	6
1.7.2 Execution Methodology	
1.8 STAKEHOLDER ENGAGEMENT AND PUBLIC PARTICIPATION	
1.8.1 Importance of Public Participation and Stakeholder Engagement	
1.8.2 Stakeholders Mapping and Engagement	
2 CHAPTER TWO	23
LOCATIONAL CONTEXT	23
2.1 Location	23
2.2 Administrative Units	30
2.2.1 Area Coverage by the Sub-Counties and Wards Administrative Units	30
2.2.2 Area Coverage by the Sub- Locations Administrative Units	
2.3 Urban Centres within the Municipality	32
3 CHAPTER THREE	33
POLICY AND LEGAL FRAMEWORK	33
2.1.1 Overview	22

3.1.2	IDeP linkages with Policy Frameworks	33
3.1.3		
3.1.4	Existing County Government Policy Documents, Strategies and Plans	49
4 CH	APTER FOUR	56
SITUAT	IONAL ANALYSIS	56
4.1 O	VERVIEW	56
4.2 N	ATURAL AND PHYSICAL ENVIRONMENT	56
4.2.1	Climate	56
4.2.2	Hydrology and Drainage	57
4.2.3	Topography	60
4.2.4	Agro-ecological Zones	60
4.2.5	Vegetation	62
4.2.6	Soil Characteristics	62
4.3 Po	DPULATION	65
4.3.1	Population Breakdown by Ward and sub-location	65
4.3.2	Population by Urban Centre	67
4.3.3	Population Projection	68
4.4 M	UNICIPALITY SOCIAL SERVICES AND AMENITIES	70
4.4.1	Education	70
4.4.2	Health Facilities	73
4.4.3	Religious Institutions	77
4.4.4	Security	77
4.5 E	CONOMIC ANALYSIS	77
4.5.1	Urban economy	78
4.5.2	Municipal Revenue Base	81
4.6 U	RBAN INFRASTRUCTURE AND SERVICES	84
4.6.1	Transport Infrastructure	84
4.6.2	Water Supply	93
4.6.3	Sanitation	94
4.6.4	Solid Waste Management	95
4.6.5	Energy	95
4.6.6	ICT and Internet Connection	96
4.7 U	RBANIZATION TRENDS	96
4.8 U	rban Housing	97
4.9 U	RBAN SOCIAL ISSUES AND MARGINALIZED GROUPS	100
4.10	URBAN DISASTER AND RISK MANAGEMENT	100
4.11	Urban Land Tenure	100
4.12	EXISTING MUNICIPAL INSTITUTION FRAMEWORK	101
113	I IDDAN CDOSS CLITTING ISSUES	101

4.14	SUMMARY OF THE EMERGING ISSUES	102
5 CF	IAPTER FIVE	106
SPATIA	AL DEVELOPMENT FRAMEWORK	106
5.1	Overview	106
5.2	STRUCTURING ELEMENTS	106
5.2	.1 Transportation Network	106
5.2	.2 Existing urban centers and existing developments	108
5.2	.3 Natural Features	110
5.3	PROPOSED STRUCTURE PLAN	112
5.3	.1 General guidelines for the residential and commercial zones	115
6 CF	IAPTER SIX	116
	PRAL DEVELOPMENT STRATEGIES AND IMPLEMENTATION	
FRAM	EWORK	116
	Overview	
6.2	ECONOMIC DEVELOPMENT STRATEGIES	116
6.3	Urban Infrastructure Improvement Strategy	126
6.3	1 1 83	
6.3	.2 Health improvement Strategies	147
6.3	.3 Education strategies	151
6.3	<i>U</i>	
6.3	.5 Information Communication Technology (ICT)	159
6.3	.6 Community facilities	164
	WATER SUPPLY IMPROVEMENT STRATEGIES	
	Environmental Conservation Strategies	
	WASTE MANAGEMENT STRATEGIES	
	DISASTER MANAGEMENT STRATEGIES	
	HOUSING IMPROVEMENT STRATEGIES	
	Urban Planning and Development Control	
6.9	1	
6.10	Urban Agriculture Strategy	
6.11	SOCIAL ISSUES AND MARGINALIZED GROUPS STRATEGY	
6.12	MUNICIPAL REVENUE GENERATION STRATEGY	
6.13	MUNICIPAL GOVERNANCE AND STRATEGIC DIRECTION	
	3.1 Vision Statement	
	3.2 Mission Statement	
	3.3 Core Values	
6.1	3.4 Municipal Governance and Management	222

7	CHAPTER SEVEN	229
PRIO	RITY PROJECTS, CAPITAL INVESTMENT AND INSTITUTIONAL	
	ANGEMENT	229
7.1	PRIORITIZED PROJECTS	229
7.2	Capital Investment Plan – Resource Framework	242
7.3	CAPITAL INVESTMENT PLAN	242
7	.3.1 Municipal Governance	244
7	.3.2 Urban Planning and Development	245
7	.3.3 Economy Sector	247
7	.3.4 Infrastructure and services	250
7	.3.5 Environmental, Conservation and Disaster Management Sector	257
7	.3.6 Housing Sector	259
7	.3.7 Social Welfare and Urban Agriculture	260
7	.3.8 Funding the Capital Investment	262
7	.3.9 Institutional Framework	262
8 (CHAPTER EIGHT	264
MON	ITORING AND EVALUATION MECHANISM	264
8.1	OVERVIEW	264
8.2	OBJECTIVES OF THE MUNICIPAL MONITORING AND EVALUATION FRAMEWORK	264
8.3	IMPORTANCE OF MONITORING AND EVALUATION	265
8.4	DATA COLLECTION, ANALYSIS AND REPORTING	265
8.5	EVALUATION DESIGN AND APPROACH	266
8.6	MUNICIPALITY MONITORING AND EVALUATION SYSTEMS	266
8.7	DISSEMINATION, FEEDBACK MECHANISM, CITIZEN ENGAGEMENT AND LEARNING	266
8.8	EVALUATION PLAN	267
8.9	MONITORING AND EVALUATION OUTCOME INDICATORS	268
REFE	CRENCES	278
APPE	NDIX 1: STAKEHOLDER ENGAGEMENT CONCERNS	280
APPF	NDIX 2: ATTENDANCE LISTS	292

LIST OF TABLES

Table 1: Execution Methodology	7
Table 2: Stakeholder Engagement Matrix	12
Table 3: Administrative Units by Sub-Counties	30
Table 4: Urban Centres in Context to Sub-Counties and Wards	32
Table 5: Climatic Analyses	56
Table 6: Weather by Month and Averages Emali-Sultan Hamud	
Table 7: Agro-Ecological Zone Description	60
Table 8: Soil Characteristics	62
Table 9: Population Breakdown by Ward and Sub-location	65
Table 10: Population of the Major Urban Centres within the Municipality	67
Table 11: Municipality's Population Projection	68
Table 12: Number of Health facilities within the municipality	73
Table 13: Sources and Revenue Collected in the financial year 2020/2021	81
Table 14: Sources and Revenue Collected in the financial year 2021/2022	82
Table 15: Sources and Revenue Collected in the financial year 2022/2023	83
Table 16: Broad Land Use Classification	112
Table 17: General Development Guidelines	
Table 18: Economic Development Strategies	117
Table 19: Proposed Transport Network Interventions	
Table 20: Transportation Strategies and Implementation Framework	136
Table 21: Health improvement Strategies	148
Table 22: Education Strategies	151
Table 23: Sustainable Urban Energy Strategies	156
Table 24: Information Communication Technology (ICT)	160
Table 25: Community facilities	164
Table 26: Water Supply Improvement Strategies	169
Table 27: Environmental Conservation strategies	173
Table 28: Waste management strategies	182
Table 29: Disaster Management strategies	189
Table 30: Housing Improvement Strategies	196
Table 31: Urban Planning and Development Strategies	199
Table 32: Urban Sprawl and Urban Decay Strategies	203
Table 33 Urban Agriculture Strategies	204
Table 34 Social Issues Strategies	211
Table 35 : Revenue Generation Strategies	
Table 36: Municipal Governance and Management	225
Table 37 : Priority Projects	229

LIST OF FIGURES

Figure 1: Summarized Methodology	_ 7
Figure 2: stakeholder's sensitization and awareness creation engagement forums	
Figure 3: Presentation of the draft plan to the stakeholders for their inputs and validation	_ 20
Figure 4: Presentation of the draft plan to the municipal board for their inputs	_ 21
Figure 5 : Some of the open air markets within the municipality	_ 79
Figure 6 Informal business activities within Sultan-Hamud Town	_ 80
Figure 7 Informal business activities within Emali Town	_ 80
Figure 8 : A section of Nairobi-Sultan Hamud-Emali-Mombasa Road (A8)	_ 85
Figure 9 : Emali-Loitokitok Road (A5)	_ 85
Figure 10: Several Road Infrastructure in Emali and Sultan Hamud Towns	_ 86
Figure 11: Road Condition within Sultan-Hamud Town	_ 90
Figure 12: Road Condition within Emali Town	_ 90
Figure 13: Lorry Parking lot at Sultan Hamud	_ 92
Figure 14: Emali SGR terminus and SGR & Old Railway line in Emali	_ 93
Figure 15: Improper waste management	_ 95
Figure 16: Telecommunication mast in Sultan Hamud and Emali Towns	_ 96
Figure 17: Housing Typologies	_ 98
Figure 18: Dilapidated structures within the urban centres	_ 99
LIST OF MAPS	
Map 1: Municipality Boundary	2
Map 2: Emali-Sultan Hamud Municipality Location: National Context	_ 25
Map 3: Emali-Sultan Hamud Municipality Location: Regional Context	_ 26
Map 4: Emali-Sultan Hamud Municipality Location: Local Context	_ 27
Map 5: Sub-County Context	_ 28
Map 6: Ward Sub-County Context	_ 29
Map 7: Sub-Location Context	_ 31
Map 8: Natural Features within the Municipality	_ 58
Map 9: Triangulated Irregular Network	_ 59
Map 10: Agro-ecological zone	_ 61
Map 11: Soil Map	
Map 12: Early Childhood Development and Education Centre (ECDE) Accessibility Index _	
Map 13: Primary School Accessibility Index	
Map 14: Public Secondary School Accessibility Index	
Map 15: Dispensary Accessibility Index	
Map 16: Health Centre & Sub-County Accessibility Index	
Map 17: Existing Municipality Road Network	
Map 18: Sultan Hamud Town Existing Road Network	_ 88

Emali-Sultan Hamud Municipal Integrated Development Plan (2023 – 2027)

Map 19: Emali Town Existing Road Network	89
Map 20: Existing Transportation Network	107
Map 21: Existing Urban Centers	109
Map 22: Existing Natural Features	111
Map 23: Proposed Structure Plan	114
Map 24: Emali-Sultan Hamud Municipality Proposed Road Network	131
Map 25: Proposed Road for expansion within Emali town CBD	133
Map 26: Proposed Road for widening and upgrading within Sultan-Hamud Town	134
LIST OF CHARTS	
Chart 1: Water Supply by Source	94

LIST OF ABBREVIATIONS

AHP	Affordable Housing Program
CAP	Chapter
CBD	Central Business District
CSP	County Spatial Plan
CIP	Capital Investment Plan
CUIDS	County Urban Institutional Development Strategy
DP	Development Plan
DTFF	Decentralized Treatment Faecal Facility
EMCA	Environmental Management and Coordination Act
FBO	Faith Based Organization
GAP	Good Agricultural Practices
GIS	Geographic Information System
ICT	Information Communication Technology
IUDeP	Integrated Urban Development Plan
KeNHA	Kenya National Highways Authority
KeRRA	Kenya Rural Roads Authority
KeUP	Kenya Urban Program
KFS	Kenya Forest Service
KMTC	Kenya Medical Training College
KNBS	Kenya National Bureau of Statistics
KURA	Kenya Urban Roads Authority
LPLUDP	Local Physical and Land Use Development Plan
MDGs	Millennium Development Goals
MMES	Municipality Monitoring and Evaluation System
NEMA	National Environment Management Authority
NLC	National Land Commission
NMT	Non-Motorized Transport
PFM	Public Finance Management

PLUPA	Physical and Land Use Planning Act
PRSP	Poverty Reduction Strategy Paper
PWD	People Living with Disability
REREC	Rural Electrification and Renewable Energy Corporation
SDGs	Sustainable Development Goals
UACA	Urban Areas and Cities Act
WRA	Water Resource Authority
WRUAs	Water Resources Users Associations

PREFACE

We are pleased to present the Emali-Sultan Hamud Integrated Development Plan that covers the period between 2023-2027. This plan represents the collective efforts and aspirations of the Emali-Sultan Hamud community, local stakeholders, and the Emali-Sultan Hamud Municipality Board and the government of Makueni County to shape the future of this region in a sustainable and inclusive manner.

The Emali-Sultan Hamud Municipality is rich in natural resources, cultural heritage, and economic potential. It serves as a vital gateway between various regions, and counties, making it a significant transportation and trade hub. However, despite its many assets, the area faces numerous challenges that require careful planning and coordinated action.

The development plan outlined in this document aims to address these challenges and harness opportunities for the benefit of the community. It is a result of extensive consultation, collaboration, and data analysis, drawing on the knowledge and perspectives of various stakeholders.

The plan is guided by the principle of sustainability, which encompasses infrastructural, spatial development, environmental, social, and economic dimensions. Our shared vision is to have a well-planned, economically resilient and green municipality with a high quality of life, and our mission is to improve the livelihoods of each household through integration of technology, socioeconomic development and nature-based solutions for inclusive, effective and efficient service delivery. We wish to create a thriving and resilient community that preserves its natural beauty, promotes social cohesion, and ensures equitable access to opportunities for all residents.

To achieve this vision, the Emali-Sultan Hamud Integrated Development Plan focuses on several key areas, including infrastructure development, economic diversification, environmental conservation, social services improvement, and municipal governance. Each of these areas is addressed through a comprehensive and integrated approach that considers their interdependencies and long-term implications.

Implementation of the plan will require collaboration between government agencies, civil society organizations, private sector entities, and the local community. It will also involve securing adequate financial resources and ensuring effective governance and accountability frameworks.

Emali-Sultan Hamud Municipal Integrated Development Plan (2023 – 2027)

We would like to extend our gratitude to all those who contributed their time, expertise, and

valuable insights in the development of this plan. Special appreciation goes to the Emali-Sultan

Hamud community for their active participation and commitment to shaping their own future.

We are confident that the Emali-Sultan Hamud Integrated Development Plan will serve as a

roadmap for sustainable growth and progress in the years to come. It is our hope that through the

implementation of this plan, the Emali-Sultan Hamud area will become a model of inclusive

development that other regions can look up to.

Thank you for your support and dedication to the betterment of the Emali-Sultan Hamud

Municipality. Let us work together to realize the full potential of this remarkable region.

H.E Hon. Mutula Kilonzo Jr, CBS

Governor,

COUNTY GOVERNMENT OF MAKUENI

xiii

ACKNOWLEDGEMENT

We would like to express our sincere gratitude and appreciation to all those who have contributed to the development of the Emali-Sultan Hamud Integrated Development Plan. Without the support and collaboration of the following individuals and organizations, this plan would not have been possible.

First and foremost, we would like to thank the Governor of Makueni County, H.E Mutula Kilonzo Jr, for his visionary leadership and unwavering commitment to the development of the Emali-Sultan Hamud Municipality. His guidance and support have been invaluable in shaping the direction of this plan.

We would also like to acknowledge the County Executive Committee Member for Lands, Physical Planning and Development, Environment, and Climate Change, Dr Sonia Nzilani and the Chief Officer Jackson Daudi, for their expertise and input in the development of this plan. Their knowledge and dedication have been instrumental in ensuring that the plan aligns with the county's overall vision and goals.

We would like to extend our appreciation to the Emali Sultan Hamud Board, the Board Chair, Anne Muthusi, and the staff members for their valuable contributions and support. Their input and guidance have been vital in shaping the strategic objectives and actions outlined in this plan.

A special mention goes to the dedicated staff of the County Government of Makueni who have worked tirelessly to provide data, insights, and technical assistance throughout the planning process. Their professionalism and expertise have significantly enriched the quality of this document.

We would also like to express our gratitude to the community of Emali-Sultan Hamud for their active participation and engagement in the planning process. Their insights, concerns, and aspirations have been at the heart of this plan, ensuring that it reflects the needs and desires of the local population.

Lastly, we would further like to acknowledge the local administration, NGOs, civil society organizations, and the diaspora for their valuable contributions and support. Their collaboration and expertise have helped to strengthen the plan's foundations and ensure its holistic approach to development.

In conclusion, we extend our deepest appreciation to the Consultant, Renaissance Planning LTD and the team of experts led by Alex Nthiwa and all individuals and organizations who have supported and contributed to the Emali-Sultan Hamud Integrated Development Plan. Together, we can work towards a prosperous and sustainable future for the Emali-Sultan Hamud area.

DR. SONNIA NZILANI

CECM LANDS PHYSICAL PLANNING AND DEVELOPMENT, ENVIRONMENT AND CLIMATE CHANGE

EXECUTIVE SUMMARY

The consultancy involved the preparation of the five-year Emali-Sultan Hamud Municipal Integrated Development Plan (IDeP) (2023-2027) in accordance with the Urban Areas and Cities Act, 2011 (amended in 2019). The municipality of Emali-Sultan Hamud was established through the Emali-Sultan Hamud Municipal Charter, as approved by the County Assembly in November 2022 and assented to by the Governor of the Government of Makueni County in December 2022. The municipality covers an approximate area of 729 square kilometers. Based on population projections from the 2019 Kenya National Bureau of Statistics (KNBS), the municipality's population is 118,037 as of 2023.

Integrated Development Planning is a process through which an overarching framework for urban governance, management, and development is formulated and executed. It serves as a comprehensive plan for the municipality, aiming to coordinate the developmental efforts of all stakeholders and their interests in a cohesive manner. Integrated development planning takes into account existing conditions, challenges, and available resources for development. This plan serves as a comprehensive document that provides a framework for governance, management, administration, and the provision of services to the residents and visitors of the municipality. The Plan is divided into **seven chapters**.

Chapter one on introduction provides an overview of the assignment, background information, Municipal Board Functions, objective of preparation of integrated development plan and consultancy scope of work. It also describes the assignment execution methodology involving the following phases: inception, stakeholder engagement, sector data collection and analyses, draft plan preparation, final plan preparation and plan approval. The chapter also explains the process of stakeholders mapping and engagement which was comprehensive involving various categories of stakeholders who were categorized into primary and secondary depending on their roles.

Some of the concerns raised by the stakeholders included: proper governance structure, adequate infrastructure and services, beautification of the major towns, environmental sustainability, proper solid and liquid waste management and proper drainage channels.

Chapter two explains the municipality's location which covers sections of Kilome, Kibwezi and Makueni Sub-Counties, the administrative units including the wards and sub-locations within the municipality boundary.

Chapter three analyses the policy, legal and regulatory frameworks that guided preparation of the IDeP.

Chapter Four explains the municipality existing situation in terms of physical and natural environment, population, social services and amenities, economic analyses, infrastructure and services, urbanization trends, housing, social issues and marginalized groups, disaster and risk management, land tenure, institutional framework and cross cutting issues. Some of the emerging issues which resulted from the analyses included; poor solid and liquid waste management, lack of proper governance structures, increased urban decay, inadequate community facilities, inadequate recreational facilities, encroached and narrow roads within the major towns, lack of modern markets, inadequate light industrial parks, untapped economic potential, impassable roads during rainy seasons, lack of value addition for agriculture products, unplanned urban resulting to uncoordinated development and lack of proper land management and administration among others.

Chapter Five provides the municipality spatial development framework that will guide land use management and utilization. It explains various structuring elements that guides municipality growth as existing transportation network (A-8 -Nairobi — Mombasa Road, A3- Kithimani - Makutano - Wamunyu - Itangini - Ukia - Emali - IBD Loitokitok, C- Meto - Ilpatimaro - Gatataek - Emutoroki - Selengei - Sultan Hamud - Kasikeu — Katuaa and C465- Simba - Thithi - Nzueni), urban centers and existing developments and natural features such as rivers. The same chapter explains the municipality's the broad land use zone and guidelines aimed at coordinating its growth.

Chapter six explains various proposed sectoral development strategies and implementation framework based on the results of the situational analyses. The strategies focused on the following sectors: economic development strategies, urban infrastructure improvement strategies, environmental, conservation and disaster management strategies, housing improvement strategies, water supply improvement strategies, urban planning and development control, urban agriculture

improvement strategies, municipal governance and management, municipal revenue generation strategies and social issues and marginalized groups strategies.

Chapter Seven describes the municipality priority projects and institutional arrangements aimed at improving the resident's standard of living. It also provides capital investment plan which identifies projects to be implemented within the five years and the cost of their implementation.

Chapter eight this chapter gives a brief description of the Monitoring and Evaluation framework in the municipality. It outlines the M&E methodology and reporting as well as M&E outcome indicators.

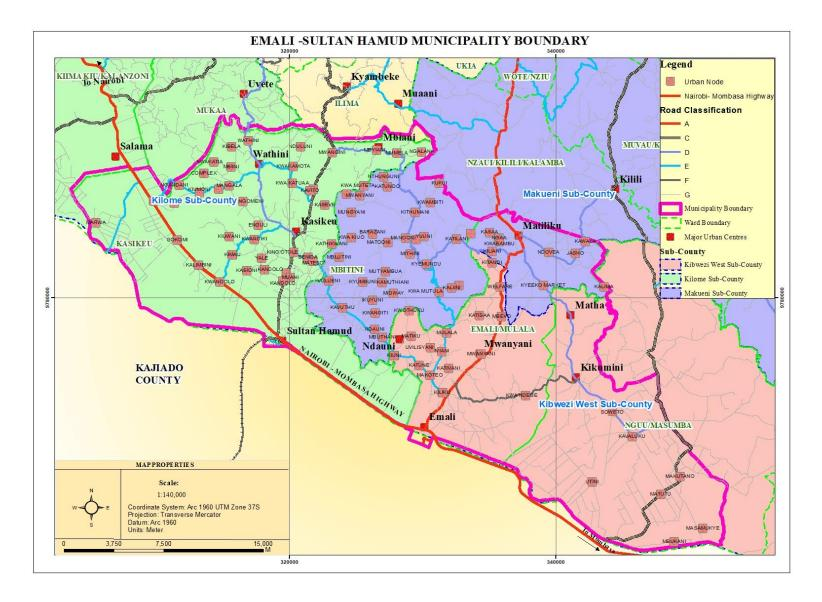
1 CHAPTER ONE

INTRODUCTION

1.1 Overview

This project involved the preparation of the five-year Integrated Development Plan (IDeP) 2023-2027 for Emali-Sultan Hamud Municipal. The IDeP was formulated in accordance with the provisions of the Urban Areas and Cities Act (No. 13 of 2011, amended in 2019). The IDeP serves as a vital corporate governance instrument, aimed at facilitating the harmonious development of the municipality by effectively coordinating all sectors, including the economy, infrastructure & services, governance, environment, disaster management, urbanization, housing, and finance, among others. This coordination is directed towards ensuring the well-being of the municipality's residents. The IDeP will also serve as the primary strategic planning tool, informing municipality-wide processes such as planning, budgeting, management, and decision-making. Additionally, it will be key in ensuring the municipal board fulfills its functions and mandate in strict accordance with the provisions stipulated urban areas and cities act, 2011 (amended, 2019).

Emali-Sultan Hamud Municipality was established through Emali-Sultan Hamud Municipal Charter as approved by the County Assembly in November 2022 and assented to by the Governor of Government of Makueni County in December 2022 in line with the Urban Areas and Cities Act (UACA) of 2011, amended 2019. The municipality covers an approximate area of 729 KM² as demonstrated in the map below. It partially covers three sub-counties where Kilome accounts for 47%, Kibwezi West (33%) and Makueni (20%). With respect to wards, the Emali-Sultan Hamud Municipality covers the entire Kasikeu, Emali/Mulala and Mbitini Wards and partially Nguu/Masumba (88.52KM²) and Nzaui/Kilili/Kalamba wards.



Map 1: Municipality Boundary

1.2 Background Information

The increased rate of urbanization in Africa is primarily driven by a growing urban population resulting from rural-urban migration. This migration is fueled by the desire to access essential amenities, including healthcare facilities, public offices, and employment opportunities. However, this rapid urbanization has given rise to various challenges, such as insufficient social and physical infrastructure, heightened unemployment, increased crime rates, environmental degradation, and the emergence of informal settlements, among others. These challenges have been exacerbated by the absence of proper governance structures and guidelines to ensure the optimal utilization of available resources.

At the local level in Kenya, cities, municipalities, and towns are grappling with similar urban challenges. These areas are characterized by uncoordinated development, untapped economic potential, emergence of informal settlements, inadequate social and physical infrastructure, unemployment, social crimes, poor management of solid and liquid waste, environmental degradation, weak governance structures, and the absence of an integrated development framework. These challenges are particularly evident within the Emali-Sultan Hamud municipality.

To foster sustainable urban development in alignment with the Sustainable Development Goals (SDG) of 2015 and Kenya Vision 2030, it is imperative to prepare an integrated development plan. The plan will serve as a guiding tool for resource utilization and create a platform for effective public participation in the management and development of the municipality.

1.3 Objectives of Emali-Sultan Hamud Municipality

The main goals of Kenyan municipalities, as outlined in the Urban Areas and Cities Act, 2011, are to support devolved governance, empower communities for self-governance and development, safeguard minority rights, ensure checks and balances and uphold the separation of powers. Municipalities also work towards securing fundamental rights like a clean environment, safe water, education, adequate housing, and sanitation. The specific objectives of the Emali-Sultan Hamud Municipality, as stipulated in the municipal charter are:

a. To ensure efficient and accountable management of the affairs of the Municipality.

- b. To provide for a governance mechanism that will enable the inhabitants of the Municipality to;
 - (i) Participate in determining the social services and regulatory framework which will best satisfy their needs and expectations;
 - (ii) Verify whether public resources and authority exercised, as the case may be, to their satisfaction; and
 - (iii) Efficiency in service delivery.
- c. To vigorously pursue the developmental opportunities which are available in the Municipality and to institute such measures as are necessary for achieving public order and the provisions of civic amenities, to enhance the quality of life of the inhabitants of the Municipality.
- d. To provide a high standard of social services in a cost-effective manner to the inhabitants of the Municipality.
- e. To promote social cohesiveness and a sense of civic duty and responsibility among the inhabitants and stakeholders in the Municipality to facilitate collective action and commitment towards achieving the goal of a harmonious and stable community.
- f. To provide for services on all matters for the Municipality's benefit.
- g. To foster the economic, social and environmental well-being of its community.

1.4 The Municipal Board and its Functions

The Urban Areas and Cities Act, 2011 amended 2019 provides for a three-tiered system of city and municipal boards, and town committee. Municipal boards are generally in charge of governance and management of municipalities. The specific functions of the municipal board of Emali-Sultan Hamud Municipality are as follows:

- a) Develop and adopt policies, plans, strategies and programmes, and may set targets for delivery of services;
- b) Formulate and implement an integrated development plan;
- c) Control land use, land sub-division, land development and zoning by public and private sectors for any purpose, including industry, commerce, markets, shopping and other employment centres, residential areas, recreational areas, parks, entertainment, passenger transport, agriculture, and freight and transit stations within the framework of the spatial and master plans for the municipality;

- d) As may be delegated by the county government, promote and undertake infrastructural development and services within the municipality;
- e) Prepare and submit its annual budget estimates to the County Treasury for consideration and submission to the County Assembly for approval as part of the annual County Appropriation Bill;
- f) As may be delegated by the county government, collect rates, taxes levies, duties, fees and surcharges on fees; and
- g) Establish, implement and monitor performance management systems.

From the municipal board functions highlighted above as adopted from UACA, 2011amended 2019, section 20, as indicated in number (II) it is clear that the board is obliged to formulate and implement a 5-year Integrated Development Plan hence the preparation of this plan.

1.5 Objectives of preparation of Integrated Development Plan

The objective of the IDeP was to provide an overall integrated framework for the Municipality's urban growth and basis for coordinated programming of projects and budget. The plan will also form the basis for:

- a) The preparation of environmental management plans.
- b) The preparation of valuation rolls for property taxation.
- c) Provision of physical and social infrastructure and transportation.
- d) Preparation of annual strategic plans for the municipality.
- e) Disaster preparedness and response.
- f) Overall delivery of service including provision of water, electricity, health, telecommunications and solid waste management.
- g) The preparation of a geographic information system for a city or municipality.
- h) Nurturing and promoting development of informal commercial activities in an orderly and sustainable manner.
- i) Providing a framework for regulated urban agriculture.
- j) Development Control.

1.6 Consultancy Scope of Work

The consultancy's main task was to prepare the Emali-Sultan Hamud municipality IDeP, which is a five-year plan covering the period (2023 - 2027), with the aim of providing the municipality a roadmap to achieve sustainable development as part of the country's SDGs localization agenda.

The specific tasks included:

- a) An assessment of the current social, cultural, economic, and environmental situation in the municipality's area of jurisdiction.
- b) Formulation of a vision for the development of the municipality.
- c) Preparation of development strategies along specified thematic areas: environment, physical and social infrastructure, transportation, housing, local economic development, disaster management, cultural heritage preservation, resilience, disaster management, and urban agricultural strategy.
- d) Preparation of an implementation strategy indicating the prioritization of projects and programmes to unlock development potential.
- e) Preparation of a capital investment plan containing priority projects, costs, and expected implementers.
- f) Preparation of a resilience and disaster management strategy.
- g) Development of an institutional governance structure framework for plan implementation.

1.7 Methodology

1.7.1 Overview

The planning process was systematic and included the following phases; inception, stakeholders' engagement, sector data collection, draft plan preparation, final plan preparation and plan approval as shown in **figure 1** below;

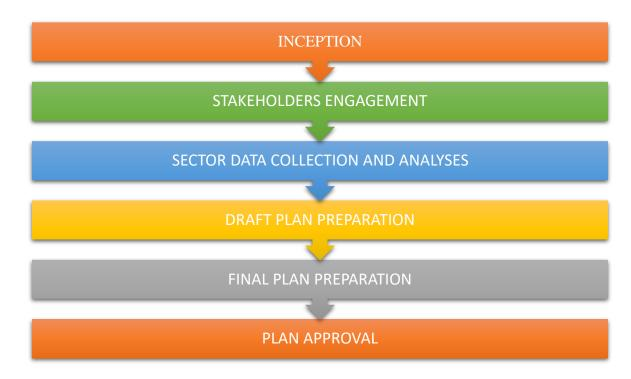


Figure 1: Summarized Methodology

1.7.2 Execution Methodology

Table I below gives a detailed description of the planning process phases.

Table 1: Execution Methodology

Phase	Key Activity	Output
Inception	 Commencement Meeting Kick off meeting was marked by official awarding and commencement of the planning process General modalities of engagement and assignment of roles were deliberated on. 	
	 Inception report The consultant prepared an inception report interpreting the terms of reference, project objectives, deliverables and outputs. It detailed out the tasks, execution methodology, policy, legal & regulatory framework and work plan guiding the planning process. 	Inception Report

Phase	Key Activity	Output
	Preliminary sectoral data for the area under planning was also reviewed.	
Stakeholder engagement	 Stakeholders Mapping Stakeholders' identification and analysis was undertaken by the consultant in collaboration with the client. Stakeholders were categorized into groups such as the business community, farmers, transport operators, and religious representatives among others. An assessment of the appropriate number of the stakeholders per sector was done. 	Stakeholders' Engagement plan
	Stakeholders' Awareness, Mobilization and Visioning Workshop • During the workshop the project's objectives and outputs were explained and the expected responsibilities of the stakeholders outlined.	Awareness and visioning workshop proceedings report
Sector data collection and analyses	 a. Sectoral Data Collection It involved the collection, compilation and analysis of sectoral data. Data collection methods employed included; reviewing of existing literature, field surveys, key informant interviews, observation, mapping and photography. Data was collected on the following sectors: physiographic and natural environment; population and demographic characteristics; urban economy, infrastructure and services, urban finance, land and human settlements; housing; institutional framework; urban planning and development; social issues and marginalized groups. b. Analyses Spatial and non-spatial data was analyzed using SPSS, Excel and Arc GIS. SWOT method of analysis was also undertaken for various sectors such as physiographic and natural environment; population and demographic characteristics; urban economy, infrastructure and services, urban finance, land and human settlements; 	Analyzed sector data

Phase	Key Activity	Output
	 housing; institutional framework; urban planning and development; social issues and marginalized groups. The analyzed data was compiled to generate the situational analysis chapter 	
Draft Plan	 Preparation of Draft Plan Proposals Based on the results of the sector assessments the following were development through a participatory process: Spatial framework showing the structuring elements that would guide development: natural features, transportation network and urbanization & development. Development strategies were developed such as: economic development strategies, environmental conservation strategies, housing improvement strategies, social infrastructure improvement strategies, urban planning and development strategies, agriculture improvement strategies, finance improvement strategies, institutional development and capacity building, social issues and marginalized strategies: Municipal governance and strategic direction containing the municipality's vision, priority projects and the institutional framework. Capital investment plan containing the priority projects, cost and the expected implementers with the defined duration. 	Draft Municipal Integrated Development Plan (IDeP).
	 The Draft IDeP was presented to the technical supervisory team and to the stakeholder's workshop for validation. 	Stakeholders workshop proceedings report

Phase	Key Activity	Output
Final plan	 The stakeholders' workshop comments and views obtained from circulation were incorporated into the plan. This marked the completion of the plan preparation process by the consultant. 	Final Plan
Plan Approval	• The plan is submitted to the municipal board and county assembly for approval and adoption by the H.E Governor.	Approved

1.8 Stakeholder Engagement and Public Participation

In the preparation of the plan, engaging stakeholders is a crucial element. This engagement is mandated by the Kenyan Constitution of 2010, the County Governments Act of 2012 (amended 2020), the Physical and Land Use Planning Act of 2019, and the Urban Areas & Cities Act of 2011 (amended 2019). Public engagement offers several advantages, including enhancing comprehension of stakeholders' roles, improving understanding of planning matters, enhancing public awareness of the project, fostering community ownership and support, and boosting the project's overall sustainability. To achieve robust public participation, the following activities were carried out:

1.8.1 Importance of Public Participation and Stakeholder Engagement

- i. Facilitating a better comprehension among stakeholders regarding their responsibilities within the project
- ii. Assisting in the recognition and ranking of projects based on their importance
- iii. Enabling the development of community backing for a project and fostering improved relationships with stakeholders
- iv. Strengthening of social connections and subsequent societal and economic advantages
- v. Heightened adherence through increased stakeholder investment in a solution
- vi. Reinforcing the project's sustainability throughout the implementation and operational stages by conducting stakeholder analyses.
- vii. Stakeholder participation strengthens democracy, increase accountability, improves process quality, manage social conflicts, and improves legitimacy.

1.8.2 Stakeholders Mapping and Engagement

Stakeholders encompass individuals or entities impacted by a project's execution, either directly or indirectly. The process of stakeholder analysis and community engagement entails identifying, analyzing, and involving these stakeholders. The goal is to comprehend their interests, needs, and concerns and to incorporate them into decision-making procedures. The stakeholders were categorized into primary and secondary depending on their roles. Primary stakeholders are the individuals or groups who were directly affected by the project. Some of the primary stakeholders included; municipality residents, business community, faith-based organizations, professional associations, financial institutions, transport sector and special groups among others.

Secondary stakeholders - are those who were affected indirectly by the project activities. These included: National Government, County Government and service providers among others.

1.8.2.1 Stakeholders Engagement

Stakeholder engagement is the active process of involving individuals, groups, organizations, or entities with a vested interest, influence, or stake in a specific project, decision, or initiative. This involvement aims to collect their perspectives, input, and feedback while fostering communication and collaboration. To ensure effective stakeholder engagement, diverse methods were employed, including holding meetings, workshops, administering questionnaires, conducting key informant interviews, and facilitating focus group discussions. These approaches were implemented to ensure that the concerns, needs, and interests of various stakeholders were duly considered in decision-making processes, project planning, and implementation. The table below summarizes the stakeholder engagement activities conducted during the project execution process:

Table 2: Stakeholder Engagement Matrix

Critical phase of the project execution	Date	Objective of the meeting	Stakeholders Involved	Means of communication	Methods of engagement	Results of the engagement
Presentation of inception report to the Municipality team	5 th September 2023	To present, work plan, methodology and consultant understanding of ToRs	Municipality technical team, County department of Lands, Urban Planning and Development, Department of Finance and Economic Planning and Department of Devolution and County Administration	Letters and Memos	workshop	Concurrence of the methodology and work plan and agreement of schedule for delivery of assignment
Presentation of inception report to the Municipal Board	8 th September 2023	To present, workplan, methodology and consultants understanding of ToRs	Emali-Sultan Hamud Municipal Board	Letters and Memos	Virtual via Google Meet	Concurrence of the methodology and work plan and agreement of schedule for delivery of assignment
Sensitization and awareness	11 th September, 2023	To sensitize the stakeholders on the importance of	Municipality residents, business community, faith-based organizations, professional	Messages, phone calls, letters, notices on bulletin boards, announcements in	Holding of workshop	The roles of the stakeholders were defined and they were sensitized about

Critical phase of the project execution	Date	Objective of the meeting	Stakeholders Involved	Means of communication	Methods of engagement	Results of the engagement
creation workshop		the project, method of execution and their roles towards successful project execution	associations, financial institutions, transport sector, special groups, youth and women groups, vulnerable groups, service providers, national government representatives and county government representatives	local churches and mosques, advertisements on local radio stations		the project. They pledged to support the project activities until its completion.
Sensitization and awareness creation to Municipality Diaspora	20 th September, 2023	To sensitize the stakeholders in the diaspora on the importance of the project, method of execution and their roles towards successful	Municipality residents in the diaspora	Messages, phone calls, letters, and social media platforms	Virtual meeting via Google meet	The roles of the stakeholders were defined and they were sensitized about the project. They pledged to support the project activities until its completion.

Critical phase of the project execution	Date	Objective of the meeting	Stakeholders Involved	Means of communication	Methods of engagement	Results of the engagement
		project execution				
Sector data collection	September, 2023		Municipality residents, business community, faith based organizations, professional associations, financial institutions, transport sector, special groups, youth and women groups, vulnerable groups, vulnerable groups, service providers, national government representatives and county government representatives	Notices on bulletin boards, announcements in local churches and mosques, advertisements on local radio stations	Focus group discussions, Administration of questionnaires and conducting of interviews to the key informant during field survey	Comprehensive data was collected that informed the plan.
Presentation of the draft plan to the stakeholders	28 th September 2023	To present to the stakeholders for comments and validation	Municipality residents, business community, faith based organizations, professional	Messages, phone calls, letters, notices on bulletin boards, announcements in	Holding of workshop and meetings	Validated the draft report

Critical phase of the project execution	Date	Objective of the meeting	Stakeholders Involved	Means of communication	Methods of engagement	Results of the engagement
			associations, financial institutions, transport sector, special groups, youth and women groups, vulnerable groups, service providers, national government representatives and county government representatives	local churches and mosques, advertisements on local radio stations		
Presentation of the draft report to the municipal board	6 th October, 2023	To present to the board members for comments	Emali-Sultan Hamud Municipal Board	Letters and Memos	Holding of the meeting	Provided their inputs
Presentation of the draft report	9 th October, 2023	To present to the Municipality residents in the diaspora for their inputs	Municipality residents in the diaspora	Messages, phone calls, letters, and social media platforms	Virtual meeting via Google meet	Provided their inputs

Critical phase of the project execution	Date	Objective of the meeting	Stakeholders Involved	Means of communication	Methods of engagement	Results of the engagement
Presentation of the final plan	11 th November, 2023	To present the final plan to the County Executive Committee Members for adoption	County Executive Committee Members and the Governor	Letters and Memos	Holding of meeting	Final plan adopted

1.8.2.2 Stakeholders' concerns

During the workshops, stakeholders envisioned the municipality with the following:

- i. A proper governance structure with well-defined roles to enhance efficient service delivery.
- ii. Effective solid and liquid waste management to enhance the municipality's aesthetics and prevent waterborne diseases.
- iii. Improved transportation networks and connectivity to boost economic vitality in the area.
- iv. Enhancement of the towns within the municipality to attract investors, contributing to its appeal.
- v. Well-planned urban centers that foster coordinated development.
- vi. Environmental conservation and protection for long-term sustainability.
- vii. Upgrading of impassable roads, particularly during rainy seasons, to stimulate the municipality's economy.
- viii. Provision of extension services to farmers to increase their agricultural output.
- ix. Establishment of sufficient parking facilities and bus termini to ensure a well-organized transportation network.
- x. Creation of agriculture-based value addition centers to enhance economic vibrancy.
- xi. Empowerment of youth through the establishment of innovation hubs.
- xii. Construction of modern markets in major urban centers within the municipality.
- xiii. Provision of fire stations and sub-stations in key urban areas.
- xiv. Establishment of ample recreation parks throughout the municipality.

After comprehensive visioning exercise that involved identification of key challenges and opportunities from different sectors, the stakeholders proposed the following vision statements;

- i. An economic investment hub
- ii. A well-planned municipality with adequate social facilities
- iii. An agricultural hub
- iv. A municipality with adequate and functional infrastructural services
- v. An accessible municipality
- vi. A clean, green and attractive municipality
- vii. An environmentally sustainable municipality

The stakeholders synchronized all their views and developed one desired vision as;

Vision: "A well planned, economically resilient and green municipality with a high quality of life"

The stakeholders' comments matrix per ward are annexed in this report as appendix 1

The figure below shows the stakeholders' participation in different wards within the municipality



Stakeholder's participation at Emali Town



Stakeholder's participation at Sultan-Hamud Town



Stakeholder's participation at Barazani- Mbitini Ward





Stakeholder's participation at Kasikeu



Stakeholder's participation at Matiliku

Figure 2: stakeholder's sensitization and awareness creation engagement forums

Source: Source: Field survey, 2023



Stakeholder's participation at Emali on 28th September 2023



Stakeholder's participation at Sultan-Hamud 29th September 2023

Figure 3: Presentation of the draft plan to the stakeholders for their inputs and validation Source: Field survey, 2023





Figure 4: Presentation of the draft plan to the municipal board for their inputs

Source: Field survey, 2023



Figure 5: Presentation of the final plan to the County Executive Committee Members for adoption

Source: Field survey, 2023

2 CHAPTER TWO LOCATIONAL CONTEXT

2.1 Location

The Emali-Sultan Hamud Municipality is located within Makueni County which is situated in the Southern-Eastern part of the country bordering Machakos County to the North, Kitui County to the East, Taita Taveta County to the South and Kajiado County to the West. It lies along the A109, that is, the Nairobi-Mombasa Highway partially covering Kilome, Kibwezi and Makueni Sub-Counties. The Nairobi-Mombasa Highway is a primary distributor connecting two major cities in Kenya, Nairobi, Kenya's capital and largest City and Mombasa, the country's largest port city and also plays a regional role of connecting the country to the East African Region. More than 50% of all goods traded in the East African Community are moved through this major road that traverses along the Emali-Sultan Hamud Municipality and this has been identified as one of the key influencing factors to the economic growth of Emali-Sultan Hamud townships currently in the municipality¹.

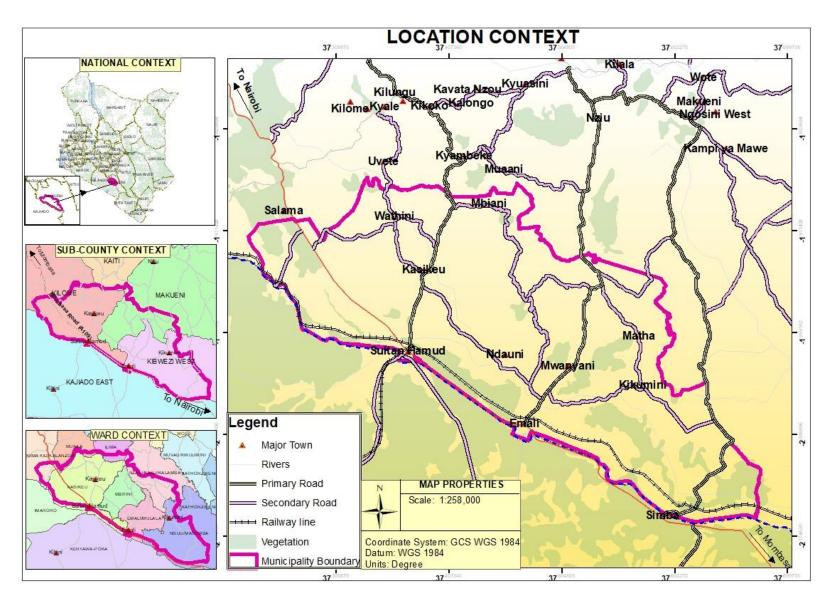
The municipality also connects to Tanzania through the Emali-Loitoktok Road. The standard Gauge Railway also play a key role in the growth and development of the Municipality and especially from the influence of the Emali SGR station. Therefore, the Emali-Sultan Hamud municipality is strategically located and if well planned it could contribute greatly to the economic growth of the region and the country at large. In terms of Urban development, the Makueni CSP identifies Emali among the major urban centres in Makueni County.

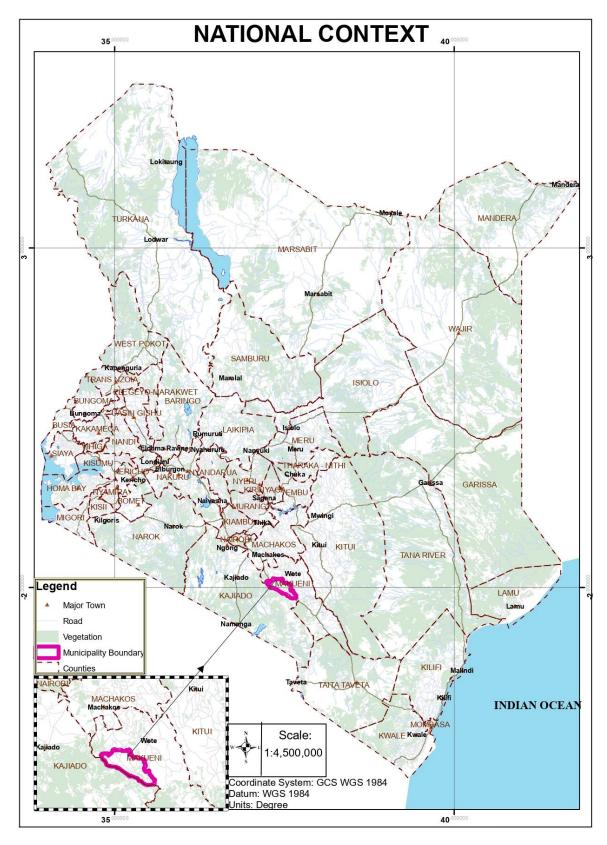
Regionally, the municipality connects to Machakos County via the Nairobi-Mombasa Highway (A8) and A3- Kithimani - Makutano - Wamunyu - Itangini - Ukia - Emali - IBD Loitokitok and to Kitui County via the Nairobi-Mombasa Highway through Emali to Kibwezi and Kibwezi -Kitui Road. In the Makueni County context, the municipality is designated as an Industrial Zone² and therefore this plan would seek to enhance this function. Map 2, Map 3, and Map 4 below indicate the National, Regional and the local location context of Emali-Sultan Hamud Municipality.

-

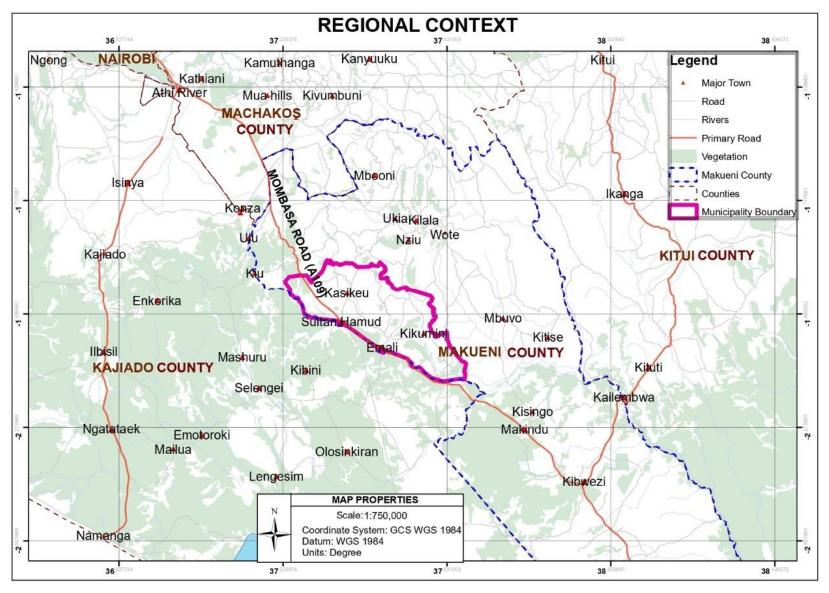
¹ Makueni County Spatial Plan, 2019-2029

² Makueni County Spatial Plan 2019-2029 on desired structure of economic functions

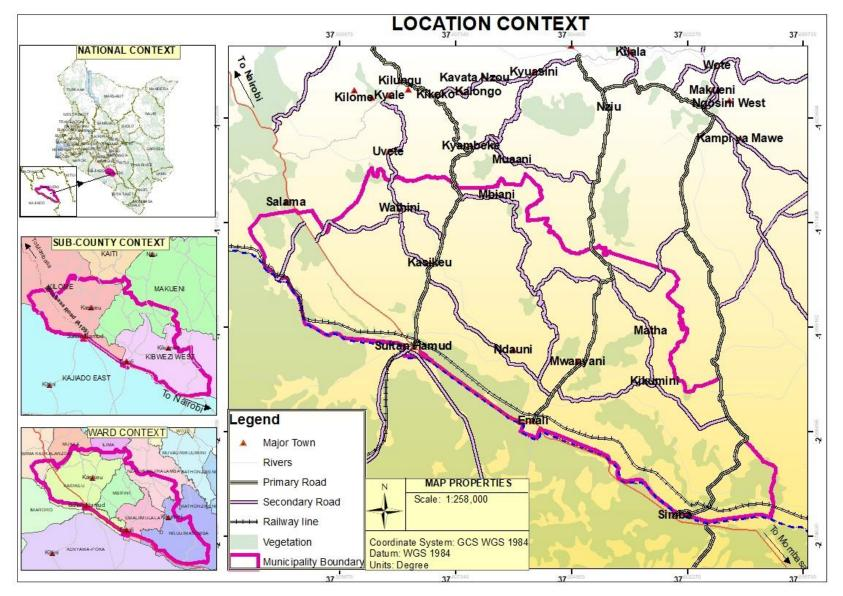




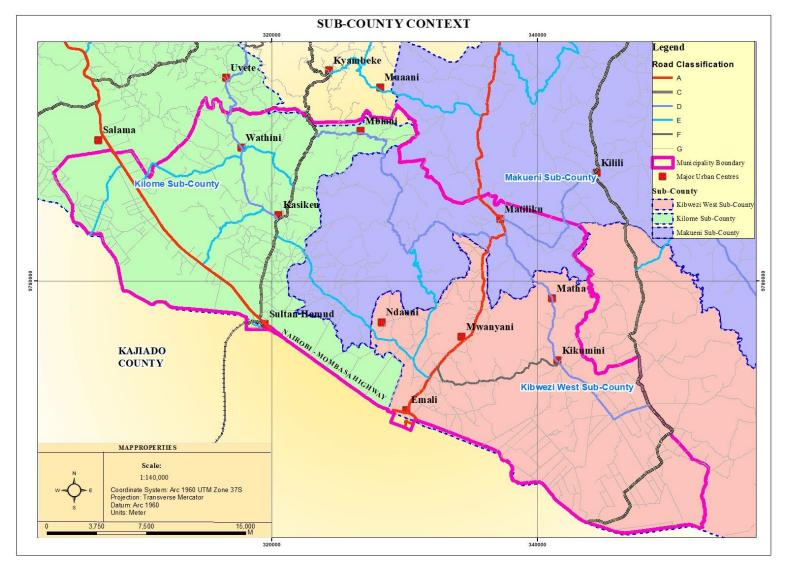
Map 2: Emali-Sultan Hamud Municipality Location: National Context



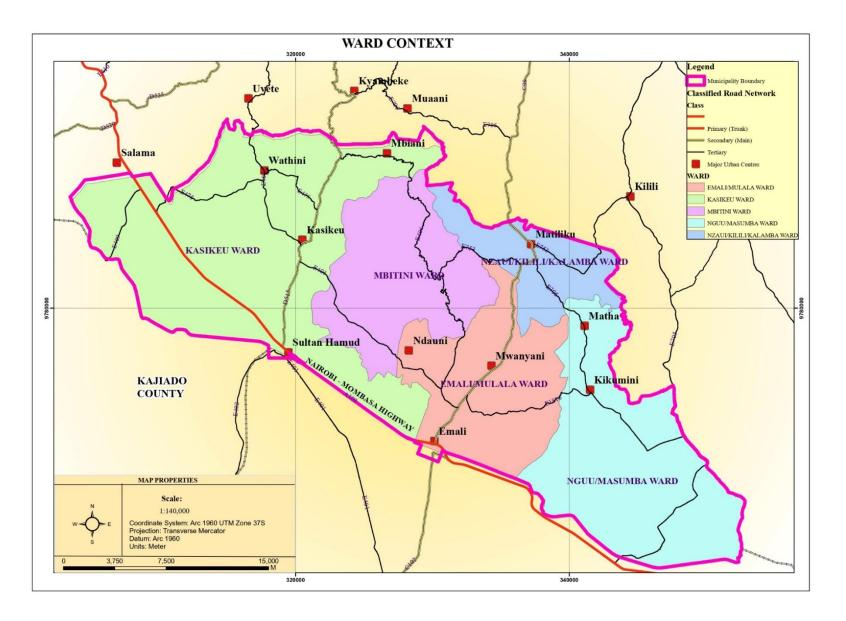
Map 3: Emali-Sultan Hamud Municipality Location: Regional Context



Map 4: Emali-Sultan Hamud Municipality Location: Local Context



Map 5: Sub-County Context



Map 6: Ward Sub-County Context

2.2 Administrative Units

2.2.1 Area Coverage by the Sub-Counties and Wards Administrative Units

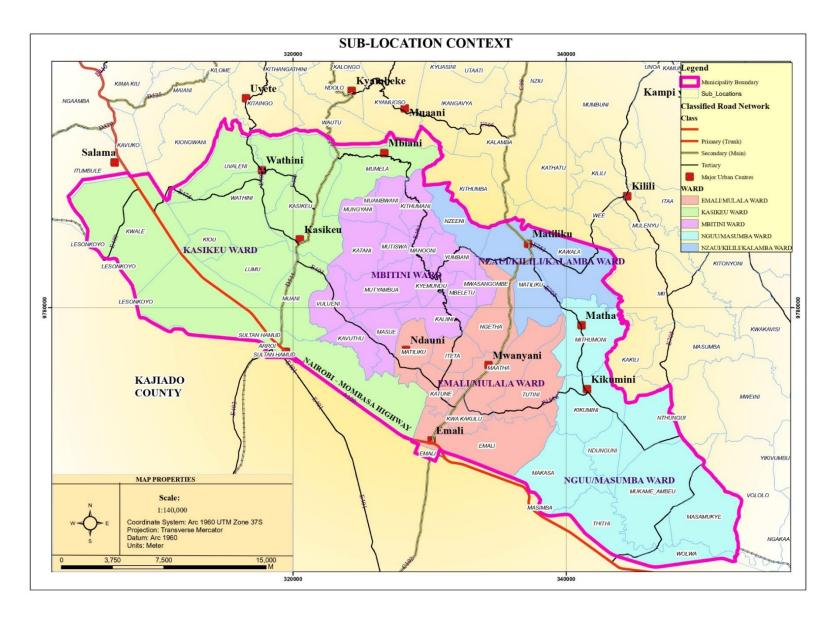
The municipality covers sections of three sub-counties: Kilome, Makueni, and Kibwezi West. Kilome Sub-County contributes the highest percentage of the municipality's coverage at 47%, followed by Kibwezi West at 33%, with Makueni being the least at 20%, as shown in Table 2 and the sub-county context map. As for the wards, the municipality covers the entire Kasikeu, Emali/Mulala, and Mbitini Wards, and partially Nguu/Masumba (88.52KM2) and Nzaui/Kilili/Kalamba wards as demonstrated in the ward context map 6 above.

Table 3: Administrative Units by Sub-Counties

Sub-county	Total area	Area coverage contributing to the Municipality (km2)	%age coverage of the municipality within Sub- County
Kilome sub-county	803.785	273.72	47
Makueni Sub- county	1543.492	115.04	20
Kibwezi West	1715.28	88.52	33
Total		577.00	

2.2.2 Area Coverage by the Sub-Locations Administrative Units

The municipality covers 43-sub locations categorized in each ward as follows: **Kasikeu Ward:** Kwale, Uvaleni, Wathini, Kiou, Sultan Hamud, Muani, Kasikeu, Mumela, Mumbwani and Mungyani sub-locations: **Mbitini Ward;** Kithumani, Mutiswa, Manooni, Yumbani, Mwasangombe, Kyemundu, Mbeletu, Kaliini, Masue, Kavuthu, Matiku, Vulueni and Katani sub-locations **Emali/Mulala Ward;** Mutyambua, Ngetha, Maatha, Tutini, Iteta, Katune, Kwa Kakulu and Emali sub-locations: **Nguu/Masumba Ward;** Kikumini, Ndunguni, Makasa, Thithi, Mithumoni, Mukameambeu, Masamukye, Wolwa and Nthungui Sub-Locations: **Nzaui Kilili Kalamba Ward;** Matiliku, Kawala and Nzeeni Sub-Locations. Map 7 below shows the municipality sub-locations context:



Map 7: Sub-Location Context

2.3 Urban Centres within the Municipality

There are 110 urban centers within the municipality. Out of 110 only 4 namely Emali, Sultan-Hamud, Kasikeu and Matiliku have existing physical development plans. The table below analyses the urban centres in context to their respective sub-county and ward:

Table 4: Urban Centres in Context to Sub-Counties and Wards

Sub-County	Ward	No. of Urban Centre
Kilome	Kasikeu	52
Sub Total (1)		52
Makueni	Mbitini	15
	Nzaui/Kilili/Kalamba	14
Sub-Total (2)		29
Kibwezi West	Emali/Mulala	19
	Nguu/Masumba	10
Sub-Total (3)		29
Total (Sub total (1) + Sub- Total (2) + Sub-Total (3))		110
` ` ` ` ` `		

3 CHAPTER THREE POLICY AND LEGAL FRAMEWORK

3.1.1 Overview

This section outlines the legal and policy frameworks that guided formulation and implementation of the plan. It also describes how the IDeP correlates with other plans at National and County level.

3.1.2 IDeP linkages with Policy Frameworks

Emali-Sultan Hamud Municipality IDeP was prepared as per the following existing policy frameworks.

3.1.2.1 Kenya Vision 2030, (2008)

Kenya Vision 2030 is an extensive development plan, striving to elevate Kenya into a middle-income, newly industrialized nation by 2030. Anchored by three key pillars - economic, social, and political development - it targets vital aspects of national growth. Economically, the plan aims for global competitiveness, diversifying the economy with a focus on sectors like manufacturing, agriculture, and services. The social pillar aims to improve citizens' quality of life through enhanced education, healthcare, housing, gender equality, and social inclusion. Politically, it promotes good governance, stability, and the rule of law. The plan heavily emphasizes infrastructure, innovation, and public sector reforms for an inclusive, prosperous society. It also stresses regional and international partnerships for trade and technological cooperation, positioning Kenya as a key player regionally and globally. Sustainability is central, ensuring responsible development across economic, social, and environmental dimensions for a prosperous Kenya.

Relevance

The Kenya Vision 2030 serves as a guiding framework for the Integrated Development Plan (IDeP) of Emali-Sultan Hamud Municipality (2023-2027). It aligns the municipality's development priorities with national goals, emphasizing economic diversification, improved social services, good governance, regional integration, and sustainability, providing a strategic foundation for the IDeP's objectives and actions.

Medium Term Plan IV

The Fourth Medium-Term Plan (MTP 2023-2027) of Kenya Vision 2030 succeeds the Third MTP 2018-2022, which incorporated the 'Big Four' Agenda. The 'Big Four Agenda' prioritizes food security and nutrition, universal healthcare, enhancing manufacturing, and providing affordable housing. The 'Big Four' Agenda is aimed at creating jobs and enabling citizens to meet their basic needs. The IdeP, in line with the plan's vision of promoting food security, universal healthcare, and affordable housing, has provided health, housing, and agriculture improvement strategies with the aim of achieving the medium-term vision.

Bottom-up Economic Transformation Agenda (BETA), 2022

The Bottom-up Economic Transformation Agenda (BETA) has been designed to address the current challenges facing the country's economy, stimulate economic recovery and bolster resilience. It places special emphasis on priorities that target reduction in the cost of living, creation of jobs, achievement of more equitable distribution of income, enhancement of social security and expansion of the tax base. The agenda is anchored on 5 pillars with the largest impact and linkages to the economy as well as on household welfare and 12 enablers that aim at the creation of a conducive business environment for socio-economic transformation. The 5 pillars are: Agricultural Transformation; Micro, Small and Medium Enterprise (MSME) Economy; Healthcare; Housing and Settlement; and Digital Superhighway and Creative Industry. Likewise, the key enablers are: Blue Economy; Education and Training; Environment and Climate Change; Foreign Policy and Regional Integration; Governance; Infrastructure; Manufacturing; Service Economy; Women Agenda; Social Protection; Sports, Culture and Arts; and Youth Empowerment and Development Agenda.

The municipal IDEP has localized the national economic priorities in addressing local challenges. It has provided sectoral development strategies that will guide in ensuring the effective and efficient implementation of the BETA's pillars and enablers at the grassroots level.

3.1.2.2 Sustainable Development Goals of 2015

The Sustainable Development Goals (SDGs) were formulated to build upon and replace the Millennium Development Goals (MDGs) whose time elapsed in 2015 since they were adopted in 2000. SDGs are universal and are to be applied in both developed and developing countries.

However, different countries have different ambitions and goals depending on different challenges different countries face coupled with the different priorities different countries have.

The goals provide a framework for ending poverty (SDG 1), eradicating hunger (SDG 2), attaining good health, well – being and quality education (SDG 3 and 4) respectively, curbing inequality of all forms, be it gender-based or within and among countries (SDG 5). Availing reliable and sustainable energy (SDG 7), building resilient and sustainable infrastructure (SDG 9) as well as ensuring sustainable management of water and sanitation (SDG 6) form the basis for the sustainable development goals. The goals also aim to achieve sustained economic growth (SDG 8), make sites and human settlements inclusive, safe, resilient and sustainable (SDG 11) and finally protect, restore and promote sustainable use of terrestrial ecosystems by managing forests, combating desertification, reversing land degradation and halting biodiversity loss (SDG 15).

Relevance.

The Sustainable Development Goals (SDGs) offer Emali-Sultan Hamud Municipality's Integrated Development Plan (IDeP) (2023-2027) a versatile and globally recognized framework. With universal applicability, the SDGs allow the IDeP to tailor development priorities to the municipality's unique needs while aligning with global aspirations across sectors such as poverty eradication, health, education, environmental sustainability, and economic growth. This ensures a comprehensive and inclusive approach to municipal planning, fostering progress that is both locally responsive and globally integrated.

3.1.2.3 The National Land Policy No. 3, 2009

Sessional paper No.3, 2009 on National Land Policy in Kenya is a comprehensive framework that addresses land-related issues. It aims to ensure equitable access to land and resources, promote sustainable land use and management, and establish a transparent and efficient land administration system. The policy emphasizes social equity, environmental sustainability, and economic development while acknowledging the cultural diversity of the nation. It provides guidelines for land governance, tenure security, and land use planning to support Kenya's development goals and aspirations.

The IDeP incorporates the policy provisions into its development strategies, guidelines, and regulations across sectors like the environment, housing, transportation, economy, and agriculture, ensuring equitable and sustainable land use in line with the objectives. Through the use of development control instruments and land use planning, the Emali - Sultan Hamud Municipality Integrated Development Plan aims to achieve equitable and sustainable land utilization while addressing challenges and promoting sustainable development in various sectors.

3.1.2.4 National Land Use Policy No.1, 2017

Sessional paper No.1, 2017 on National Land Policy, provides a comprehensive framework for land use. Its primary goal is to ensure sustainable and optimal land resource utilization at national, county, and community levels, focusing on economic productivity, social responsibility, environmental sustainability, and cultural conservation. Key principles include efficiency, equitable access to land information, non-discrimination, and public benefit sharing. The policy seeks to balance various concerns like food security, human settlements, environmental protection, and economic activities, while considering social, cultural, economic, political, and spatial dimensions of development.

Relevance.

The National Land Use Policy aligns with the Integrated Development Plan (IDeP) for Emali-Sultan Hamud Municipality (2023-2027) by providing a comprehensive framework for sustainable land utilization. It offers principles and guidelines to ensure equitable and efficient land use, addressing challenges related to agriculture, human settlements, environmental protection, and economic development within the municipality. By incorporating the policy's provisions, the IDeP can promote responsible land management and resource utilization, fostering sustainable growth while respecting social, cultural, and environmental considerations.

3.1.2.5 Poverty Reduction Strategy Paper (PRSP), 2005

The Poverty Reduction Strategy Paper (PRSP) serves as a roadmap, prioritizing actions to reduce poverty and improve economic performance. It also highlights the Economic Recovery Strategies, encompassing various measures to alleviate poverty and enhance economic development at municipal and regional levels. Addressing poverty and fostering sustained economic growth is a top priority in Kenya, involving key stakeholders such as the private sector, civil society

organizations, and development partners. The government seeks to actively engage and include all citizens, especially those in poverty, in designing and implementing poverty reduction strategies, recognizing the value of their firsthand experiences.

Relevance.

Through these collaborative efforts and targeted economic strategies, this IDeP aims to alleviate poverty, promote inclusive growth, and improve the overall well-being of the people of Emali-Sultan Hamud Municipality. By focusing on poverty reduction and sustainable economic development, the government seeks to uplift the lives of its citizens and create a more prosperous future for all.

3.1.2.6 Kenya Kwanza's Affordable Housing Program

It is an initiative aimed at providing affordable and accessible housing solutions to Kenyan citizens. It focuses on incentivizing the construction of affordable housing units and enhancing access to affordable mortgage financing, aiming to alleviate the housing challenges faced by many Kenyans. This program emphasizes public-private partnerships and policy reforms to stimulate the housing sector's growth.

Relevance

The Kenya Kwanza Affordable Housing Program is highly relevant to the Integrated Development Plan (IDeP) for Emali-Sultan Hamud Municipality (2023-2027). By aligning with this program, the IDeP can incorporate strategies and initiatives that promote affordable housing within the municipality, addressing the specific housing needs of its residents. This can include incentivizing affordable housing projects, improving access to mortgage financing, and integrating housing development with broader municipal planning to enhance living conditions and contribute to the overall well-being of the community.

3.1.2.7 National Urban Development Policy (NUDP), 2016

The development of the National Urban Development Policy represents a significant milestone in Kenya's urban management efforts. It addresses the lack of a cohesive urban policy framework and aligns with the government's commitment to constitutional objectives and Kenya Vision 2030. Stakeholder participation, facilitated through various committees, ensured a well-rounded policy.

This policy, to be implemented through the Kenya Urban Program (KenUP), provides a comprehensive framework for sustainable urban growth, promising economic development, improved governance, and a higher quality of life for citizens.

Relevance

The policy serves as a roadmap for decision-makers, stakeholders, and urban planners, providing clear guidelines and directions to steer the development of Emali-Sultan Hamud municipality toward secure, well-governed, competitive, and sustainable outcomes.

3.1.2.8 National Housing Policy No.3 of 2016

The National Housing Policy No. 3 of 2016 in Kenya is a comprehensive framework that addresses housing challenges in the country. It aims to ensure access to affordable and adequate housing for all citizens, emphasizing sustainability, affordability, and inclusivity in housing development. The policy promotes the participation of various stakeholders, including the private sector and civil society, in the housing sector. It outlines strategies to enhance housing finance, land use planning, and infrastructure development to meet the diverse housing needs of Kenyan citizens. Additionally, the policy underscores the importance of fostering sustainable human settlements and improving living conditions, aligning with Kenya's broader development goals.

Relevance.

The National Housing Policy No. 3 of 2016 is highly relevant to the IDeP for Emali-Sultan Hamud Municipality (2023-2027) as it provides a comprehensive framework for addressing housing challenges. By aligning with this policy, the IDeP can ensure that housing development in the municipality is sustainable, affordable, and inclusive, catering to the diverse housing needs of the local population.

It can also incorporate strategies for housing finance, land use planning, and infrastructure development to enhance living conditions and foster sustainable human settlements, ultimately contributing to the municipality overall development and well-being.

3.1.2.9 Integrated National Transport Policy, 2011

The Integrated National Transport Policy, established in 2011, serves as a strategic framework for Kenya's transport sector. It emphasizes the integration of various transport modes, safety, efficiency, and sustainability. The policy aims to create an integrated, safe, and efficient transport system that supports economic development, enhances accessibility, and reduces the environmental impact of transport.

Relevance

The Integrated National Transport Policy is highly relevant to the IDeP for Emali-Sultan Hamud Municipality (2023-2027) as it provides a critical foundation for addressing transport infrastructure and mobility within the municipality. By aligning with this policy, the IDeP can prioritize strategies and initiatives that enhance local transport networks, promote safe and efficient mobility, and ensure connectivity with broader regional and national transport systems. This alignment supports economic development, improved accessibility, and a higher quality of life for residents by addressing the municipality's specific transport needs and challenges.

3.1.3 Legal Framework

The Emali-Sultan Hamud Integrated Development Plan (IDeP) was prepared under the following existing legal frameworks:

3.1.3.1 **2.4.3.1** The Constitution of Kenya, 2010

The Constitution of Kenya, 2010 is the supreme law of Kenya. It has created a two-tier system of governance, the National Government and the County Government. Currently, Kenya has successfully devolved the functions of the previously centralized administration to the county governments. The fourth schedule of the 2010 Kenyan Constitution highlights the functions of the county government, among them planning and development. Article 184 of the Constitution of Kenya provides for the governance and management of Urban Areas and Cities, including in:

- a) Establishment of criteria for classifying Urban Areas and Cities.
- b) Establishment of principles of governance and management of Urban Areas and Cities.
- c) Provides for participation of residents in the governance of Urban Areas and Cities.

Article 176 (2) of the constitution of Kenya provides that "Every County government shall decentralize its functions and the provision of its services to the extent that it is efficient and practicable to do so"

Relevance.

The Sultan Hamud Municipal Integrated Development Plan takes into consideration the constitutional requirement for devolved units to engage in planning and budgeting for development programs within a specified period. In line with this requirement, the IDeP aims to prioritize various devolved functions, such as public amenities, fire and disaster management services, and urban infrastructure services.

3.1.3.2 County Government Act, 2012

County Government Act, 2012 stipulates that the County Governments are to prepare 5-year integrated County development plans, Urban Areas Plans, Spatial Plans and annual county budgets for their implementation. Under Section 102 of the Act, County planning is to provide a platform for a unified sector-wide planning, budgeting, financing programmes, implementation, and performance review. The Act stipulates that county planning shall serve as a basis for engagement between government agencies and the citizenry, other stakeholders and interest groups. It provides for the integration of economic, physical, social, environmental and spatial planning. These county plans (section 107(2)) "shall be the basis for all the budgeting and planning in a County".

Part VI (Decentralized Units) of County Government Act 2012 creates structures of decentralization units of Urban Areas and Cities.

Section 48 provides that functions and provisions of services of each County Government shall be decentralized to;

- a) Urban Areas and Cities.
- b) Sub Counties.
- c) Wards.
- d) Village Units.
- e) And such other Units as County Government may determine.

Section 49 provides that the structures and functions of urban areas and cities shall be as per provisions of Urban Areas and Cities Act.

It is highly relevant to the Emali-Sultan Hamud Municipality's Integrated Development Plan (IDeP) as it shapes county governance, encourages public participation, defines development priorities, and guides resource allocation and budgeting, making it a foundational framework for the IDeP's alignment with devolution principles and local needs.

3.1.3.3 Urban Areas and Cities Act, 2011 (Amended in 2019)

The Urban Areas and Cities Act is a law that implements article 184 of the Constitution of Kenya; which talks about urban areas and cities. The article states that the National legislation will be responsible for the governance and the management of urban areas and cities.

The municipality board as provided for in (part V) is obliged to formulate and implement an integrated development plan for the five years in office. Section 37 (1) of this act states that a city or urban area integrated development plan shall be aligned to the development plans and strategies of the county governments.

As per the third schedule of Urban Areas and Cities Act, Section 38, 40, the preparation of the integrated urban area or city development plan a city or urban area shall provide for:

Contents of IDeP

(Section 40)

An integrated urban area or city development plan shall reflect—

- a) A boards or committee's vision for the long-term development of the city or urban area with special emphasis on the boards or committee's most critical development needs.
- b) An assessment of the existing level of development in the city or urban area, including an identification of communities which do not have access to basic services.
- c) The determination of any affirmative action measures to be applied for inclusion of communities referred to under paragraph (b) to access funds from the equalization funds.
- d) The board's development priorities and objectives during its term in office, including its economic development objectives, community needs and its determination on the affirmative action in relation to the marginalized groups access to services.

- e) A board's development strategies which shall be aligned with any national or county sectorial plans and planning requirements binding the city or municipality.
- f) A board's operational strategies.
- g) Applicable disaster management plans.
- h) A regulated city and municipal agricultural plan.
- i) A financial plan, which shall include budget projection for at least the next three years; and
- j) The key performance indicators and performance targets.

Preparation of IDeP

In the preparation of the integrated urban area or city development plan, a city or urban area shall provide for—

- a) A determination of community needs and aligning them to the requirements of the Constitution:
- b) An assessment of the current social, cultural, economic and environmental situation in its area of jurisdiction;
- Protection and promotion of the interests and rights of minorities and marginalized groups and communities;
- d) A shared vision for its development and that of the county as a whole;
- e) An audit of available resources, skills and capacities;
- f) Prioritization of the identified needs in order of urgency and long-term importance;
- g) Integrated frameworks and goals to meet the identified needs;
- h) Strategies to achieve the goals within specific time frames;
- i) Specific implementation programmes and projects to achieve Intended goals;
- j) Performance management tools to measure impact and performance and make appropriate corrections;
- k) Linkage, integration and coordination of sector plans;
- 1) Development control; and
- m) Any other necessary matter.

Section 36 (1) states that every city and municipality established under this Act shall operate within the framework of integrated development planning, hence the need for municipality of Emali-Sultan Hamud Integrated Development Plan. The Plan shall bind, guide and inform all governance, management service delivery and development and ensure comprehensive inclusion of all functions as specified in section 36 and sub section (1) (2).

Role of Board of Municipality in Governance and Management of a Municipality

- Putting in place facilitative policies, laws, plans, programs and projects that ordinarily private sector would not provide;
- Putting in place structures, processes and resources for urban governance and management institutions;
- Decentralizing to delegate functional responsibility and resources to other lower levels of urban governance and management institutions;
- Development and promotion of appropriate policies and tools for management of urban areas;
- Creating effectiveness of urban governments through political stability, social cohesion and economic buoyancy; and,
- ❖ Development of skills and motivation in urban governance, management, administration and staff.

Relevance

It is of paramount relevance to the Integrated Development Plan (IDeP) for Emali-Sultan Hamud Municipality (2023-2027) as it outlines critical legal provisions and requirements for integrated urban development planning, budgeting, and governance within urban areas and cities. By adhering to the UACA 2019, the IDeP can ensure compliance with legislative standards, enhance urban development strategies, and promote effective governance, ultimately contributing to the municipality's progress and the well-being of its residents.

3.1.3.4 Physical and Land use Planning Act No. 13, 2019

This law that repealed the principal law governing Physical Planning in Kenya, the Physical Planning Act of CAP 286 of 1996, provides for physical planning and development control in Kenya, which is mainly a county function. Section 45, (1) states that a County Government shall prepare a local physical and land use development plan in respect of a city, municipality, town or unclassified urban area as the case may be. The Municipality Integrated Urban Development Plan is consistent with this section.

Relevance

It mandates County Governments, including Emali-Sultan Hamud Municipality, to prepare local physical and land use development plans for urban areas. The Municipality Integrated Urban Development Plan aligns perfectly with this legal requirement, ensuring that it adheres to the law and facilitates effective local physical planning and development control within the municipality.

3.1.3.5 Public Finance Management Act (PFMA) No. 18, 2012

The Public Finance Management (PFM) Act of 2012 is instrumental in ensuring efficient and effective management of public resources in Kenya. Section 125 of this Act outlines the budget process for government agencies, emphasizing the integration of long-term and medium-term development planning, along with identification of financial and economic priorities. Additionally, Article 126 mandates County Governments to prepare County Integrated Development Plans (CIDPs), which outline strategic medium-term priorities and adaptation strategies to the financial and economic landscape while detailing government programs. These provisions facilitate prudent resource management and strategic planning at both national and county levels.

Relevance.

In line with the requirements set forth by the PFM Act of 2012, the Municipality of Emali-Sultan Hamud has developed its own Integrated Development Plan (IDeP). This plan although prepared in line with UACA, is closely aligned with the provisions of the PFM Act and ensures that the municipality adheres to the principles of effective public financial management. By following the guidelines and requirements of the PFM Act, the municipality aims to achieve efficient utilization of public resources and effectively implement its strategic priorities for the betterment of the community.

3.1.3.6 Water Act, 2016

The Waste Act of 2016 in Kenya is a legislation that primarily focuses on regulating waste management and promoting environmental conservation. It provides a legal framework for the proper handling, disposal, and recycling of waste materials. The Act also establishes the National Environment Management Authority (NEMA) as the principal regulatory body responsible for overseeing waste management activities and enforcing environmental standards. Additionally, the Waste Act outlines measures for waste reduction, recycling, and the establishment of waste management facilities. It emphasizes the importance of public participation, environmental impact assessments, and compliance with waste management regulations to ensure sustainable waste management practices in Kenya.

Relevance.

The Waste Act of 2016 is highly relevant to the IDeP for Emali-Sultan Hamud Municipality (2023-2027) as it provides a critical legal framework for waste management and environmental conservation within the municipality. By aligning with this Act, the IDeP can incorporate strategies and initiatives to ensure proper waste disposal, recycling, and environmental protection. It can also promote public awareness and participation in waste management practices, contributing to a cleaner and healthier environment for the municipality's residents and fostering sustainable development.

3.1.3.7 Environmental Management and Coordination Act, EMCA (2015).

Part II of the Act states that every person in Kenya is entitled to a clean and healthy environment and has the duty to safeguard and enhance the environment. Part VIII, Section 72, prohibits discharging or applying poisonous, toxic, noxious or obstructing matter, radioactive or any other pollutants into aquatic environments.

Section 74 demands that all effluent generated from the sources are discharged only into the existing sewerage system upon issuance of the prescribed permit from the local authorities (preceded the County Governments) (Government of Kenya, 1999). The provisions of this Act were echoed in environmental protection strategies formulated.

It examines land use patterns' impact on natural resources, which is vital for the IDeP in Emali-Sultan Hamud Municipality. By considering this Act, the IDeP can incorporate environmentally responsible land use guidelines and patterns, ensuring that development initiatives are sustainable and do not harm the quality and quantity of natural resources.

3.1.3.8 The Land Act No 6 of 2012 (amended 2016)

The Act provides for equitable access to land, security of land rights, sustainable and productive management of land resource, transparent and cost-effective administration of land, conservation and protection of ecologically sensitive areas, elimination of gender discrimination in law, customs and practices related to land and property in land.

Relevance

The Land Act is highly relevant to the Integrated Development Plan (IDeP) for Emali-Sultan Hamud Municipality (2023-2027) as it addresses equitable land access, secure land rights, sustainable land management, and gender discrimination elimination. By aligning with this Act, the IDeP can incorporate strategies to ensure fair land allocation, transparent land administration, and the conservation of ecologically sensitive areas within the municipality. This supports inclusive development and responsible land use.

3.1.3.9 The Land Registration Act No.3 of 2012

The Act revises, consolidate and rationalize the registration of Title to land, give effect to the principles and objects of devolved Governments in land registration and related purposes, including compulsory land acquisition.

Relevance

The Land Registration Act is directly relevant to the IDeP as it addresses land title registration and compulsory land acquisition. It aligns with the IDeP's goals by providing a framework for secure land tenure, property rights, and land-related objectives set by devolved governments. This legal structure ensures proper land documentation and management in the municipality.

3.1.3.10 Agriculture, Fisheries and Food Authority Act No. 13 of 2013

It provides for promotion of best practices in and regulate, the production, processing, marketing, grading, storage, collection, transportation and warehousing of agricultural and aquatic products excluding livestock products as may be provided for under the Crops Act, and the Fisheries Act.

This Act is essential for promoting best practices in agricultural and aquatic product management. In the context of the IDeP, it can help shape strategies related to agricultural and aquatic product processing, marketing, and storage within Emali-Sultan Hamud Municipality. By adhering to this Act, the IDeP can encourage sustainable and efficient agricultural and fisheries practices, boosting local economic development.

3.1.3.11 Public Health Act (Cap 242)

The Act states that the duty of every health authority is to take all lawful, necessary and reasonably practicable measures for preventing the occurrence or dealing with any outbreak or prevalence of any infectious, communicable or preventable disease, to safeguard and promote the public health and to exercise the powers and perform the duties in respect of the public health conferred or imposed on it by this Act or by any other law.

Relevance

The Public Health Act is highly relevant to the IDeP as it emphasizes the duty of health authorities to prevent and manage infectious diseases and promote public health. In the context of the IDeP, it underscores the importance of healthcare services, sanitation, and disease prevention within the municipality. By considering this Act, the IDeP can prioritize initiatives that safeguard and enhance the public health of its residents.

3.1.3.12 The Survey Act (Cap 299)

It was established to make provisions in relation to surveys, land subdivisions, conversions, geographical names and the licensing of land surveyors, and for connected purposes.

Relevance

In the context of the IDeP, it can guide land surveying practices and geographical naming conventions within Emali-Sultan Hamud Municipality, ensuring accurate and efficient land management.

3.1.3.13 Intergovernmental Relations Act, No. 2 of 2012.

The Act provides a framework for consultation and co-operation between the national and County Governments; and among County Governments.

This Act provides a framework for consultation and cooperation between national and County Governments. For the IDeP, it is relevant in terms of collaboration between the municipality and higher levels of government. It can facilitate coordination on development projects, resource allocation, and policy implementation, ensuring that the IDeP aligns with broader governmental objectives and initiatives.

3.1.3.14 Anti-Corruption and Economic Crimes Act (Revised Edition 2012 [2003])

The Act aims to provide a legal framework for the prevention, investigation, and punishment of corruption, economic crime, and related offenses. This signifies that the Act is designed to address issues related to corruption and economic crimes within the jurisdiction covered by the legislation

Relevance

The enactment of such legislation is essential for a country's legal system to combat corruption and economic crimes, fostering transparency, accountability, and the rule of law. It provides the legal tools necessary for authorities to investigate, prosecute, and deter individuals or entities engaged in corrupt practices or economic crimes.

3.1.3.15 Animal Diseases Act Chapter 364 - Revised Edition 2012 [1989]

The act provide for matters relating to the diseases of animals. Section 4 outlines that if a person has an animal infected or suspected of being infected with a notifiable disease, they must isolate the animal and inform the authorities. Section 10 grants the Director or an authorized person the power to slaughter such infected animals. Section 11 specifies that the carcass of a slaughtered animal becomes government property and must be disposed of in a manner determined by a veterinary officer, with proceeds going to the Consolidated Fund.

Relevance

This act is relevant to the plan as it addresses the management of animal diseases, which can impact the health and economy of the municipality. Proper disease control measures can ensure the safety of livestock and public health, contributing to the overall development goals of the municipality.

3.1.4 Existing County Government Policy Documents, Strategies and Plans

The preparation of the Emali-Sultan Hamud IDeP was guided by the following existing county documents:

3.1.4.1 Makueni County Vision 2025

Makueni County's Vision 2025, "Wealth Creation and Socio-Economic Transformation," sets a clear platform for achieving prosperity and socio-economic growth in the county by 2025. Aligned with Kenya Vision 2030, Africa Union's Agenda 2063, and the UN Sustainable Development Goals, it draws from past experiences like the Makueni County Integrated Development Plan (CIDP 2013-17). This vision addresses enduring socio-economic challenges, such as water access, agricultural productivity, education, healthcare, infrastructure, unemployment, and environmental concerns. The Integrated Development Plan for Emali-Sultan Hamud Municipality incorporates strategies to contribute to the realization of this county-wide vision, ensuring comprehensive development and improved living standards in Makueni County.

3.1.4.2 Makueni County Integrated Development Plan (CIDP) 2018-2022

The Makueni County Integrated Development Plan (CIDP) for 2018-2022 serves as a crucial framework outlining the county government's development priorities and commitments to its residents. Compliant with the County Governments Act 2012, it encompasses strategic goals, objectives, an implementation plan, monitoring mechanisms, and reporting structures. Focusing on five thematic areas, this CIDP builds upon its predecessor (2013-2017) and aligns with Makueni Vision 2025, aiming to drive sustainable socio-economic growth and enhance the well-being of citizens. It has been instrumental in informing the formulation of the Emali-Sultan Hamud Municipality Integrated Development Plan (IDeP).

3.1.4.3 Makueni County Integrated Development Plan (CIDP) 2023-2027

The CIDP marks the third long-term plan in Kenya's devolved governance system. Under the theme 'A resilient economy for sustainable development,' it aims to build a robust community capable of enduring shocks and promoting economic growth. The CIDP aligns with national and international frameworks, including the SDGs, Africa's Agenda 2063, and climate agreements. Eight sectors will implement the plan, covering areas like water, agriculture, health, and urban development. This CIDP serves as the foundation for formulating the Emali-Sultan Hamud

Integrated Development Plan (IDeP), guiding resource allocation for the municipality's development.

3.1.4.4 Makueni County Spatial Plan 2019-2029

The Makueni County Spatial Plan (CSP) serves as a strategic guide for development in the county. It offers a comprehensive analysis of the county's spatial layout, identifying strengths and weaknesses. The plan outlines an intervention strategy to integrate various spatial elements into a unified framework, aiming for sustainable long-term development. It adheres to the County Governments Act, follows the Physical Planning Act, and aligns with constitutional principles, national land-use policies, and the Kenya Vision 2030. The CSP translates Makueni's Vision 2025 into spatial terms and informs the development strategies of the Emali-Sultan Hamud Integrated Development Plan (IDeP).

3.1.4.5 Kasikeu Urban Land Use Plan 2017-2021

The Kasikeu Urban Land Use Plan (2017-2021) covers an area of 4 hectares. The plan was prepared in accordance with the County Government Act (2012), UACA 2011, PLUPA, 2019 and other relevant laws that guided planning. The Urban Land Use Plan serves as an integrated Land Use framework to promote the economic and environmental development for all land within the area of jurisdiction of Kasikeu town. The urban development plan prioritized key principles. It emphasized sustainable development, ensuring that the growth and progress of the urban area were environmentally, socially, and economically sustainable.

It focused on promoting land use compatibility, ensuring that different land uses within the area were harmonized and compatible to prevent conflicts and maximize efficiency. The plan aimed for equitable distribution of resources, ensuring that all residents had fair access to essential resources and services.

It sought to enhance accessibility by providing for well-maintained tarmacked roads, improving transportation infrastructure for the convenience of the residents. The proposals of the plan informed the formulation of the municipality Integrated Development Plan.

3.1.4.6 Emali Urban Land Use Plan 2017-2021

Emali town has grown and expanded as a result of several factors. The development factors influencing the growth of Emali town include the development projects like Emali bus park, the Standard Gauge Railway (SGR) station and the Nairobi-Mombasa Highway by the County Government of Makueni and the National Government. Emali Urban Land Use Plan (2017–2022) covers an area of 378.8414Ha. The general objective of the plan was to prepare broad land use guidelines to enhance land management practices and the development of relevant infrastructure for a sustainable growth of the town. The plan greatly informed the formulation of this IDeP.

3.1.4.7 Matiliku Urban Land Use Plan 2020-2025

The Matiliku Town spatial development plan aims to guide sustainable growth and infrastructure development in the town. It was motivated by several factors, primarily economic considerations, given its strategic location along a key transport corridor connecting Makueni County's interior to the Mombasa-Nairobi highway at Emali. Matiliku also benefits from its proximity to fertile agricultural areas and the Kalamba Fruit Processing Plant, enhancing its economic potential. This plan, covering part of Emali-Sultan Hamud Municipality, has influenced the strategies of the larger development plan for the municipality, aligning with its proposals for sustainable growth and land management.

3.1.4.8 Physical Land Use Development Plan for Sultan Hamud Township (Revised) 2021-2026

One of the key pillars of the plan is that it has helped secure public land for various uses not limited to but including the police, Public Administration, Public Works, Markets, Parking spaces, County Offices, Recreation, Schools, Cemeteries, Spatial Properties and Designated industrial plots which had been encroached up and, in some cases grabbed. This LPLUDP will realize the settlement patterns of the term for posterity as it has designated every use to its planned zone with special reference to previous planning effort as reflected in the 1964, 1967, 1982 and the 2016 development plan for the town. Besides, the plan amended key structured elements of the town that include Kasikeu Road, Kasikeu river, and the Trunk Kenya Pipeline to ensure harmony. The IDeP proposes structures of settlement patterns in Emali-Sultan Hamud Municipality that are in tandem with Sultan Hamud Plan.

3.1.4.9 County Urban Institutional Development Strategy (CUIDS) 2018

The County Urban Institutional Development Strategy (CUIDS) is a policy document that outlines strategies for urbanization, urban management, and development in the county. It addresses urbanization trends, challenges, and legal frameworks. Section 2 of the CUIDS focuses on urban institutional development, emphasizing fund allocation, staff recruitment, accountability, collaboration, investment planning, and legal reforms. The strategies in the Integrated Development Plan (IDeP) align with the CUIDS, ensuring that the IDeP's objectives and actions are in harmony with the county's urban development policy framework.

3.1.4.10 Makueni County Spatial Planning and Development Policy

The constitutional requirement and national laws emphasize the importance of aligning spatial planning and land use with key societal interests and needs. In response, Makueni County has developed a comprehensive policy framework to address spatial planning challenges and improve coordination of development activities. This framework aims to address various issues arising from rapid urbanization, inadequate land use planning, historical injustices, and environmental concerns. By integrating this framework into the Integrated Development Plan (IDeP), Emali-Sultan Hamud Municipality ensures a tailored approach to its specific spatial planning and development requirements, promoting more effective land management and sustainable development within the municipality.

3.1.4.11 Makueni County Climate Change Fund Regulations, 2015

The Climate Management Policy's establishment of the Climate Management Board and the County Climate Change Planning Committee is highly relevant to the Integrated Development Plan (IDeP) for Emali-Sultan Hamud Municipality. By ensuring effective management of the County Climate Change Fund and the prioritization and approval of climate change adaptation projects, the policy aligns with the IDeP's goals of promoting sustainable development, environmental protection, and resilience to climate change within the municipality. It provides a framework for integrating climate change considerations into the municipality's development strategies and actions, fostering environmental sustainability and community resilience.

3.1.4.12 Makueni County Environment and Climate Change Policy, 2022

This policy integrates the management and coordination of environmental and climate change initiatives across all sectors in Makueni County. It advocates for investments in natural capital, spanning agriculture, fisheries, forestry, water, energy, resource efficiency, manufacturing, waste management, building and urban design, and the transportation sector. Addressing the broad needs of this focus area, the policy promotes a holistic, sector-wide approach to tackle identified challenges. It is hypothesized that the full implementation of this policy will foster inclusive economic growth and sustainable development within Makueni County.

The preparation of the IDeP is in harmony with the principles, goals, and strategies outlined in the Makueni County Environment and Climate Change Policy, 2022, ensuring a unified and integrated approach to managing environmental and climate change and promoting sustainable development in the municipality.

3.1.4.13 Makueni Water Act, 2020

The Makueni County Water Act outlines regulations and procedures pertaining to water administration, sanitation and sewerage services, water service providers, pollution control, water resource management, storm water management, and related matters. It also includes provisions for public-private partnerships in the provision of water services within the county. This act served as a guiding document in the development of strategies for water provision in this IDeP.

3.1.4.14 Makueni County Sand Conservation and Utilization Act, 2015

The Sand Utilization Act serves to establish a legal framework for sand removal and extraction in Makueni County. It creates the Makueni County Sand Conservation and Utilization Authority, defines its functions, and sets up a County Sand Conservation Fund. Sub-County Sand Management Committees are also mandated to oversee proper site rehabilitation and ensure compliance with environmental assessments. The Act promotes sustainable sand use while protecting watersheds and maintaining water retention. Its provisions align with the environmental protection strategies outlined in the Integrated Development Plan (IDeP) for the municipality.

3.1.4.15 Makueni County Universal Healthcare Policy, 2022

The Makueni County government has prioritized healthcare in its development agenda, aiming to achieve universal health coverage. The policy objectives include improving service delivery efficiency, expanding prepaid healthcare services, strengthening healthcare supply, enhancing financing mechanisms, ensuring accountability, and bolstering quality assurance. It also focuses on legal and regulatory frameworks, primary healthcare, and strategic information utilization. In 2016, a pilot program for universal health coverage was initiated for those aged 65 and above, leading to the development of a comprehensive scheme covering the entire population of Makueni. This scheme provides secondary healthcare services at public hospitals within the county without requiring out-of-pocket payments, thus promoting accessible healthcare for all residents. All this informs the IDeP.

3.1.4.16 Makueni County Climate Change Act, 2022

The act establishes a framework and mechanisms for mobilizing and facilitating the county government, communities, and other stakeholders to effectively respond to climate change through appropriate adaptation and mitigation measures and actions, as well as for connected purposes. The climate change mitigation measures proposed by IDeP align with the framework outlined in the Act.

3.1.4.17 Makueni County Public Participation in Governance Act, 2014.

The Makueni County Assembly Act is designed to comply with constitutional requirements for public participation in county governance. It establishes procedures and platforms for citizen engagement in the governance of the county, including Sub-county and Urban Area Citizen Participation Forums and Ward or Village Citizens' Participation Forums. These forums provide opportunities for citizens to discuss various matters related to county policies, plans, administration, and service delivery. The Act promotes citizen participation in decision-making processes and aligns with the goals of the Emali-Sultan Hamud Municipality Integrated Development Plan (IDeP) by fostering inclusive and participatory governance within the municipality.

3.1.4.18 Makueni County Alcoholic Drinks Control Act, 2014

The Act mandates individuals or businesses intending to produce, manufacture, distribute, or operate establishments for the sale of alcoholic drinks within the County to apply for licenses from the Sub-County Committee and pay prescribed fees. Its primary objective is to establish a licensing framework for alcoholic drinks, in line with the constitutional provisions of the Fourth Schedule, granting counties authority over the control of alcohol-related activities. This Act is relevant to the Integrated Development Plan (IDeP) for Emali-Sultan Hamud Municipality by contributing to the regulation and control of alcohol-related businesses and activities within the municipality, promoting responsible alcohol use, and generating revenue through licensing fees for local development initiatives.

4 CHAPTER FOUR SITUATIONAL ANALYSIS

4.1 Overview

This chapter assesses the social, economic, environmental, infrastructure, governance, and stakeholder aspects of the municipality for a complete understanding of the current situation. The results of the analyses form the basis for the formulation of sector development strategies and the identification of priority projects aimed at improving the residents' livelihoods.

4.2 Natural and Physical Environment

This sub - chapter discusses the natural and the physical characteristics of the municipality, which include; climate, hydrology, drainage, topography, vegetation, geology, agro-ecological characteristics and natural resources.

4.2.1 Climate³

The table below summarizes the climatic conditions experienced in the municipality in regards to rainfall, temperature and wind patterns.

Table 5: Climatic Analyses

Rainfall	The Municipality lies greatly in the semi-arid area. The highlands and middle zones receive an average rainfall of 1300 mm while the lower sides of Nguu/Masumba which is very dry receives little rainfall ranging from 300 mm to 400 mm. The Municipality experiences two rainy seasons, the long rains occurring in March/April while the short rains occur in November/December. The month that experiences the most relative humidity is December (75 %) while September has the lowest amount of relative humidity at (54.30 %). April is the wettest month with (17 wet days), whilst the driest is July (1) see Table 6 below.
Temperature	Temperatures within the Municipality range between 18 degrees Celsius during the cold seasons to 30 degrees Celsius during the hottest months.

³ Makueni County Spatial Plan, 2019 -2029

_

	The hottest months are February and October while the coolest months are June and July.
Wind Patterns	Wind speeds in the planning area average at 9.6kmph. Wind energy greatly remains unexploited in the area despite the fact that it's adequate for generation of energy through small wind electric turbines.

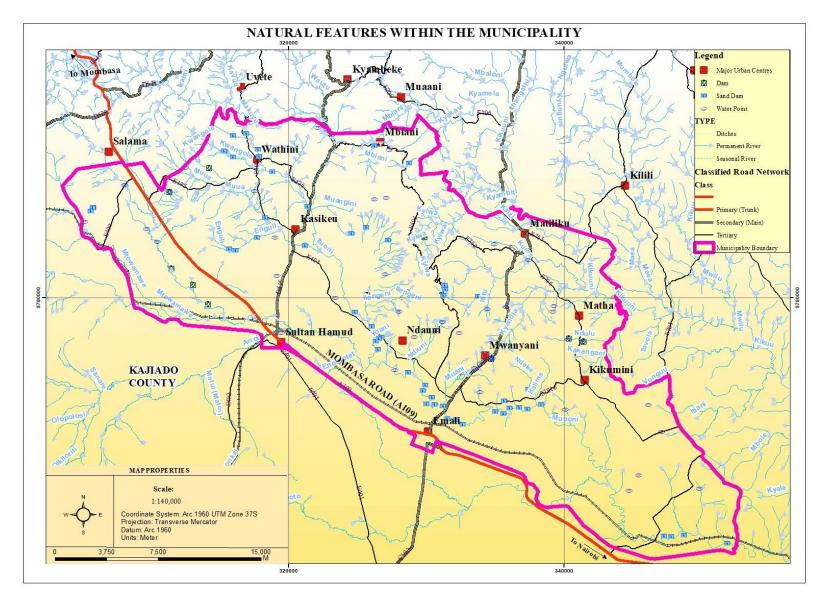
Table 6: Weather by Month and Averages Emali-Sultan Hamud

	Jan	Feb	Mar	Apr	May	Jun	Jul	Aug	Sep	Oct	Nov	Dec
Avg. Temp °C	22.3	23.2	23.1	22.2	21.6	20.8	20.3	20.6	21.6	22.3	21.4	21.4
(°F)	°C	°C	°C	°C	°C	°C	°C	°C	°C	°C	°C	°C
	(72.1)	(73.7)	(73.7)	(72)	(70.8)	(69.5)	(68.5)	(69)	(70.9)	(72.2)	(70.6)	(70.5)
	°F	°F	°F	°F	°F	°F	$^{\circ}\mathrm{F}$	°F	°F	°F	$^{\circ}\mathrm{F}$	°F
Min. Temp °C	17.3	17.8	18.5	18.5	17.3	15.8	15 °C	15.5	16.1	17.2	17.9	17.7
(°F)	°C	°C	°C	°C	°C	°C	(59)	°C	°C	°C	°C	°C
	(63.1)	(64)	(65.3)	(65.3)	(63.2)	(60.5)	$^{\circ}\mathrm{F}$	(59.8)	(61)	(63)	(64.1)	(63.8)
	°F	°F	°F	°F	°F	$^{\circ}\mathrm{F}$		°F	°F	°F	°F	°F
Max. Temp °C	27.5	28.8	28.6	27.1	26.5	26.1	25.8	26.3	28.1	28.5	26.2	26 °C
(°F)	°C	°C	°C	°C	°C	°C	°C	°C	°C	°C	°C	(78.8)
	(81.5)	(83.8)	(83.4)	(80.8)	(79.7)	(79)	(78.5)	(79.4)	(82.6)	(83.2)	(79.2)	°F
	°F	°F	°F	°F	°F	°F	°F	°F	°F	°F	°F	
Prec / Rainfall	62	45	96	124	65	13	8	11	10	48	148	110
mm (in)	(2)	(1)	(3)	(4)	(2)	(0)	(0)	(0)	(0)	(1)	(5)	(4)
Humidity (%)	65%	59%	65%	72%	68%	61%	58%	57%	54%	58%	74%	75%
Rainy days (d)	9	7	13	17	10	2	1	2	2	7	17	16
avg. Sun hours (hours)	8.4	8.7	8.0	7.3	7.4	6.7	6.2	6.3	7.7	8.1	6.4	7.0

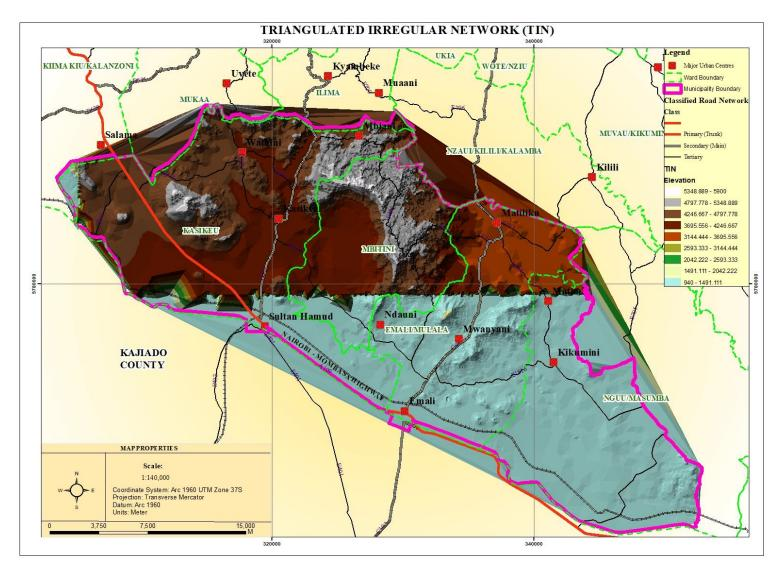
Source: climate-data.org , Data: 1991 - 2021

4.2.2 Hydrology and Drainage

The project area is defined by the presence of both permanent and seasonal rivers, which serve as the primary water sources in the municipality. Some of the prominent permanent rivers within the municipality include Ituoni, Muangini, Muooni, Kwa Mbita, and Kwangole, as indicated on the natural features map below. Additionally, the region is marked by the presence of sand dams, water points, and dams, all of which contribute to the local water supply. This is particularly significant given that the project area is situated in a semi-arid climate zone within the lower eastern part of Kenya.



Map 8: Natural Features within the Municipality



Map 9: Triangulated Irregular Network

4.2.3 Topography

The area under planning slopes from North West to South East (areas near wathini urban area) as shown in the maps below. The highest point in the project area is situated in the northern part, while the lowest point is in the southern part (Masumba area). The area is characterised by low-lying valleys, and is suitable for agriculture and urban development as shown in the elevation model (Triangulated Irregular Network (TIN)) above:

4.2.4 Agro-ecological Zones

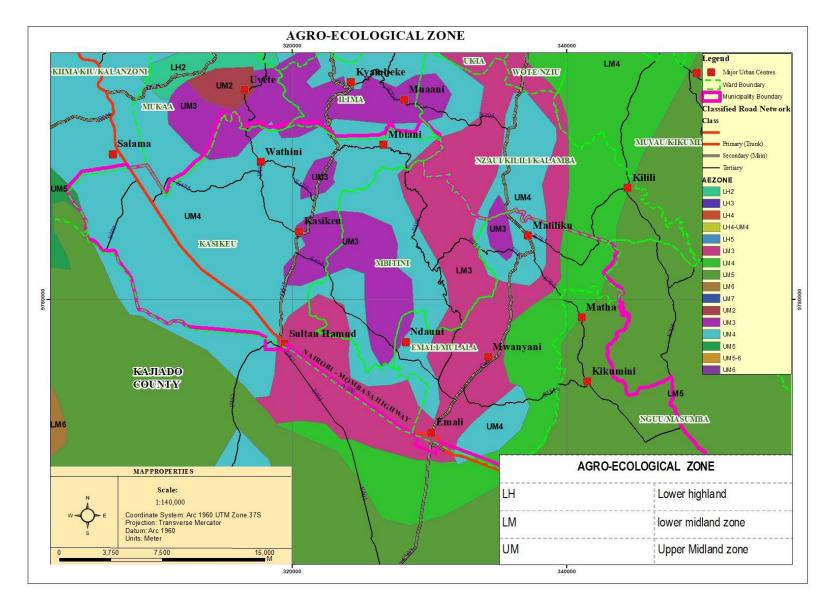
The area lies within four Agro-ecological zones namely; Upper Midland Zone 4, Upper Midland Zone 3, Lower Midland Zone 3 and Lower Midland (LM) Zone 5. The specific zone description is demonstrated in *Table 7* below:

Table 7: Agro-Ecological Zone Description

AEZ	Characteristics	Suitable crops	Ward
UM4	The Upper Midland zone (UM4) which has subhumid climate - annual mean temperature 18° - 21°	sunflower, maize and pigeon pea zone;	Kasikeu, Emali/Mulala, mbitini
UM3	Semi-Humid, Upper midland: Annual mean temperature, 18 - 21 degrees, Monthly minimum 11 – 14 degrees. Three to five dry months, it corresponds to seasonal semi-deciduous moist forest or a high grass - broad leaved trees savanna	Marginal coffee zone, maize, hybrid maize, Sorghum and finger millet	Kasikeu, mbitini, Emali/Mulala,
LM3	Semi-Humid, lower midland: Annual mean temperature, 21 - 24 degrees, Monthly minimum > 14 degrees Three to five dry months, it corresponds to seasonal semi-deciduous moist forest or a high grass - broad leaved trees savanna	,	Kasikeu, Mbitini, Emali/Mulala,
LM 5	Have arid climates – annual mean temperature $21^{\rm o}$ - $24^{\rm o}$	Main livestock-millet zones	Nguu/Masumba

Source: Farm Management Handbook, 2007

The map overleaf shows the Agro-ecological zones within the project area.



Map 10: Agro-ecological zone

4.2.5 Vegetation

The vegetation cover found within the municipality includes both natural and planted vegetation. Planted vegetation primarily comprises farm crops, such as maize. The natural vegetation consists of indigenous trees, such as eucalyptus, as well as riparian vegetation found along the rivers. Notably, the vegetation cover in urban core areas has significantly diminished due to ongoing construction of buildings and rapid urbanization, with minimal consideration for landscaping and greening practices.

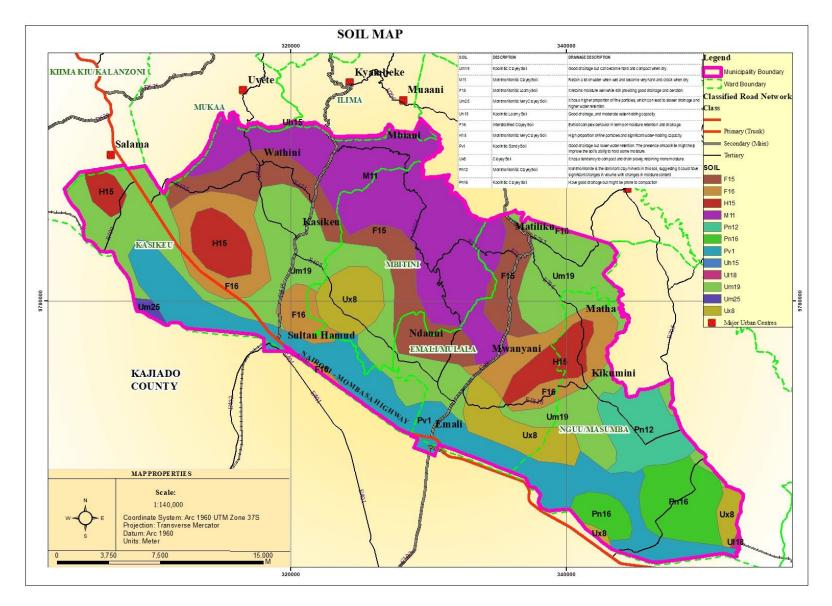
4.2.6 Soil Characteristics

The soil composition within the municipality is diverse, consisting of varying textures and mineral attributes. The area encompasses clay, loam, and sandy soils, alongside three main clay minerals: kaolinite, montmorillonite, and interstratified. Clay soil is fine-textured with strong water retention but can get sticky when wet and hard when dry. Loam soil combines sand, silt, and clay, offering good drainage and water capacity for diverse vegetation. Sandy soil, with larger particles, boasts excellent drainage but less water retention. The clay minerals - kaolinitic, rich in fine particles; montmorillonitic, causing expansion and contraction; and interstratified, with mixed mineral presence - contribute to complex soil behaviors. This intricate combination of soil types and minerals leads to diverse characteristics within the municipality, affecting water retention, drainage, fertility, and suitable vegetation. Sustainable land use, agriculture, construction, and environmental planning hinge on proper soil management and understanding these attributes. The table and map below show the soil characteristics within different parts of the municipality:

Table 8: Soil Characteristics

Soil	Description	Drainage Description
Son	Description	Dramage Description
Um19	Kaolinitic Clayey Soil	Good drainage but can become hard and compact when dry.
	Slope -gently undulating	
	Land form – plain	
M11	Montmorillonitic Clayey Soil:	Retain a lot of water when wet and become very hard and
	Slope -steep	crack when dry.
	Land form – high gradient hill	
F15	Montmorillonitic Loamy Soil	It retains moisture well while still providing good drainage
	Slope -rolling	and aeration.
	Land form – medium gradient	
	hill	

Um25	Montmorillonitic Very Clayey	It has a higher proportion of fine particles, which can lead to
	Soil:	slower drainage and higher water retention.
	Slope -rolling	
	Land form – ridges	
Uh15	Kaolinitic Loamy Soil	Good drainage, and moderate water-holding capacity.
	Slope -moderately steep	
	Land form – medium gradient	
F16	Interstratified Clayey Soil	Exhibit complex behavior in terms of moisture retention and
	Slope -moderately steep	drainage.
	Land form - medium gradient	
	hill	
H15	Montmorillonitic Very Clayey	High proportion of fine particles and significant water-
	Soil –	holding capacity.
	Slope -moderately steep	
	Land form - medium gradient	
	hill	
Pv1	Kaolinitic Sandy Soil	Good drainage but lower water retention. The presence of
	Slope -flat	kaolinite might help improve the soil's ability to hold some
	Land form – plain	moisture.
Ux8	Clayey Soil	It has a tendency to compact and drain slowly, retaining
	Slope -gently undulating	more moisture.
	Land form – plain	
Pn12	Montmorillonitic Clayey Soil	Montmorillonite is the dominant clay mineral in this soil,
	Slope -flat	suggesting it could have significant changes in volume with
	Land form – plain	changes in moisture content
Pn16	Kaolinitic Clayey Soil	Have good drainage but might be prone to compaction
	Slope -flat	
	Land form – plain	



Map 11: Soil Map

4.3 Population

Emali-Sultan Hamud Municipality partially covers three sub-counties where Kilome accounts for 47%, Kibwezi West (33%) and Makueni (20%). With respect to wards, the Emali-Sultan Hamud Municipality covers the entire Kasikeu, Mbitini and Emali/Mulala Wards and sections of Nguu/Masumba and Nzaui-Kilili-Kalamba ward; and is defined to include the sub-locations therein⁴. The municipality covers approximately 729 Square Kilometers with a total population of 113,001 persons⁵. The table below indicates a breakdown of the population by sub-locations in the various highlighted wards.

4.3.1 Population Breakdown by Ward and sub-location

Kasikeu ward has the largest population contribution share in the municipality with 35,621 persons followed by Emali-Mulala with 28,528 persons, while Nzaui-Kilili-Kalamba Ward has the least with 8,135 persons.

Table 9: Population Breakdown by Ward and Sub-location

S. No	Administrative units	Base	Projected	Projected
		population	population	population
	Sub-locations	2019	2021	2023
Kasikeu Wa	ard			
1.	Kwale	2962	3040	3,097
2.	Uvaleni	3673	3770	3,841
3.	Wathini	6161	6323	6,443
4.	Kiou	2129	2185	2,226
5.	Sultan Hamud	6195	6358	6,478
6.	Muani	3931	4035	4,111
7.	Kasikeu	4379	4494	4,579
8.	Mumela	3393	3482	3,548
9.	Mumbwani	784	805	820
10.	Mungyani	2014	2067	2,106

⁴ Emali-Sultan Hamud Municipal Charter

65

⁵ 2019 KNBS Population and Housing Census

Sub-Total		35621	36559	37,253
Mbitini V	Vard		l l	
11.	Kithumani	1326	1361	1,386
12.	Mutiswa	2744	2816	2,869
13.	Manooni	1231	1263	1,287
14.	Yumbani	1648	1691	1,723
15.	Mwasangombe	851	873	889
16.	Kyemundu	1154	1184	1,206
17.	Mbeletu	1292	1326	1,351
18.	Kaliini	2275	2335	2,379
19.	Masue	3474	3566	3,633
20.	Kavuthu	1750	1796	1,830
21.	Matiku	2781	2854	2,908
22.	Vulueni	2486	2551	2,599
23.	Katani	1946	1997	2,034
Sub-Total		24958	25613	26,099
Emali/M	ulala Ward			
24.	Mutyambua	1908	1958	1,995
25.	Ngetha	3159	3242	3,303
26.	Maatha	3068	3149	3,208
27.	Tutini	2520	2586	2,635
28.	Iteta	2399	2462	2,508
29.	Katune	3001	3080	3,138
30.	Kwa Kakulu	683	701	714
31.	Emali	11790	12101	12,330
Sub-total		28528	29279	29,835
Nguu/Ma	sumba Ward			
32.	Kikumini	1843	1892	1,927
33.	Ndunguni	1191	1222	1,245
34.	Makasa	923	947	964

35.	Thithi	1980	2032	2,070
36.	Mithumoni	2272	2332	2,376
37.	Mukameambeu	2,690	2,744	2,796
38.	Masamukye	1,518	1,548	1,577
39.	Wolwa	909	927	944
40.	Nthungui	2,433	2,482	2,529
Sub-total	Sub-total		16,126	16,432
Nzaui Kilili	Kalamba Ward			
41.	Matiliku	3644	3695	3,765
42.	Kawala	2686	2727	2,778
43.	Nzeeni	1805	1838	1,872
Sub-total		8135	8260	8,416
Municipality	y Population	113,001	115,837	118,037

Source: KNBS 2019 data

4.3.2 Population by Urban Centre

The municipality has two major towns namely Emali and Sultan Hamud. The urban population of these towns as per the Kenya National Bureau of Statistics, 2019 is shown below:

Table 10: Population of the Major Urban Centres within the Municipality

Urban Area	Census (2019)					
	Male	Female	Total			
Emali	9,435	8,890	18,325			
Sultan-Hamud	4,183	4,535	8,718			

Source: KNBS, 2019

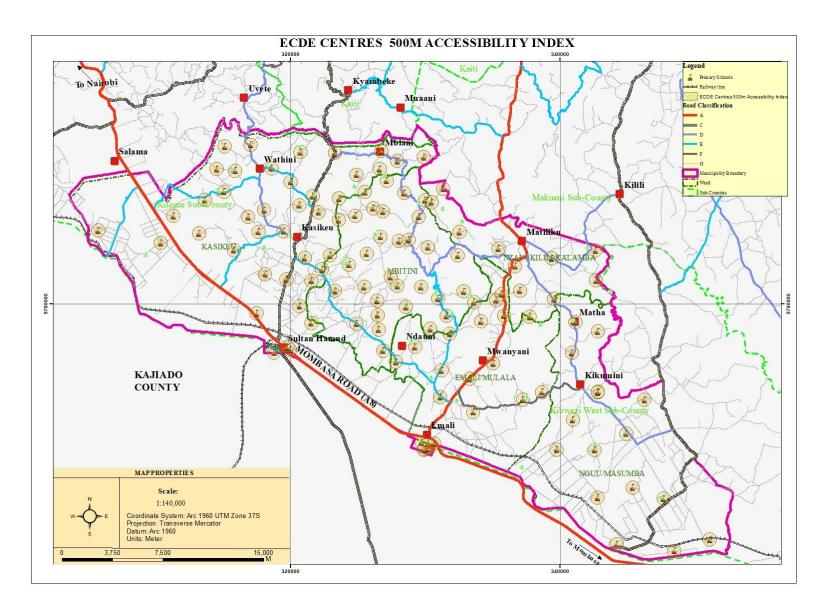
4.3.3 Population Projection

Based on the county's population growth rate of 1.4%, the municipality's population is projected to reach approximately **128,648** persons by the year 2030. This projection underscores the need to plan for adequate infrastructure and services, which will be crucial in fostering the municipality's growth, especially given the anticipated increase in human capital. The table below shows the municipality's population.

Table 11: Municipality's Population Projection

Ward		Projected	Projected
		Population (2027)	Population (2030)
	Total Population 2019		
Kasikeu Ward	35621	38,186	40,553
Mbitini Ward	24958	26,755	28,414
Emali/Mulala Ward	28528	30,582	32,478
Nzaui Kilili Kalamba	8135	8,721	9,261
Ward			
Nguu/Masumba Ward	15,759	16,894	17,941
Total	113,001	121,137	128,648

Source: KNBS, 2019



Map 12: Early Childhood Development and Education Centre (ECDE) Accessibility Index

4.4 Municipality Social Services and Amenities

4.4.1 Education

In terms of educational facilities, the municipality is served by 48 secondary schools, 106 public primary schools and Early Childhood and Development Education Centres. The municipality is also served by six (6) public Vocational Training Centres under the County government rebranded as County Technical Training Institutes (CTTIs). These Centres include; Kitumbini in Kasikeu Ward, Springhill Kwa Kakulu and Ng'etha in Emali/Mulala Ward, Masokani and Kithumani in Mbitini Ward and Masumba in Nguu/Masumba Ward. These institutions are key in the municipality as they play a key role in skills development of the population in the area. There is also a Kenya Medical Training Institute in the municipality. The area is not served by a constituent university campus but there is land banked (4000 acres) as stipulated in the County Spatial Plan for the same use and this is an advantage to the Municipality as it will play a future role of impacting knowledge and skills development.

4.4.1.1 Early Childhood Development and Education Centre (ECDE)

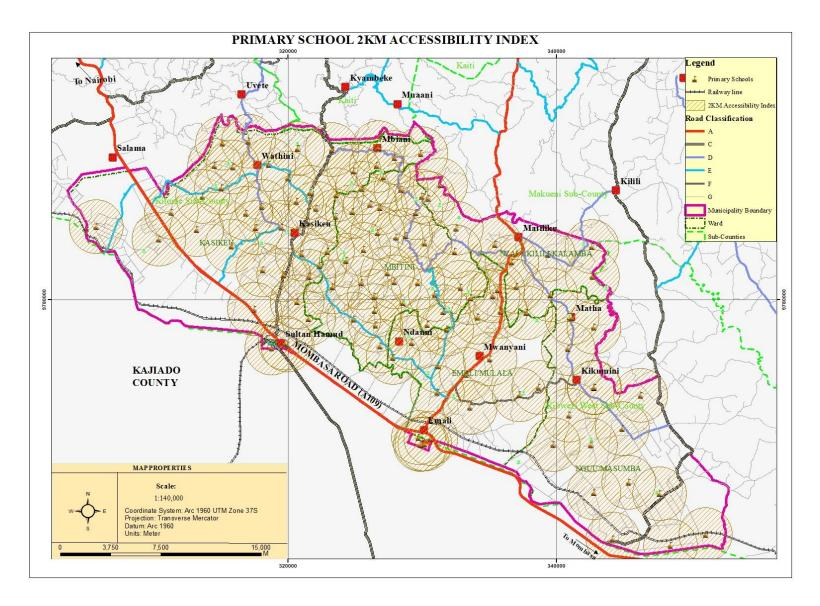
The municipality has 106 public ECDE centers, primarily situated within the public primary schools. Utilizing an accessibility index of 500m, most of the households within the municipality are located further than the recommended walking distance of 500m, as stipulated by the Physical Handbook of 2007. The map below displays sections of the municipality that fall both within and outside of the recommended distance

4.4.1.2 Public Primary schools

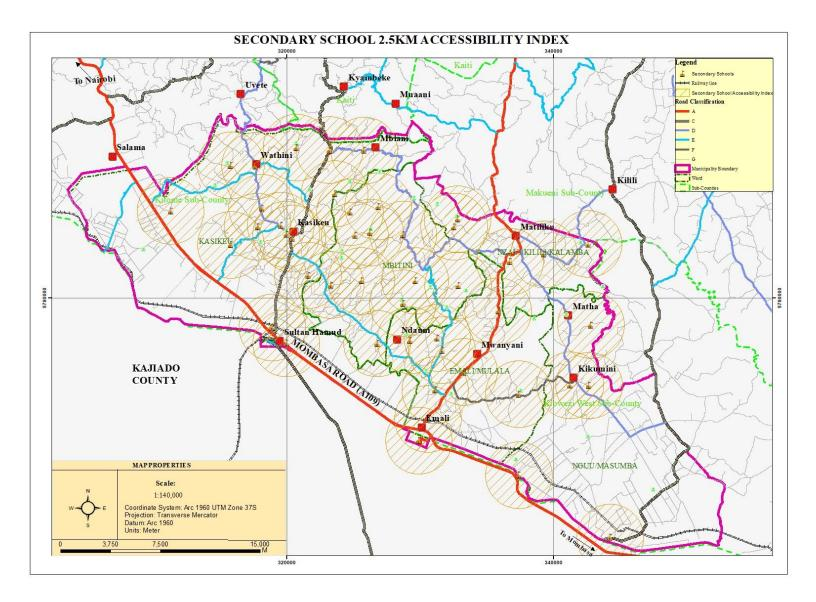
The municipality has a total of 106 public primary schools which are distributed within the municipality. Using an accessibility index of 2 km as per the Physical Planning Handbook, 2007, most of the homesteads are within the stipulated distance as shown in the map 13 below:

4.4.1.3 Public Secondary School

With the municipality's residents being served by 48 secondary schools, the majority of the residents are within the recommended accessibility index of 2.5km, as specified in the Physical Planning Handbook of 2007, as shown on the map 14 below. The Nguu//Masumba ward is where most of the residents are situated outside of the recommended distance.



Map 13: Primary School Accessibility Index



Map 14: Public Secondary School Accessibility Index

4.4.2 Health Facilities

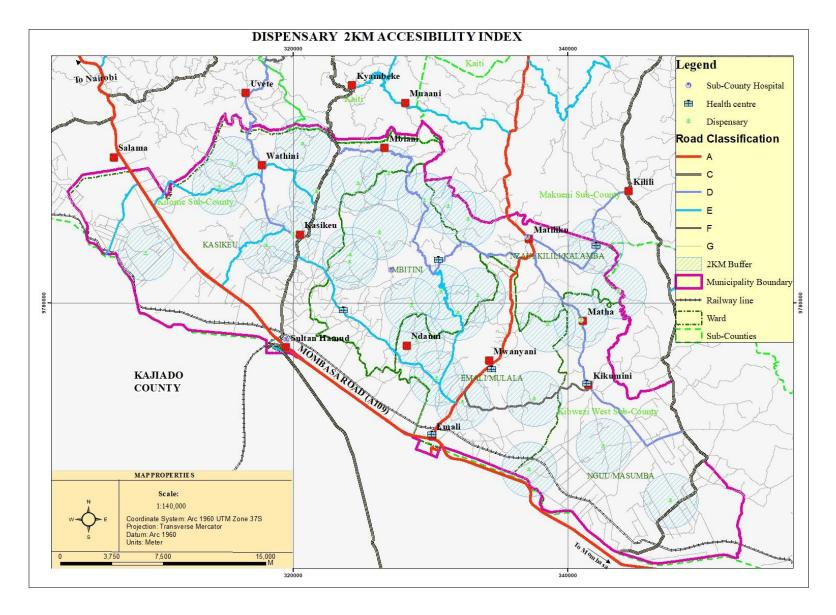
The municipality has an approximate of 69 Public health facilities. Some of the major health facilities (level 4) include: Mutyambua hospital, Matiliku Sub County Hospital, Sultan Hamud SC hospital and Kilome Nursing Home. Most of the other facilities are dispensary (level 2) as demostrated in the table below:

Table 12: Number of Health facilities within the municipality

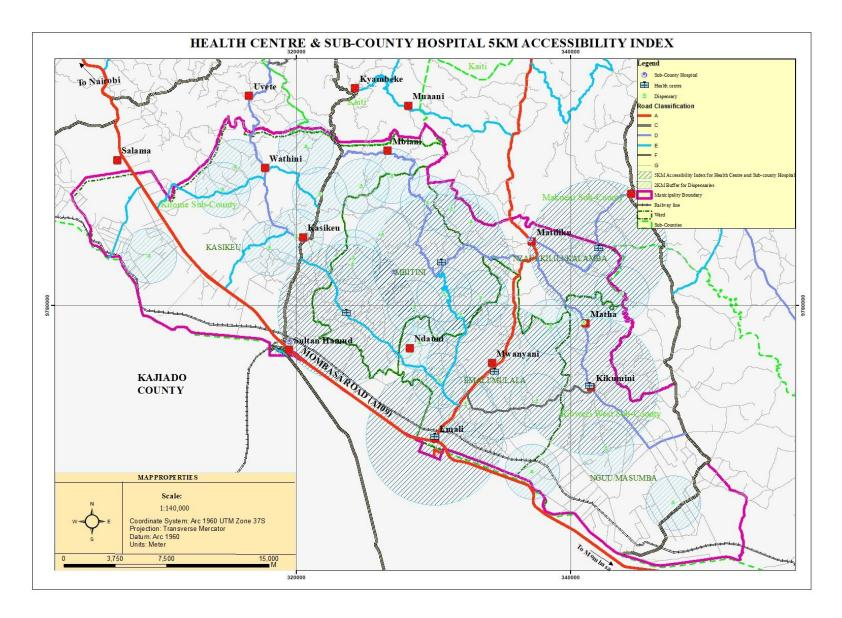
Ward	Number of Health facilities	Level	Ownership
Kasikeu	8	2	GOK
	1	4	GOK
	2	3	GOK
	1	3	FBO
	2	2	FBO
	2	2	Private
Mbitini	7	2	GOK
	2	3	GOK
Nzaui/Kilili/Kalamba	12	1	GOK
	1	4	GOK
	2	2	FBO
Nguu/Masumba	9	2	GOK
	3	3	GOK
Emali/Mulala	2	3	GOK
	5	2	GOK
	1	2	FBO

Emali-Sultan Hamud Municipal Integrated Development Plan (2023-2027)

Ward	Number of Health facilities	Level	Ownership
	2	2	NGO
	1	4	Private
	4	2	Private
	2	3	Private
Total Number	69		



Map 15: Dispensary Accessibility Index



Map 16: Health Centre & Sub-County Accessibility Index

4.4.2.1 Accessibility index for health facilities

The settlement is characterized by health facilities, including a dispensary and a level 4 hospital. With an accessibility range of 2km for the dispensary, most of the homesteads are not situated within the acceptable range of 2km as shown in map 16 below. Using an accessibility index of 5km for the health centers (level 3) and hospitals, majority of the residents are also not within the recommended distance, particularly in the upper part of Kasikeu ward and the lower part of Nguu/Masumba ward, as demonstrated in the map 16 above.

4.4.3 Religious Institutions

There is a diverse presence of religious institutions in the form of churches and mosques. People of both Christian and Muslim faiths are part of the local community and use these places of worship for their religious practices and activities. This diversity of religious institutions and practices is a significant aspect that defines the cultural and social fabric of the municipality. It speaks to the coexistence of different religious communities and the freedom of religious expression within that area.

4.4.4 Security

there are various police posts and stations within the municipality that ensure security is maintained in the municipality.

4.5 Economic Analysis

Agriculture remains as the main economic activity in Makueni County contributing 78% to the total County GDP despite the fact that only17% (888km²) of the County is currently under cultivation⁶. The average farm size in the County is 1.2 Hectares for small farmers and 12 Hectares for large scale farmers. The middle zone of the County where the Emali-Sultan Hamud Municipality lies is characterized by production of green grams, pigeon peas, hay production, cow peas, mangoes, citrus fruits, paw paws, melons, cotton and sisal. An estimated 26.2% of the employed labor force is primarily engaged in small scale agriculture and pastoral activities in the County. The main challenges that this sector faces are inadequate value-addition agro-processing industries which would be attributed to inadequate investment into the sector by the County

_

⁶ The Makueni County Spatial Plan 2019-2029

Government and low absorption of the allocated budget, $(72\%)^7$. Other challenges facing agricultural production and productivity include low adoption of appropriate technologies, high cost on inputs and services, underdeveloped irrigation infrastructure and on-farm water harvesting and inappropriate land use practices.

Climate change remains a major threat to this sector. Therefore, the plan would be seeking to offer solutions to the people of Emali-Sultan Hamud Municipality to foster the achievement of the vision of this plan on matters economic resilience for sustainable development. Apart from agricultural practices, there are several commercial enterprises in the municipality among them retail and wholesale, petrol service stations, bars, butcheries and bakeries. Others include hotels and eating houses and an assortment of other business enterprises. Retail shops, bars and hotels form the bulky of business ventures. Recently, the municipality has attracted major supermarkets chains in the country such as mulleys and other self-selection outlets, which have opened their branches around the central business area of Emali Town. Other commercial activities include sand mining which takes place along Muoni River in controlled amounts purposely for construction of own private dwelling houses and Quarrying.

4.5.1 Urban economy

Most of the commercial activities are mainly concentrated at Emali & Sultan Hamud Towns and other Urban Centres within the municipality. Emali Town being the core business and administrative centre has bulk of the commercial activities within municipality. The commercial activities are grouped into two broad categories;

a. Formal commercial activities

The formal commercial activities include; banking services, transport business, SACCOs, wholesale businesses, general shops, open-air markets, hotels and restaurants among others. There are several banking institutions in the municipality namely; Kenya Commercial Bank, Rafiki microfinance, Kenya Women microfinace and Post Bank services offered by Postal Corporation of Kenya. Others include mobile money transfers necessitated by Mpesa and Airtel money among others. Table banking is also being practiced by self-help groups among others.

⁷ Makueni County Integrated Development Plan 2023-2027

Market Analysis

Agricultural produce, household items and other products such as clothes are the major products being sold by the traders in the municipality. Emali Town which is the main town in the municipality has an open-air market while the Sultan-Hamud has a newly constructed closed market which is not being utilized. Most of the town's traders' resort to informal street vending along the Nairobi-Mombasa road, which poses safety risks due to heavy traffic and other associated hazards. The other major urban centre which has an existing closed market is Matiliku. The Matiliku closed market is characterized by poor infrastructure as demonstrated in the plates below: There is need to upgrade the markets within the major urban centres such as Emali, Sultan –Hamud, Matiliku and Kasikeu in order to tap the economic potential of the areas and also increase the municipality revenue generation. The plates below show the status of some of the markets within the municipality and their status:



Figure 6: Some of the open-air markets within the municipality

Source: Field survey, 2023

b. Informal business activities

In Emali and Sultan-Hamud, informal activities such as street vending, small shops, and food stalls are vital for the local economy as they provide jobs and meet community needs. The Nairobi-Mombasa Highway, connecting Nairobi and Mombasa, plays a crucial role in supporting trade and economic activity, with thriving businesses along its route.

Entrepreneurs have established 'vibandas' along the highway, boosting the local economy but facing risks such as traffic accidents due to their roadside location. These vibandas have also sparked land use related conflicts as their commercial use clashes with formal/licensed trading areas, leading to disputes among traders. There is a need to construct an accessible market for the traders in order to maintain order and increase municipal revenue.





Figure 7: Informal business activities within Sultan-Hamud Town



Figure 8: Informal business activities within Emali Town

4.5.2 Municipal Revenue Base

Municipal revenue base describes the fundamental sources of income that a municipality relies on to meet its financial needs. These sources can include taxes (property taxes, sales taxes, etc.), fees for services (building permits, licenses, etc.), grants from higher levels of government, fines and penalties, revenue from municipal enterprises (like water and sanitation services), and other forms of income. A strong and diversified revenue base is essential for a municipality to provide public services, maintain infrastructure, and support community development. The revenue estimates for the Municipality for the financial year 2020/2021, projected by the County treasury, amounted to 58,319,680.00 Kenyan shillings. Referring to Table 5 below, which presents the actual collected revenue, it becomes evident that the municipality did not meet its projected potential. This discrepancy could be attributed to the absence of a robust revenue collection and administration system, compounded by the municipality's lack of charter, absence of a physical and land use plan, and instances of revenue leakages.

Therefore, the implementation of an integrated plan that harmonizes revenue generation sectors and proposes strategies to address revenue leakages in the Municipality holds the potential to rectify this situation. By doing so, it is likely that revenue generation will increase, thereby facilitating economic development.

Table 13: Sources and Revenue Collected in the financial year 2020/2021

Stream	Amount (KES)
Physical Planning Unit	1,105,674.00
Business Permit Unit	20,183,795.00
Cess Unit	128,268.00
Land Rates Unit	651,587.00
Market Unit	5,808,875.00
Slaughter House Unit	1,842,860.00
Trade, Tourism & Cooperatives unit	1,762,300.00

Stream	Amount (KES)
Vehicle Parking Unit	7,467,680.00
Water and Natural resources Unit	600,000.00
Liquor Licensing Unit	1,997,100.00
Total	41,548,139.00

Source: County Treasury, 2021

Table 14: Sources and Revenue Collected in the financial year 2021/2022

Stream	Amount (KES)
Parking	3,660,601
Plot Rates/Rent	772,139.5
Single Business Permits	16,737,740
Plans Inspection	2,121,922.5
Public health services	1,771,250
Advertising (Billboards &Masts)	576,050
Communication Masts	25,000
Market entrance fee	2,928,994.5
Stock (Movement and stock)	90,410
stock market	436,312.5
Stall Rent	362,500
Agricultural Cess	1,312,695
Fines and penalties	35,926
Liquor license	4,901,500

Stream	Amount (KES)
Renewal Fee(Kiosks)	372,250
Motor Veh/Cycle Reg	291,000
Fire certificate	41,650
Environment-mining fee,consent,NEMA	5500
Livestock-Vet services	1,655,802.5
Total	37,856,468.5

Table 15: Sources and Revenue Collected in the financial year 2022/2023

Stream	Amount (KES)
Advertisement & Wall Branding Fees	4,490,896
Agricultural Cess Fees	831,706.5
Building Materials cess Fees	108,500
Community Information Centres Fees	500
Conservancy Fees	515,400
Development Approvals Fees(all lands	1,611,814
development fees	
Fines and Penalties Fees	170,074
Fire certificate Fees	238,650
Liquor License Fees	4,185,450
Market Entrance Fees	3,100,568
Motor Veh/Cycle Reg Fees	593,074.5
Parking Fees	4,040,248
Plot Rates/Rent Fees & other dues	1,503,359
Public health Services Fees	1,705,700
Renewal Fees(Kiosks)	444,750
Single Business Permits / Application Fees	17,052,075

Stream	Amount (KES)
Stall Rent Fees	1,481,000
Stock Market Fees	484,282.5
Stock Movement Fees	166,152.5
Veterinary Services Fees(meat inspection.,	1,283,705
Animal Vaccine, Meat Transport, Animal	
insemination, fisheries	
Water & Environment Fees- Consent, NEMA,	705,400
mining, penalties	
Other Revenues-Ins. Comp	1,170,000
Total Revenue	45,883,304

4.5.2.1 Revenue projections

The total revenue for the financial year 2020/2021 was KES 41,548,139.00, which is relatively high compared to the financial year 2021/2022, accounting for KES 37,856,468.50. This decrease crease could be attributed to the pandemic's effect, economic conditions and political activities. However, in the financial year 2022/2023, the revenue increased to KES 45,883,304.00, reflecting a growth rate of approximately 17.5%. This positive revenue trend can be attributed to the increase in revenue streams and political stability. The positive growth rate of 17.5% marks a significant milestone toward a sustainable municipality, assuming the trend continues.

4.6 Urban Infrastructure and Services

4.6.1 Transport Infrastructure

Road Transport

Road transport is the most dominant mode of transportation in the Municipality. The Municipality has an established network of classified roads consisting of Classes A, B, C, D and E. The Nairobi-Sultan-Hamud-Emali-Mombasa (A8) (Figure 11) and Emali-Loitoktok (A5) (Figure 10) Roads are the main transport corridors upon which the municipality's road network is anchored.



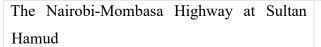


Figure 9 : A section of Nairobi-Sultan Hamud-Emali-Mombasa Road (A8)

Figure 10: Emali-Loitokitok Road (A5)

Other key connectivity channels in the municipality include the Emali- Ukia -Wote Road whose tarmacking is underway and B52-Kibini-Sultan Hamud-Kasikeu (C435) which is tarmacked and in good condition as shown in the map below. Within the urban nodes which are Emali and Sultan Hamud Urban centres, a few roads are tarmacked while most are gravelled or graded and in a fair condition. On the other hand, feeder roads in the hinterlands are either gravelled or graded with an urgent need for further upgrading.



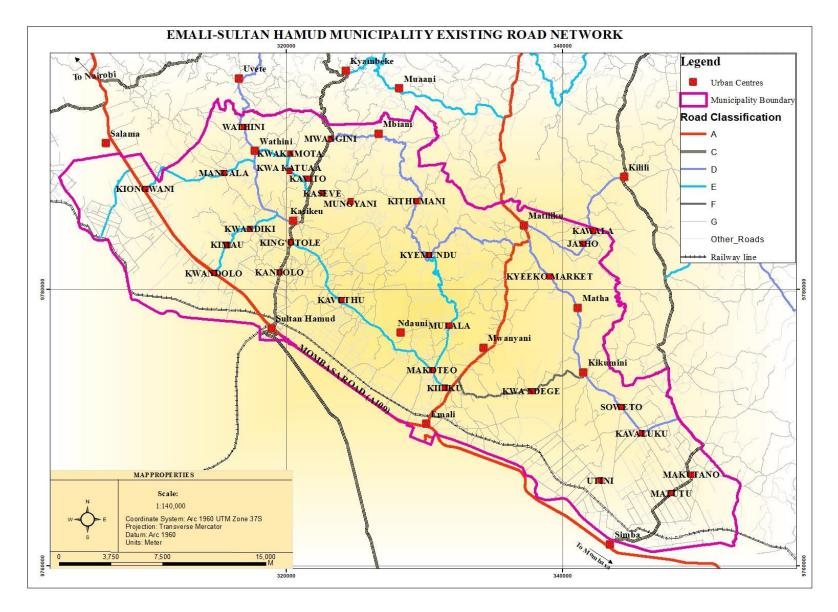




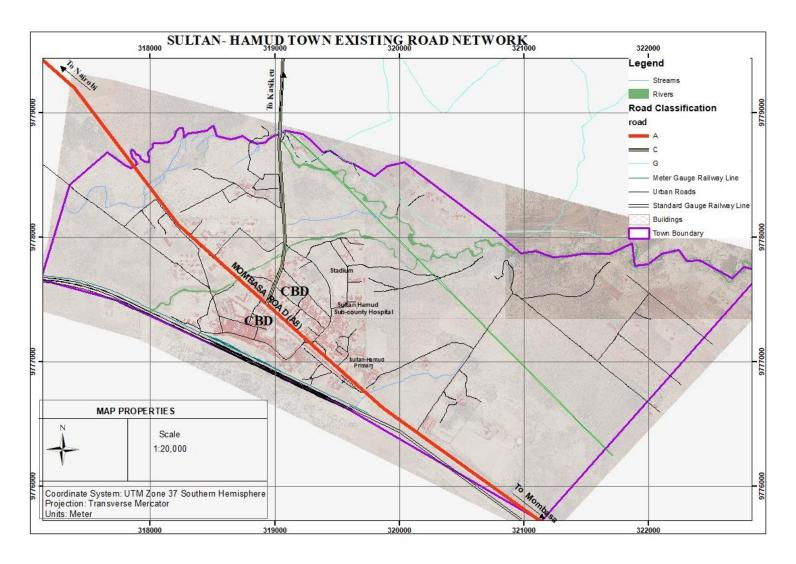
A street in Emali Town paved and providing for wayleave



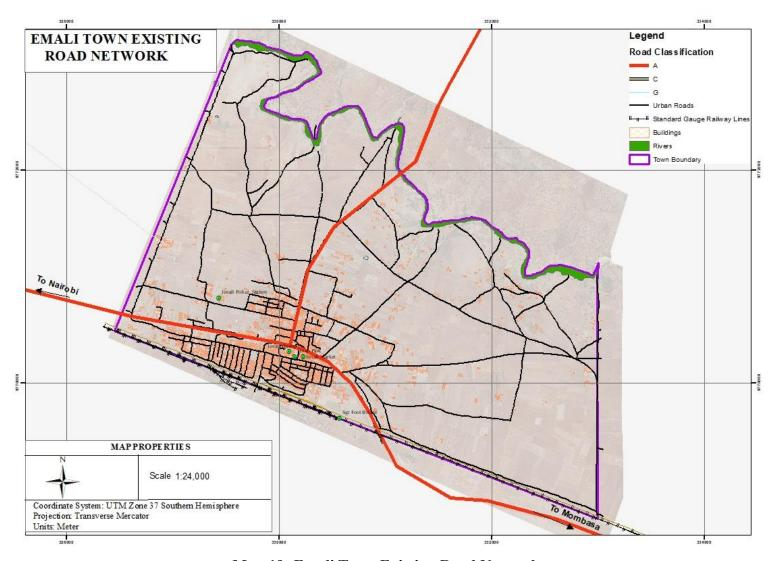
Figure 11 a: Several Road Infrastructure in Emali and Sultan Hamud Towns



Map 17: Existing Municipality Road Network



Map 18: Sultan Hamud Town Existing Road Network



Map 19: Emali Town Existing Road Network



Figure 12 b: Several Road Infrastructure in Emali and Sultan Hamud Towns

Most of the access roads within the CBD are encroached and in earth condition as shown in the figure below:



Figure 13: Road Condition within Sultan-Hamud Town



Figure 14: Road Condition within Emali Town

Source: Source: Field survey, 2023

90

Storm water drainage

Many of the roads within the municipality suffer from inadequate drainage infrastructure. The current drainage channels are often obstructed by solid waste, primarily due to a lack of necessary maintenance. This situation poses a significant problem for urban areas, as it increases their vulnerability to flooding, as exemplified by the recent inundation in Sultan-Hamud Town and Emali Town, resulting from the flat terrain of the area. The Government of Makueni County has undertaken a feasibility study and detailed design for storm water management in Emali Town, with the aim of reducing the flooding hazard, especially during the rainy seasons. There is also an inadequacy of major drainage structures, such as bridges and box culverts, along major roads, especially along the Muuoni River. The figure below shows roads with no drainage channels and channels that are clogged:





Lack of drainage channel along Nairobi-Mombasa Highway (A109)

Clogged drainage channel
Source: Field survey, 2023

Public transport

Public transport is the main means of transport in the municipality. The main operators include buses, 14-seater *matatus*, saloon cars (*probox and sienta*) and use of *bodabodas*. The public means of transport connect the municipality to major areas of influence such as Nairobi, Mombasa, Makindu, Machakos, Kitui and the East African community. The Nairobi-Mombasa highway is a crucial transportation route, but it is plagued by numerous accidents caused by the absence of designated pedestrian lanes and proper infrastructure.

The Public Transport is supported by terminus and parking facilities. For instance, Emali Township has a matatu terminus that is functional. Sultan-Hamud on the other hand has a designated Lorry Parking lot (Figure 15) to serve the long-distance trailers plying the Nairobi-Mombasa Highway.

However, further enhancement of the termini and parking facilities and enforcement of the use of the same facilities is essential to ensure that any land use conflicts that could lead to a dysfunctional municipality are solved.



Figure 15: Lorry Parking lot at Sultan Hamud

Source: Source: Field survey, 2023

This plan seeks to make proposals and strategies that will inform the road infrastructure improvement and development in the next 5 years and improve the urban nodes linkage within the municipality which will spur economic growth.

Rail Transport:

Emali-Sultan Hamud Municipality is served by the Nairobi-Emali-Mombasa Standard Gauge Railway and the old Meter-gauge Railway (Figure 16). The area is served by the SGR station situated in Emali Township, Kajiado County section.

This plan seeks to integrate the Rail transport to the road transportation system to ensure improved public transport efficiency, sealing the gaps which would result to traffic congestion in the future due to the growing population and ensuring that the community's welfare is taken care of by an increased travelers' satisfaction.



Figure 16: Emali SGR terminus and SGR & Old Railway line in Emali

Source: Source: Field survey, 2023

4.6.2 Water Supply

Emali-Sultan Hamud Municipality is served by various sources which include boreholes, piped water into the households, shallow wells, protected springs, rock catchment and sub-surface dams. Boreholes are the main source of water in the municipality serving a 52% of the municipality population. Clean piped water connection to the households in the municipality remains very low at 3%. The main water service provider is NolTuresh Loitokitok Water and Sanitation Company Limited. Overdependence on boreholes as a source of water supply for the municipality remains a challenge due to climate change effects which translates to low recharge of the underground water hence unstainable in the long run.

Rain water harvesting remains unexploited as a source of water for both domestic and agricultural purposes despite the fact that it could greatly contribute to solving the water shortage in supply in the Municipality. The chart elaborates further on the various sources of water and the catchment of the population they serve in the municipality.

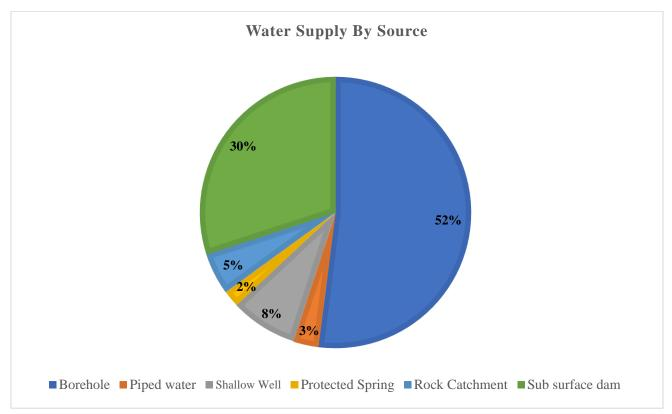


Chart 1: Water Supply by Source

4.6.3 Sanitation

The municipality lacks a well-defined drainage system. Most of the waste water from the Municipality especially in the built-up areas such as the urban centers runs through open drains (mainly grey water). The Municipality lacks a sewerage system hence residents depend on septic, pit latrines and other disposal methods. However, there is a decentralized treatment facility (DTF) at Sultan Hamud that if well operationalized, can handle the liquid waste in the town and the entire municipality.

Since 52% of the population depend on boreholes as a source of water, this poses a threat to the safety of consuming underground water which would be polluted from the use of septic tanks and pit latrines as a means of sewerage disposal.

Overall, it is observed that the Municipality does not have a modern sanitation system to handle liquid waste and there is an expressed need to develop a waste water management and treatment system.

4.6.4 Solid Waste Management

Emali and Sultan Hamud towns which are among the major urban centers in the municipality as per the urban centers classification in the county are the highest solid waste generators in the municipality. Efforts have been put to ensure a clean municipality where cleaning is done daily by designated market cleaners and waste is collected and deposited to established waste collection points in the townships, especially within markets. Emali town has a designated dumpsite while Sultan Hamud is temporarily being served by a non-designated dumpsite. The municipality lacks a proper waste management plan despite the efforts put and therefore this plan would be seeking to make appropriate proposals on the same. The figure below shows the improper waste management in the municipality:





Figure 17: Improper waste management

Source: Field survey, 2023

4.6.5 Energy

Currently the municipality has a variety of energy sources both for domestic and commercial use. The main urban centers like Sultan Hamud, Emali, Mulala, Matiliku and the homesteads neighboring all public schools are connected to the National Electricity Grid. Other sources of energy include kerosene, charcoal and wood. Utilization of these sources of energy is according to a household/commercial social economic status. Some of the energy sources are not sustainable like wood and charcoal and especially with the looming climate change crisis.

On alternative sources of energy, the area has a high potential for solar and wind energy, both at large and small scales. In terms of the facilities, the municipality has only one power sub-station located in Sultan –Hamud. This sub-station is not adequate to cater for the entire municipality.

4.6.6 ICT and Internet Connection

For the communications systems for Municipality, the trunk fibre optic cable passes through the proposed municipality. There are three cell phone providers in the region namely Safaricom, Telkom and Airtel (**Figure 18**). The townships are served adequately by Safaricom, Airtel and Telkom Telecommunication Networks. However, some areas in the hinterlands have poor access to telecommunication services. The area is also served by Emali and Sultan Hamud Post Offices.




Figure 18: Telecommunication mast in Sultan Hamud and Emali Towns

Source: Source: Field survey, 2023

4.7 Urbanization Trends

The primary settlement pattern observed within the project area is a linear development pattern along the major roads, mainly characterized by commercial activities. This pattern is exemplified by the experiences in Emali and Sultan-Hamud towns, which stand as the major urban centers in the municipality and have evolved into the primary commercial hubs for Kibwezi West and Kilome sub-counties, respectively. Their strategic positioning along the Nairobi-Mombasa highway has propelled their simultaneous growth, marked by an accelerated rate of development and population expansion since the 2000s. Several factors have contributed to the growth of these towns, including:

- Presence of institutions such as schools, Sub-County administrative offices, sub-county hospitals, and police stations.
- Availability of a standard gauge railway station in Emali town.
- Serving as stopping points for heavy trucks and Lorries enroute to Mombasa, Nairobi, and Uganda

4.8 Urban Housing

Housing within the municipality embodies the dynamic urban and rural habitation across diverse regions. The area showcases a variety of housing styles, including permanent, semi-permanent, and temporary row houses. Moreover, there is an increasing prevalence of low-rise and high-rise structures within urban centers. This transformation is fueled by the intensified urbanization and the vibrant commercial activity of key urban hubs like Emali and Sultan-Hamud, strategically situated along the Nairobi-Mombasa highway. In the municipality's hinterland, traditional houses and row houses dominate, primarily serving residential purposes. The figure below shows housing typologies within the municipality:





Flats Row house



Maissonette

Figure 19: Housing Typologies

Source: Source: Field survey, 2023

Notably, informal residential structures are also evident within the urban cores of the major towns. The urban centers are often characterized by urban decay as shown in the figure below due to the deterioration of the physical, social, and economic aspects of an urban area.





Dilapidated houses in Sultan-Hamud town



Dilapidated houses in Emali town

Figure 20: Dilapidated structures within the urban centres

Source: Source: Field survey, 2023

Emergence of informal settlements

There are emerging informal settlements in both Emali and Sultan Hamud towns due to a lack of proper planning and a low level of implementation of the existing physical development plans. The increased urbanization, high unemployment, and tenure insecurity in the towns have also contributed to the emergence of the informal settlements. There is a need to undertake planning and surveying of the emerging informal settlements in order to promote coordinated development in the area. Currently, Soko Mjinga, which is an emerging informal settlement in Emali Town, is being planned and surveyed. This is aimed at enhancing the tenure security of the residents in the area and will also improve their livelihood status.

4.9 Urban Social Issues and Marginalized Groups

The municipality is characterized by a range of challenges that impact its diverse population, with specific attention to marginalized groups, commercial sex workers, street families and drug addicts. Some of the vulnerable groups in the municipality comprise low-income families, informal settlement residents in the major towns (Emali and Sultan-Hamud), and people with disabilities. These groups face shortcomings across various social aspects, including poverty, inadequate housing, limited access to education and healthcare and social exclusion. It is essential to address the needs of these marginalized groups by developing programs aimed at safeguarding and enhancing the well-being of these identified vulnerable populations.

4.10 Urban Disaster and Risk Management

There is no fire station situated within the municipality. The closest fire station is located in Makindu about 47Km from Emali Township. The establishment of a fire station in the municipality would be key in dealing with fire dictators when they occur.

4.11 Urban Land Tenure

In the municipality, the prevailing land tenure systems predominantly consist of leasehold and freehold tenure. These tenure types dictate the manner in which land is held, utilized, and transferred within the region. The distribution of these tenure systems underscores a discernible pattern that corresponds to the differentiation between urban and hinterland areas.

The amalgamation of both leasehold and freehold land tenure systems within the municipality signifies a strategic land management approach that adapts to the diverse contexts of urban and hinterland environments.

This tailored approach empowers the municipality to strike a balance between urban development and rural preservation. By responding effectively to the distinctive requisites of various areas within its jurisdiction, the municipality will proactively address the multifaceted demands of its urban and hinterland landscapes. This strategic stance will enable the municipality to foster equitable growth, optimize land resource utilization, and ensure responsive governance, thereby nurturing sustainable development across its diverse regions.

4.12 Existing Municipal Institution Framework

The Municipality of Emali-Sultan Hamud was established through the Emali-Sultan Hamud Municipal Charter, which received approval from the County Assembly and was assented to by H.E the Governor in December 2022. This establishment is in accordance with the Urban Areas and Cities Act (UACA) of 2011, as amended in 2019.

The management of the Municipality is overseen by a Board whose members are selected through a competitive recruitment process by the Executive and subsequently endorsed by the County Assembly. The Board comprises a chairman and nine (9) Members, with five (5) of them nominated by Umbrella bodies and appointed by the Executive. This Board functions as a body corporate and is accountable to the County Executive Committee member responsible for physical and land use planning. However, due to the municipality's limited operational capacity, a significant portion of its functions are currently carried out by various County Government Departments. At present, the only operational entities are the Municipal Board and the Municipal Manager's office. The Municipality is encountering challenges in terms of its operational governance and management structure, which hinder its ability to effectively fulfill its mandate.

4.13 Urban Cross Cutting Issues

Urban cross-cutting issues encompass a range of challenges that span sectors and have comprehensive impacts on urban areas. These challenges extend beyond individual domains and intersect with various facets of urban life, governance, and development.

The key cross-cutting challenges necessitating coordinated efforts among the municipality include ensuring effective transportation networks for seamless mobility, adopting collaborative strategies for environmental sustainability and climate change adaptation, implementing joint initiatives to enhance urban safety and security, taking collective actions to ensure quality healthcare and sanitation, coordinating endeavors to generate economic opportunities and foster entrepreneurship, adopting collaborative approaches for inclusive governance and citizen engagement, synchronizing urban planning and service provision to manage growth, and making joint efforts to promote social inclusion and equity while bridging gaps in access and resources.

These challenges underscore the significance of cohesive strategies and collaborative frameworks among municipalities, which contribute to sustainable and resilient urban development, enhancing the quality of urban life and fostering equitable growth across regions. There is a need for the municipality to collaborate with neighboring municipalities, such as Wote municipality, as well as neighbouring counties to effectively address the highlighted cross-cutting issues and drive sustainable development forward.

4.14 Summary of the emerging issues

This section summarizes the emerging issues from all the analyzed sectors:

G .							
Sector	Emerging issues						
Natural and Physical	Presence of permanent and seasonal rivers						
Environment							
	Increased vegetation degradation due to continuous cutting of trees						
	without replanting						
	1 0						
Population	Increased urban population hence need to capitalize on human capital						
_							
Social Services and	Inadequate health facilities within the municipality						
Amenities							
Amemues	Inadequate ECDE centers						
	Tools of a decreate tentions in stitutions						
	Lack of adequate tertiary institutions						
	Inadequate dispensaries and the health centers within the municipality						
	Inadequate dispensaries and the health centers within the municipality						
	Inadequate technical and vocational institutions						
	madequate technical and vocational institutions						
	Lack of special schools for the physically impaired						
	Each of special schools for the physically impaired						
	Lack of mini-stadiums and inadequate playgrounds						
	1 1 30						
	Lack of recreational parks						
	Inadequate social halls						
	Lack of public libraries						
	In the marks Communication						
	Inadequate Cemeteries						

Sector	Emerging issues					
	Poor child protection and rehabilitations services					
Economic Analysis	Inadequate modern markets within the municipality					
	Lack of agro-based industries					
	Lack of incubation centres to promote entrepreneur skills to the youths					
	Inadequate light industrial parks					
	Lack of agro-based industries for agriculture product value addition					
	Lack of modern markets Inadequate open air markets					
	Inadequate open air markets					
Urban Infrastructure	Poor storm water drainage channels					
and Services	Inaccessible roads during rainy seasons					
	Encroached roads within the urban centres such as Emali and					
	Encroached roads within the urban centres such as Emali and Sultan- Hamud					
	Inadequate transport terminus and bus parks.					
	Lack of pedestrian lanes or proper infrastructure for pedestrians can					
	indeed cause conflicts and pose significant challenges in urban areas					
	low coverage of electricity across the wards with the municipality					
	inadequate street light and floodlights in urban centres					
	increased use of non-renewable source of energy for cooking and					
	lighting					
Water supply	Inadequate water supply					
	Silting of existing earth and sand dams					
	Unmaintained boreholes					

Sector	Emerging issues
	The unregulated construction of boreholes, especially when it leads
	to over-extraction of groundwater, can have significant negative
	consequences for both the environment and local communities
Sanitation	Lack of proper solid waste management system in the municipality
	and also in the urban centres
	Lack of sewer reticulation system and treatment site
	Lack of sanitary land fill and recycling plant
	Lack of skips and skip loaders
	Inadequate and lack of receptacles
Urbanization Trends	Increased uncoordinated development in the major urban centres
	Inadequate social facilities due to the increased population
	Emergence of informal settlements in the major urban centres
Urban Housing	Increased informal structures in the urban areas
Urban Social Issues	Lack of programs aimed at improving the wellbeing of the vulnerable
and Marginalized	groups
Groups	Lack of vulnerable population database for planning
	Commercial sex workers, and drug addiction
Urban Disaster and	Inadequate fire stations and personnel
Risk Management	Lack of disaster management centres
Urban Land Tenure	Increased tenure insecurity in the municipality
	Lack of land valuation roll
	Lack of land information system for proper land management and
	administration

Sector	Emerging issues					
Municipal Institution	Lack of an existing institution governance framework for the					
Framework	municipality functionality					
	Inadequate staff					
Urban Cross Cutting	Need to collaborate with other municipalities and counties for proper					
Issues	transportation and mobility, economy and climate resilience among					
	others.					

5 CHAPTER FIVE SPATIAL DEVELOPMENT FRAMEWORK

5.1 Overview

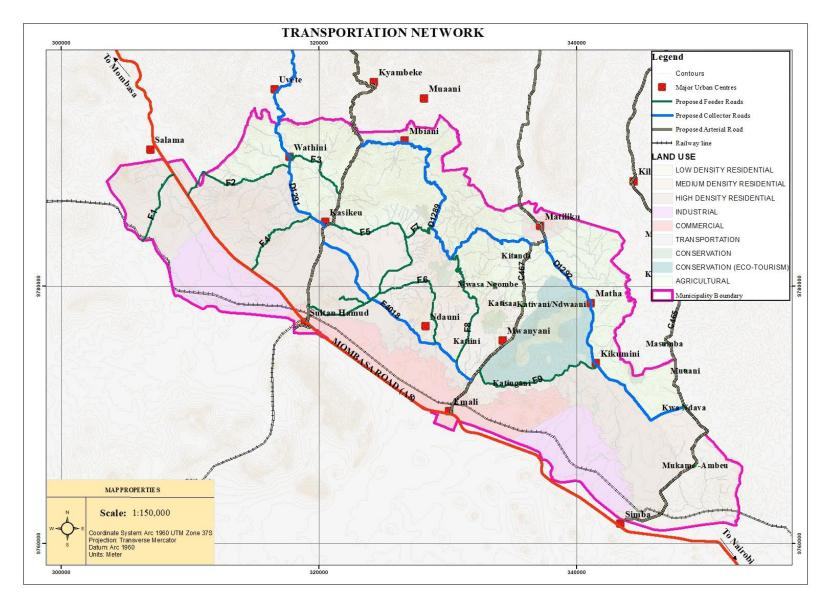
The spatial framework was informed by the findings from the situational analyses and the stakeholder's visions. The framework provides basic guidelines for land use management. It also outlines policies and principles related to land use, including zoning guidelines, development control measures and guidelines for the allocation and management of different land uses within the municipality.

5.2 Structuring Elements

Structuring elements encompass the components that both inform and determine the urban form and general development patterns. They serve as the foundation for analyzing spatial differences within the project area and for deliberating and devising guiding principles for spatial development and action-oriented approaches. Existing Developments and Trends, the road network and natural features, characterize the spatial structure of the municipality.

5.2.1 Transportation Network

The design and layout of broad land use zones have been significantly influenced by the existing transportation network structure. This influence is evident in how the various areas with similar development characteristics are delimited, effectively setting their limits. In land use planning, transportation plays a pivotal role by ensuring easy access and linking economic services to the transport system and associated infrastructure, including bus termini and car parking facilities. The transportation network has also played a crucial role in determining the location of different land uses, such as commercial zones, residential areas, and light industrial parks, which have been proposed along the major roads.



Map 20: Existing Transportation Network

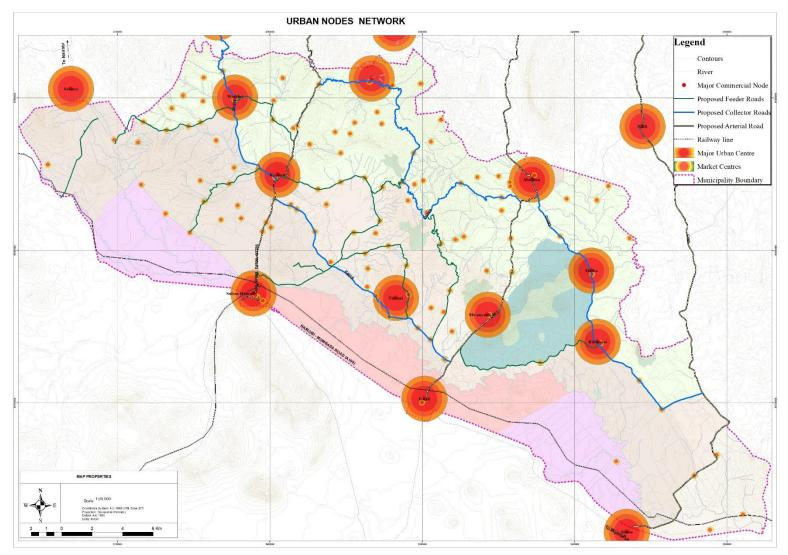
The key major roads that have notably influenced the land use zoning are as follows:

- i. A-8 -Nairobi Mombasa Road
- ii. A3- Kithimani Makutano Wamunyu Itangini Ukia Emali IBD Loitokitok
- iii. C- Meto Ilpatimaro Gatataek Emutoroki Selengei Sultan Hamud Kasikeu Katuaa
- iv. C465- Simba Thithi Nzueni

Map 20 above shows the municipality major transportation network:

5.2.2 Existing urban centers and existing developments

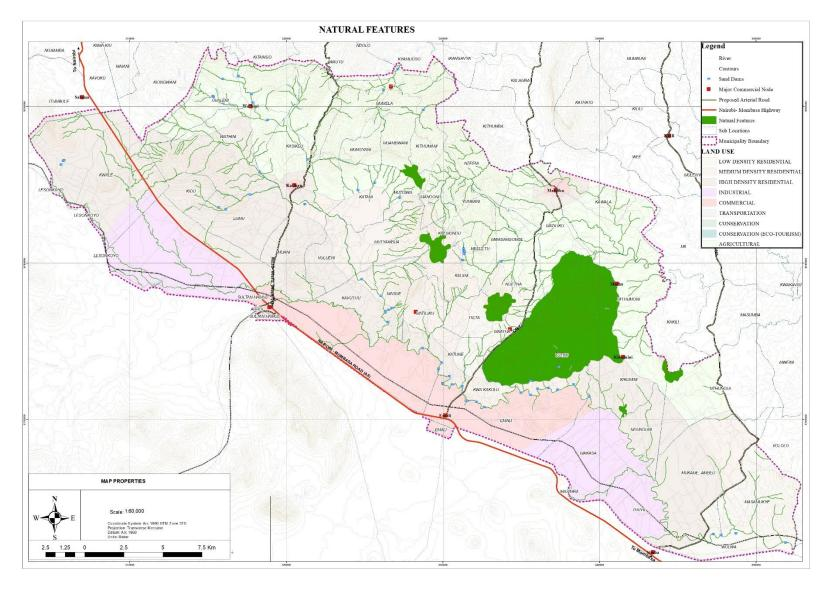
The municipality is characterized by multiple urban centers that have significantly influenced the development of broad land use zones. These existing urban centers and developments are integral to the municipality's spatial development framework, serving as essential building blocks for its growth and organization. They act as hubs for economic, social, and cultural activities, shaping the municipality's overall vitality and character. The arrangement of residential, commercial, industrial, and recreational zones is influenced by these centers, influencing the current land use patterns. They also play a crucial role in shaping the municipality's transportation infrastructure, with well-developed roads and public transit systems strategically connected to serve them. Preserving historically and culturally significant urban centers is essential for maintaining the municipality's heritage while embracing modern development. Zoning regulations and urban planning guidelines are shaped by these centers to maintain their character or promote specific land uses. The attractiveness of these centers affects investment and development decisions, fostering further growth in surrounding areas. Integrating these centers into the spatial development framework enables efficient use of existing resources and infrastructure, promoting sustainable growth. Recognizing the significance of existing urban centers empowers municipalities to strategically plan future development while preserving the municipality's unique identity. These elements form the backbone of the municipality's spatial development, contributing to its livability, functionality, and long-term sustainability. The map below shows the existing urban nodes network:



Map 21: Existing Urban Centers

5.2.3 Natural Features

Natural features, including rivers, streams, valleys, and hills, play a vital role in shaping a municipality's growth and development. They act as structuring elements, influencing the urban form in various ways. Rivers and streams historically facilitated trade and settlements along their banks, while valleys and hills present challenges and opportunities for road networks. These natural elements also impact spatial organization, land use, and development patterns. They contribute to the municipality's aesthetics, identity, and environmental balance, providing habitats for wildlife and supporting sustainable practices. However, they may pose risks, like flooding in low-lying areas, requiring proper disaster risk management and water management strategies. Integrating these natural features into urban planning ensures sustainable and visually appealing communities while preserving the area's ecological identity. Map 22 below shows the existing natural features within the municipality.



Map 22: Existing Natural Features

5.3 Proposed Structure Plan

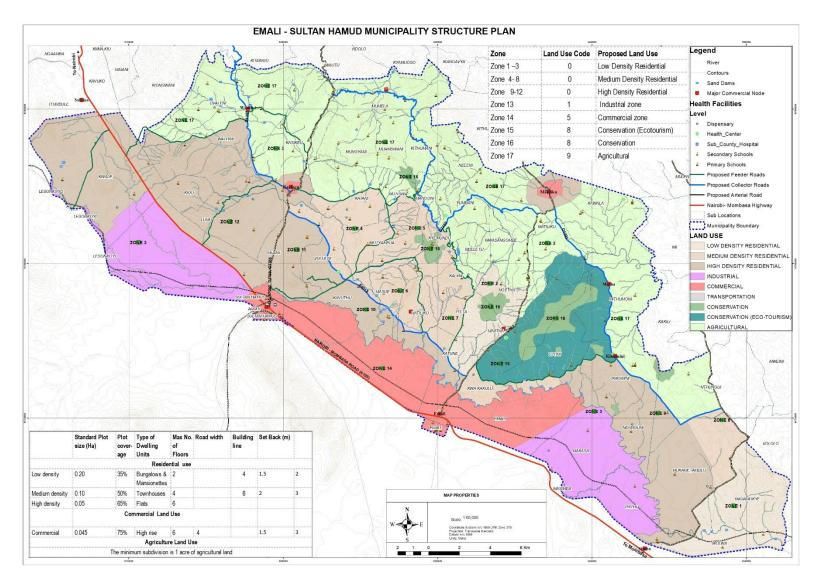
The structure plan outlines the suggested broad land use zones, serving as the foundation for creating a detailed land use plan. It presents the preferred direction for urban growth in the Town. The establishment of these broad land use zones is influenced by factors such as the transportation network, natural features, and existing settlement patterns. The designated land use zones encompass residential, industrial, transportation, conservation, and agricultural area as demonstrated in the broad land use classification and structure plan map below:

Table 16: Broad Land Use Classification

Zone	Land Use	Land Use	Existing area in	Percentages	
	Code		Hectares		
Zone 1 –3	0	Proposed Low Density Residential	4564.26	6.26	
Zone 4- 8	0	Medium Density Residential	12197.95	16.73	
Zone 9- 12	0	High Density Residential	10677.02	14.64	
Zone 13	1	Industrial zone	7187.43	9.86	
	2	Educational land use	388.44	0.53	
	4	Public purpose	45.74	0.06	
Zone 14	5	commercial zone	948.426	1.30	
	6	Public utility	47.517	0.07	
	7	Transportation	7430.426	10.19	
Zone 15	8	Conservation (Ecotourism)	3403.65	4.67	

Emali-Sultan Hamud Municipal Integrated Development Plan (2023-2027)

Zone	Land Use	Land Use	Existing area in	Percentages
	Code		Hectares	
Zone 16	8	Conservation	3626.016	4.97
Zone 17	9	Agricultural	22404.125	30.72
Total			72921	100



Map 23: Proposed Structure Plan

5.3.1 General guidelines for the residential and commercial zones

General guidelines for the residential and commercial zones in municipality structure plan development are crucial to ensure organized and sustainable urban growth. These guidelines typically address various aspects of land use, building design, infrastructure, and community wellbeing. Below are some common guidelines for each zone as stipulated in the structure plan

Table 17: General Development Guidelines

General Guid	General Guidelines							
	Standar d Plot size (Ha)	Plot coverag e	Type of Dwelling Units	Max No. of Floor	Road widt h	Buildin g line	Set (m)	Back
				3			Sid	Rea
							e	r
Residential us	e							
Low density	0.20	35%	Bungalows & Mansionette s	2	9M- 15M	4	1.5	2
Medium density	0.10	50%	Townhouses	4	18M -25M	6	2	3
High density	0.05	65%	Flats	6				
	Commerci	ial Land Us	se					
Commercia 1	0.045	75%	High rise	6	4		1.5	3
		Agriculture Land Use						
Agriculture Use	The minim	um subdivi	sion is 1 acre of	agricultu	ral land			

6 CHAPTER SIX

SECTORAL DEVELOPMENT STRATEGIES AND IMPLEMENTATION FRAMEWORK

6.1 Overview

This chapter provides sectoral development priorities, programs, projects and linkages with other sectors within the municipality and the institutional actors to these strategies. The strategies are focused on specific sectors.

6.2 Economic Development Strategies

An effective urban economy is composed of two essential elements: internal services and the economic base. The economic base component plays a pivotal role in propelling the growth of an urban area. It achieves this by drawing valuable resources and fostering innovation within the urban locality. Simultaneously, it extends its influence by supplying goods and services to the surrounding urban hinterland. On the other hand, the service component, though present, generally contributes minimally to the advancement of the urban area. It tends to serve basic subsistence needs rather than driving substantial development. To enhance the prospects of Emali- Sultan Hamud Municipal Board, a strategic approach is imperative. The municipality should concentrate on attracting resources and encouraging innovation to flow into the area. This multifaceted effort involves several key strategies.

Table 18: Economic Development Strategies

Challenges	Location	Objectives	Mitigation/ Strategies	Duration	Actors
Lack of an economic development framework	Municipality	To promote economic growth in Emali-Sultan Hamud Municipality	 Develop economic development strategy framework 	Short- term	Municipal boardDevelopment partners
Lack of a designated special economic zone	Sultan-Hamud Town	❖ To establish Sultan Hamud township as a special economic zone in Emali. This will foster economic growth, attracting foreign investment and promoting industrial development in the municipality	 ❖ Invest in world-class infrastructure, including roads, utilities (water, electricity, and telecommunications), and logistics facilities. Ensure that the SEZ has modern amenities to attract investors ❖ Collaborate with local educational institutions to provide training and 	Medium- Term, Long- term	 ❖ Government of Makueni County ❖ Municipal Board ❖ Development partners

Challenges	Location	Objectives	Mitigation/ Strategies	Duration	Actors
			skill development		
			programs tailored to the		
			needs of the industries		
			in the SEZ. A skilled		
			workforce is attractive		
			to potential investors.		
			Establish a one-stop		
			service center within		
			the SEZ to streamline		
			administrative		
			processes and reduce		
			bureaucracy. This will		
			make it easier for		
			businesses to set up and		
			operate within the zone		
			❖ Tailor incentives for		
			different industries to		
			attract a diverse range		
			of businesses. Offer		

Challenges	Location	Objectives	Mitigation/ Strategies	Duration	Actors
			customized packages		
			for manufacturers,		
			technology companies,		
			logistics providers, and		
			service industries.		
			 Engage with the local community to ensure that they benefit from the SEZ in terms of 		
			employment		
			opportunities,		
			infrastructure		
			development, and		
			social programs. This		
			can help build local		
			support for the project.		

Challenges	Location	Objectives	Mitigation/ Strategies	Duration	Actors
Lack of modern market	 Emali Town Sultan- Hamud Town Kasikeu urban centre 	To promote conducive business environment	❖ Construction of a modern two-storey market in each of the urban centre.	Short to medium term	 Government of Makueni County Municipal Board Development partners
Deteriorating market infrastructure	❖ Matiliku Urban centre	To promote conducive business environment	❖ Refurbish market structures and climate proofing of infrastructure	Medium- to long term	 Government of Makueni County Municipal Board Development partners
Lack of Local Development plans for special economic zones	 Sultan Hamud Town Emali Town Kosovo urban centre 	* To prepare masterplan for the development market centers	 Preparing local development masterplans for Emali, Kasikeu, Matiliku and Sultan Hamud 	Short- term	Government of Makueni CountyMunicipal Board

Challenges	Location	Objectives	Mitigation/ Strategies	Duration	Actors
	Matiliku urban centre				
Limited spaces for open air markets	* Municipality	To increase spaces for establishment of open-air markets	❖ Designing and operationalizing openair markets	Long- term	 Municipal Government of Makueni County Board Development partners
No modern industrial park	❖ Emali Town	 To promote income generation from local industries To create job opportunities for residents 	❖ Establish a municipal industrial park	Long- term	 Government of Makueni County Development Partners. Municipal Board

Challenges	Location	Objectives	Mitigation/ Strategies	Duration	Actors
Unemployment	❖ Municipality	To promote entrepreneurship and business ventures for startups	 Establish a business incubation center in the CBD. Establish a business planning committee Establishment of incubation centres at Emali and Sultan-Hamud towns Establishment of the municipal youth fund Offer grants, subsidies, or tax incentives to attract tech companies and entrepreneurs 	Medium- to long term	 ❖ Government of Makueni County ❖ Municipal Board ❖ Development partners
Limited spaces for setting up	Emali TownSultan HamudTown	To enhance craftsmanship and promote	Establish Juakali shades and spaces	Medium- term	Government of Makueni County Municipal Board

Challenges	Location	Objectives	Mitigation/ Strategies	Duration Actors
"Jua Kali" shades	 Matiliku urban centre Kwa Kakulu urban centre Kasikeu urban centre 	income generation		
Lack of a proper Information System for businesses and ventures	❖ Municipality	To enhance business ideas and information sharing	 Establish a municipal business development center Improvement on existing IT infrastructure 	Medium- Government of term Makueni County Long- Municipal Board term
Financial illiteracy and Inadequate Entrepreneurial skills	❖ Municipality	 To enhance livelihoods Promote revenue generation and financial literacy 	 Enhance entrepreneurial skills through trainings and workshops. 	Short- Government of term, Makueni County Mediumterm and long-term

Challenges	Location	Objectives	Mitigation/ Strategies	Duration	Actors
Lack of collaborations with the private sector	❖ Municipality	❖ To create synergy between government and private sector	 Enhance private sector partnerships and collaborations 	Medium- term	Government of Makueni County Municipal Board Private investors
Unexploited tourism ventures	Municipality	To promote sustainable tourism	 Conservation and promotion of culture and heritage Promoting domestic and cultural tourism through marketing and publicizing the cultural sites Promote ecotourism in Nzaui hills and Muuoni Hill 	Medium- term	Government of Makueni County Municipal Board

Challenges	Location	Objectives	Mitigation/ Strategies	Duration	Actors
Unexploited tourism ventures	* Municipality	To develop and promote tourism ventures	 Undertake inventory of all the potential tourism attraction sites within the municipality Encourage the development of MICE infrastructures within the main towns of Emali and Sultan Hamud. Sensitize communities on available business opportunities 	Medium- term	Government of Makueni County

6.3 Urban Infrastructure Improvement Strategy

This strategy is aimed at providing solutions and insights to the improvement of existing infrastructure such as transport system, water provision and energy access

6.3.1 Transport Improvement Strategy

The strategy was developed with a view to achieving an ambitious, yet realistic long-term vision that sets the trajectory for future change. This long-term vision incorporated the economy, climate change impacts and local environment based on a comprehensive understanding of existing infrastructure. Some of the major challenges facing the sector include; narrow roads, dead – end roads and road encroachment which have greatly contributed to urban congestion. The project area also lacks non-motorized facilities. Establishing link roads, pedestrian walkways, terminus parking lots and widening of the narrow roads are some of the measures proposed which will help in achieving the SDG 11. The following components informed the strategies framework:

i. Classification of roads

For an effective transportation system in the municipality, the roads have been categorized into three: arterial, collector and feeder roads.

Arterial Roads

The proposed arterial roads are the major trunk roads within the municipality that connect with the major towns and other major roads outside the municipality. Improving and expanding these arterial will enhance the area's economic development corridor among the major roads and also improve cross-boundary connectivity. The following roads have been proposed for widening to a minimum width of 25 meters and upgrading to bitumen status in the long run, as they are currently unpaved. Additionally, it is necessary to regularly maintain these roads in the immediate to short term. The identified roads are:

- (i) A3- Kithimani Makutano Wamunyu Itangini Ukia Emali IBD Loitokitok
- (ii) C- Meto Ilpatimaro Gatataek Emutoroki Selengei Sultan Hamud Kasikeu Katuaa
- (iii) C465- Simba Thithi Nzueni

Collector Roads

The collector roads serve as connections between urban centers within the municipality. This integrated approach aims to enhance mobility and provide easy access to market products and other facilities. By adopting an interdependence model, it will promote the growth of urban nodes within the municipality. Currently, all the classified collector roads are narrow and unpaved, rendering them impassable during the rainy seasons. To establish smoother and more reliable transportation routes, it is recommended to widen these roads to a minimum width of 18 meters and upgrade them to bitumen status in the long run. Additionally, regular maintenance is necessary in the immediate to short term. The classified collector roads are as follows:

- (i) D1291 Kasikeu_Kyale Road
- (ii) D1289 Kyakatoni_Kwabambu Road
- (iii)D1292 Kwabambu_Makutano Road
- (iv) E4018 King'Otole_Katune Road

Feeder roads

These roads serve as connections between the proposed arterial and collector roads. However, most of these roads are narrow and in poor condition, which renders them impassable during rainy seasons. To address this issue, it is recommended to widen these roads to a minimum width of 15 meters and upgrade them to bitumen status in the long term. By improving these Feeder roads, the movement efficiency in the area will be enhanced. Additionally, it is crucial to ensure regular maintenance of these roads in the immediate to short term to maintain their functionality and safety. The proposed feeder roads are described below:

- (i) E4020 Marwa Kiongoni Road –F1
- (ii) E4021 Ikuutani_Kayata Road F2
- (iii)E4022 Mbiini Kitivo Road -F3
- (iv) E4019- Ndubini -Enguli Road -F4
- (v) G41476- Kathikwani_Mutyambua & G41465 Kwangiti_Mutyambua Roads- F5
- (vi) G41379 Kyunguni Ecd_Matiku Road –F6
- (vii) G41632- Mutyambua_Manooni Road –F7
- (viii) E4017- Mbeletu_Kwakotoe Road- F8
- (ix) F4004- Kativani_Kikumini Road F9

ii. Proposed Transport Network Interventions

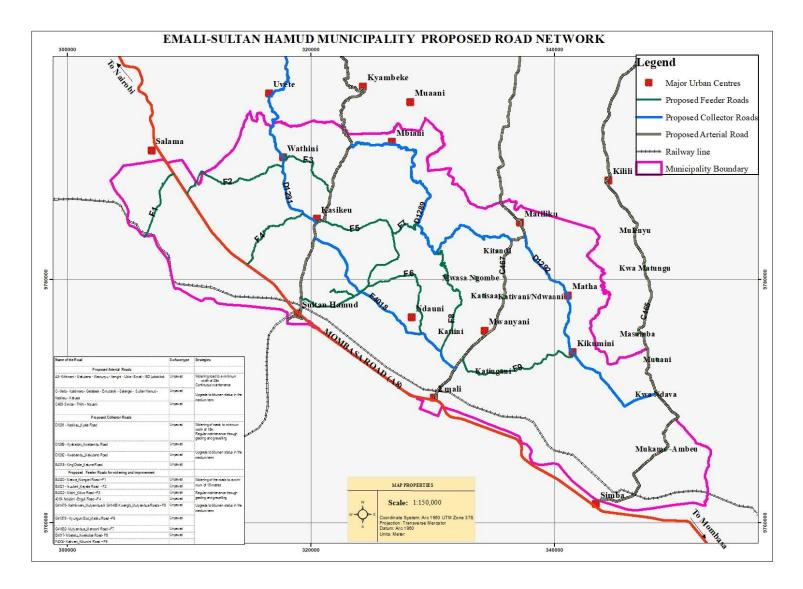
The proposed interventions such as creation of feeder roads, widening of roads and upgrading to bitumen are meant to ease the urban congestion and stimulate economic growth. The table below provides details out the proposed interventions, implementation timeframe and the actors to be involved.

Table 19: Proposed Transport Network Interventions

Name of the road	Surface	Strategies	Actor
	type		
Proposed Arterial Roads			
A3- Kithimani - Makutano - Wamunyu - Itangini - Ukia - Emali	Unpaved	o Continuous maintenance	KeNHA
- IBD Loitokitok			
C- Meto - Ilpatimaro - Gatataek - Emutoroki - Selengei -	Unpaved	o Upgrade to bitumen status	KeRRA
Sultan Hamud - Kasikeu - Katuaa		in the medium term	
C465- Simba - Thithi - Nzueni	Unpaved		KeRRA
Proposed Collector roads			
D1291 - Kasikeu_Kyale Road	Unpaved		Government of
D1289 - Kyakatoni_Kwabambu Road	Unpaved	o Widening of roads to a	Makeuni County
D1292 - Kwabambu_Makutano Road	Unpaved	minimum of 18m wide	
E4018 - King'Otole_Katune Road	Unpaved	o Regular maintenance	
		through grading and gravelling	
		Upgrade to bitumen status	
		in the medium term	

Name of the road	Surface	Strategies Acto	or
	type		
Feeder roads			
Proposed Feeder Roads (1-9) for Improvement	Unpaved	o Widening of the roads to a o C	Government of
✓ E4020 - Marwa_Kiongoni Road –F1		minimum of 15 metres N	Makeuni County
✓ E4021 - Ikuutani_Kayata Road - F2			
✓ E4022 - Mbiini_Kitivo Road –F3		o Regular maintenance	
✓ E4019- Ndubini -Enguli Road –F4		through grading and	
✓ G41476- Kathikwani_Mutyambua & G41465		gravelling	
Kwangiti_Mutyambua Roads- F5			
✓ G41379 - Kyunguni Ecd_Matiku Road –F6		o Upgrade to bitumen status	
✓ G41632- Mutyambua_Manooni Road –F7		in the medium term	
✓ E4017- Mbeletu_Kwakotoe Road- F8			
✓ F4004- Kativani_Kikumini Road – F9			

The map below shows the proposed municipality transportation network

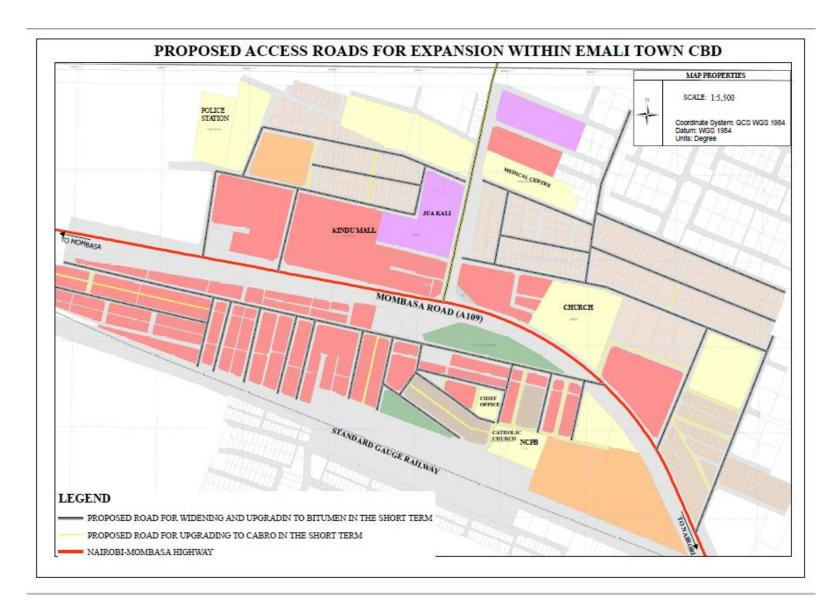


Map 24: Emali-Sultan Hamud Municipality Proposed Road Network

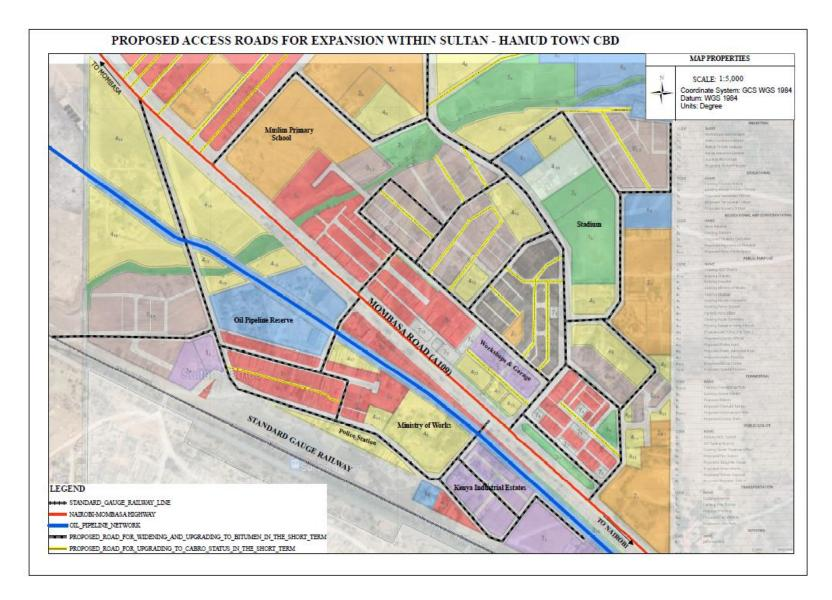
iii. Improvement of urban roads within the urban centres

The access roads to the urban centers within Emali and Sultan-Hamud Municipality, face several challenges such as narrowness, encroachment, and the absence of non-motorized transport (NMT) facilities. Additionally, many of these roads become impassable during rainy seasons. Furthermore, congestion is prevalent within the urban core, primarily due to the lack of link roads and narrow roads within the central business district (CBD) of Emali, Kasikeu and Sultan Hamud Townships. To enhance the transportation network in the urban centers, the following strategies are recommended:

- Widening the existing roads to promote hierarchy and reduce traffic congestion.
- Establishing non-motorized transport (NMT) facilities to encourage walking and cycling.
- Resolving the issue of encroached roads and proposing new links for better connectivity.
- Opening up encroached roads within the urban centers as outlined in their Local Physical and Land Use Development Plans. This will create a well-connected network, enhancing mobility and movement.
- Widening all roads to a minimum of 9meters, as recommended by the physical planning handbook of 2007, to alleviate urban congestion.
- Ensuring the provision of 6-meter service lanes and backlanes in all commercial zone areas to reduce congestion in major urban centers such as Emali and Sultan-Hamud.
- Upgrading all access roads in Sultan-Hamud and Emali towns to bitumen in the short term for efficient mobility.
- Upgrading service lanes to cabro status in the short term.
- Establishing feeder roads to ease congestion within the central business district (CBD).



Map 25: Proposed Road for expansion within Emali town CBD



Map 26: Proposed Road for widening and upgrading within Sultan-Hamud Town

iv. Proper Storm Water Drainage System

It has been observed that all roads within the project area, with the exception of Nairobi-Mombasa Highway (A8), lack a storm water drainage system. This deficiency poses a significant challenge, particularly during the rainy seasons when floods occur and the drainage channels become clogged with waste, especially within the urban core. To address these issues and ensure proper storm water management, it is essential to develop a comprehensive storm water drainage system. This system should be designed to handle the volume of water during heavy rains and prevent flooding in the project area. Measures should be put in place to prevent the clogging of drainage channels by waste materials, particularly within the urban core.

v. Provision of support infrastructure

Most of the urban centres in the region suffer from inadequate floodlights and street lights. This insufficiency not only affects the security of the area but also hampers the economic vibrancy within the region. Therefore, it is crucial to address this issue by installing adequate street lights and floodlights.

vi. Establishment and improvement of the existing terminus

Establishing bus stops within market centers and improving the existing terminus in Emali and Sultan-Hamud towns are important steps to enhance public transportation and infrastructure in those areas. This requisite infrastructure include:

- ✓ Installing adequate lighting within the terminus and bus stops to ensure safety and visibility, especially during the evening and night hours.
- ✓ Proper drainage systems to prevent waterlogging during rainy seasons.
- ✓ Construction of sanitation blocks to ensure cleanliness and hygiene.
- ✓ Provision of adequate trash bins for proper waste management.

vii. Establishment of the adequate parking lots

Establishing adequate parking lots, including a dedicated lorry park, is indeed essential to address the issue of congestion caused by a high number of Lorries in Emali and Sultan-Hamud towns. Additionally, the establishment of sufficient parking spaces for other vehicles within the urban centers is crucial. This approach will not only cater to the parking needs of the general public but also provide an opportunity to generate revenue for the municipality.

The table below summarizes the challenges identified, the strategies proposed to mitigate the challenges, the duration of the implementation, and the actors involved.

Table 20: Transportation Strategies and Implementation Framework

Challenge	Affected	Objective	Mitigation/Strategies	Duration Actors
	Area			
Lack of the	Municipality	❖ An efficient	❖ Preparation of the	Medium
municipality		transportation	municipality integrated	term Board
integrated		network	transportation plan	❖ Development
transportation				partners
plan				
Lack of storm	❖ Sultan-	❖ To develop a	• Preparation of a	Short term
water drainage	Hamud	comprehensive	comprehensive storm water	Board
plan	Kasikeu	storm water	drainage plan	❖ Development
	❖ Matiliku	drainage plan	❖ Conduct a thorough	partners
	Market	❖ To reduce the risk	assessment of the current	❖ Government of
	centres	of flooding,	storm water drainage	Makueni
	❖ Mbitini and	enhance water	infrastructure and its	County
	Mustiswa	quality, and foster a	deficiencies.	
		more resilient and	❖ Document existing drainage	
		sustainable	systems, including their	
		community.		

Challenge	Affected	Objective	Mitigation/Strategies	Duration	Actors
	Area				
			condition, capacity, and		
			functionality		
			❖ Identify areas prone to		
			flooding or water stagnation		
			due to the lack of proper		
			drainage.		
			* Ensure compliance with		
			national and county		
			regulations related to storm		
			water management and		
			drainage.		
			❖ Engage with local		
			communities and		
			stakeholders to understand		
			their concerns and priorities		
			regarding storm water		
			management.		
			 Conduct hydrological studies 		
			to determine rainfall patterns,		

Challenge	Affected	Objective	Mitigation/Strategies	Duration	Actors
	Area				
			runoff rates, and potential		
			flood risk areas		
			❖ Develop a comprehensive		
			storm water drainage plan		
			based on the assessment and		
			hydrological analysis		
Unclassified	Emali	❖ To create a safe,	❖ Classify all the roads within	Short term	Municipal
Urban Roads	❖ Sultan-	efficient, and	the municipality		Board
	Hamud	sustainable			
	Kasikeu	transportation			
	Matiliku	network that			
		supports the overall			
		well-being and			
		development of the			
		community.			
Traffic	❖ Sultan-	❖ To minimize traffic	❖ Opening and widening of the	Short –	❖ Municipal
congestion	Hamud	congestion in the	roads within the CBD.	medium -	Board
	Town	CBD		long term	
	❖ Emali Town				

Challenge	Affected	Objective	Mitigation/Strategies	Duration Actors
	Area			
	Matiliku			❖ Government o
	Kasikeu			Makueni
				County
				❖ Development
				partners
Missing	Emali	To enhance	❖ Establishment of back	Short-
commercial	❖ Sultan-	functionality	lanes/streets for all	medium- Board
service and back	Hamud		commercial plots (minimum	long term
lanes	Kasikeu		6m wide).	partners
	Matiliku		❖ Establishment of 4m service	
	Market		lanes for commercial plots	
	centres		fronting roads above 18M.	
			Implementation of the Emali,	
			Sultan-Hamud, Kasikeu and	
			Matiliku local physical and	
			land use development plans	
			❖ Preparation of the local	
			physical and land use	

Challenge		Affected	Objective	Mitigation/Strategies	Duration	Actors
		Area				
				development plans for the		
				market centres		
Inadequate		❖ Emali	❖ To have functional	Establishment of another	Short term	Municipal
space	for		and efficient	functional bus park with		Board
existing	bus		bus/matatu	adequate support		❖ Development
parks			terminus	infrastructure		partners
				❖ Improvement of the existing		
				bus park at the CBD		
Lack of	bus	❖ Sultan-	❖ To have functional	❖ Establishment of a fully	Short term	Municipal
terminus		Hamud town	and efficient	functional modern bus		Board
		Matiliku	bus/matatu	terminus with requisite		❖ Government of
		Kasikeu	terminus	infrastructure		Makueni
		❖ Market		o Identify and acquire an	Long term	County
		centres		appropriate location for		❖ Development
		Control		the bus terminus,		partners
				considering factors such		
				as accessibility, proximity		
				to key routes, and future		
				expansion potential		

Challenge	Affected	Objective	Mitigation/Strategies	Duration	Actors
	Area				
			 Conduct a comprehensive 		
			feasibility study to assess		
			the economic, social, and		
			environmental viability of		
			the bus terminus project		
			o Construct terminal		
			buildings, platforms		
			ticket counters, waiting		
			areas, and passenger		
			amenities, prioritizing		
			accessibility and		
			passenger comfort.		
			o Implement modern		
			facilities such as Wi-Fi		
			charging stations, and		
			clean restrooms.		

Challenge	Affected	Objective	Mitigation/Strategies	Duration	Actors
	Area				
Inadequate	Emali Town	❖ To increase	❖ Establishment of adequate	Medium	❖ Municipal
space for lorry	❖ Sultan-	designated parking	parking lots for the lorries at	term	Board
park	Hamud	spaces and reduce	Emali and Sultan - Hamud		❖ Government of
	Town	congestion	towns		Makueni
					County
					❖ Development
					partners
Lack of	❖ Sultan –	❖ To increase	❖ Establishment of adequate	Short term	❖ Municipal
designated space	Hamud	designated parking	parking lots for the lorries		Board
for lorry park	Town	spaces and reduce			❖ Development
		congestion			partners
Inefficiency in	Emali	❖ To improve	❖ Widening of the existing	Short to	❖ Government of
movement and	❖ Sultan –	movement	roads to promote hierarchy	medium	Makueni
traffic	Hamud	efficiency	which helps in reducing the		County
congestion			traffic.		Municipal
			❖ Opening up of the encroached		Board
			roads and proposing new		❖ KURA
			links for connectivity		❖ Development
			purposes		partners

Challenge	Affected	Objective	Mitigation/Strategies	Duration	Actors
	Area				
			Upgrading of the urban roads		
			to Cabbro and bitumen status		
			(Emali and Sultan Hamud		
			improvement roads map)		
Encroachment	Emali Town	❖ To increases	Opening up encroached roads	Short term	❖ Government of
of the road	❖ Sultan-	accessibility	within the urban centers as		Makueni
reserves	Hamud		outlined in their Local		County
	Town		Physical and Land Use		Municipal
	Matiliku		Development Plans. This will		Board
	urban centre		create a well-connected		
	Kasikeu		network, enhancing mobility		
	urban centre		and movement.		

Challenge	Affected	Objective	Mitigation/Strategies	Duration	Actors
	Area				
Most of the	Emali town	To enhance	❖ Upgrade the CBD access	Short term	Municipal
access roads	❖ Sultan-	accessibility.	roads to cabbro status		Board
within the urban	Hamud town	❖ To contribute to the			❖ Government of
centers CBD are	Matiliku	vitality and			Makueni
in poor condition	Kasikeu	attractiveness of the			County
		CBD, benefiting			❖ Development
		both residents and			partners
		businesses in the	 Upgrade to bitumen status 	Medium	
		area.	10	to long	
				term	
Classified roads	 Municipality 	❖ To improve the	❖ Upgrading of the roads to	medium-	❖ Government of
are in earth		condition of the	murram and bitumen	long term	Makueni
condition		roads	❖ Continuous maintenance of	Short	County
(shown in map)			the roads	term-	Municipal
				medium –	Board
				long term	❖ KERRA

Challenge		Affected		Obj	jective			Mitigation/Sta	rategie	S	Duration		Actors
		Area											
Open drainage	*	Sultan	*	То	ensure	proper	*	Construction	of	closed	Short term	*	Government of
system within		Hamud		stor	m	water		drainage system	m alon	g all the			Makueni
the CBD		Town		mar	nagemen	ıt		roads within th	e CBD				County
	*	Emali Town										*	Municipal
	*	Matiliku											Board
		urban centre										*	Development
	*	Kasikeu											partners
		urban centre											
	*	Market									Long term		
		centres											
Lack of proper	*	Municipality	*	То	ensure	proper	*	Construction	of o	drainage	Short-	*	Government of
drainage system				stor	m	water		system on all t	he road	ls	medium-		Makueni
				mar	nagemen	t					term		County
			*	То	minim	ize the						*	Municipal
				dan	nage d	one to							Board
				infr	astructu	re						*	KeNHA
												*	KERRA

Challenge			Affected		Objective		Mitigation/Strategies	Duration		Actors
			Area							
Lack	of	*	Sultan	*	To enhance non-	*	Construction of pedestrian	Short-	*	Government of
pedestrian			Hamud and		motorized transport		walkways along all the CBD	medium-		Makueni
walkways			email towns		efficiency		roads.	long term		County
		*	Market			*	Provision of walkways on all		*	Municipal
			centres				the roads being upgraded to			Board
							bitumen standard.		*	Development
										partners
Lack	of	*	Sultan	*	To increase parking	*	Construct the parking lots	Short to	*	Government of
designated			Hamud		spaces		with the necessary	medium		Makueni
parking lots			Town	*	To increase the		infrastructure, including	term		County
		*	Emali Town		municipality		paved surfaces, lighting,		*	Municipal
		*	Matiliku		revenue		signage, and security			Board
			urban centre				features.		*	Development
		*	Kasikeu			*	Enforcement of the provision			partners
			urban centre				of the parking lots during			
		*	Market				development	Long term		
			centres							

Challenge		Affected		Objective		Mitigation/Strategies	Dura	tion		Actors
		Area								
Inadequate high	*	Sultan	*	To create a secure	*	Installation of high mast flood	Short	t term	*	Government of
mast flood lights		Hamud		environment for		lights				Makueni
& street lights		Town		business operations	*	Installation of the street lights				County
	*	Emali Town				in the strategic areas of CBD			*	Municipal
	*	Matiliku								Board
		urban centre							*	Development
	*	Kasikeu								partners
		urban centre								
	*	Market					Medi	ium		
		centres					to	long		
							term			

6.3.2 Health improvement Strategies

Rapid urbanization and absence or inadequacy of urban planning can lead to unhealthy environments which sustain infectious diseases (e.g. COVID-19, HIV/AIDS, tuberculosis, pneumonia, cholera) and non-communicable diseases (heart diseases, respiratory illnesses, obesity, cancers, diabetes, mental health illnesses). Some of the major health facilities (level 4) within the municipality include: Mutyambua hospital, Matiliku Sub County Hospital, Sultan Hamud SC hospital and Kilome Nursing Home. However, the area residents lack a community health centre whose aim is to keep residents in better health by taking into account their environment and social conditions. The strategies are aimed at mitigating and solving the identified and expected challenges and are outlined in the table below:

Table 21: Health improvement Strategies

Challenges	Location	Objectives	Mitigation/ Strategies	Duration	Actors
Insufficient	Municipality	❖ To improve and	❖ Equipping and	Long-term	❖ Government
health	1 7	enhance access to	Upgrading of the		of Makueni
facilities		healthcare services	hospitals to model		County
and			health centers with		Municipal
personnel			requisite infrastructure		Board
P			in:		❖ Development
			✓ Kasikeu health		partners
			centre		P
			✓ Emali sub-county		
			hospital		
			✓ Matiliku level (IV)		
			sub county		
			✓ Mwanyani health		
			centre		
			* Establishment of a		
			trauma center at Emali		
			Sub-County Hospital		
			Sub-County Hospital		

Challenges	Location	Objectives	Mitigation/ Strategies	Duration	Actors
		❖ Improve quality of health within the municipality	 ❖ Establish level 3 health facilities in Nguu and Kilili wards ❖ Establishment of health center in Ndunguni ❖ Provision of adequate medical personnel and equipment in the health facilities through staffing and equipping ❖ Install new equipment and using modern technology 		
Expensive health care service provision	Municipality	❖ To strengthen healthcare financing	 Creating awareness on health insurance cover though NHIF Establish collaborations to 	Short-term	❖ Governmentof MakueniCounty❖ NGOs

Challenges	Location	Objectives	Mitigation/ Strategies	Duration	Actors
			support equitable access to health care including private insurers and other stakeholders.		Municipal Board
Inadequate public awareness on disease preventive measures e.g., malaria	Municipality	To minimise disease infections	 Promotion of community health services Holding of public forums and local media sensitization among the residents 	Short- medium- long term	 Government of Makueni County NGOs Municipal Board

6.3.3 Education strategies

While the project area boasts sufficient primary and secondary schools in line with the accessibility index analyses, the distribution of ECDE centers is inadequate and uneven. Education carries the potential to enhance economic opportunities and facilitate social mobility. The educational strategies in place are designed to enhance residents' access to quality education:

Table 22: Education Strategies

Challenges	Location	Objectives	Mitigation/ Strategies	Duration	Actors
Inadequate	Municipality	❖ To enhance	Establishment of adequate	Short-	Government
ECDEs		early	ECDE centres within the	medium-	of Makueni
centers		childhood	municipality		County
		education	Equip institutions with		Private
			infrastructure that will allow		developers
			inclusion of persons living with		Municipal
			disability such as ramps and lifts		Board
Inadequate	Municipality	* То	 Establishment of Technical and 	Long	❖ National
Technical		promote	Vocational College at Kasikeu	term	Government
and		technical	Establishment of a medical		❖ Government
Vocational		skills	training college at Sultan		of Makueni
College			Hamud		County
					Municipal
					Board

Challenges	Location	Objectives	Mitigation/ Strategies	Duration	Actors
					Private developers
Lack of an adult training education centre	❖ Municipality	* To increase literacy level	❖ Establishment of adult literacy centers in Emali, Sultan Hamud and Kasikeu	Long- term	 Government of Makueni County Private developers Municipal Board
Lack of a special school for the people physically impaired	❖ Municipality	To increase access to educational facilities	 Establishment of fully equipped special education for the physically impaired at Emali Town 	Long- term	 Government of Makueni County Municipal Board Development Partners

Challenges	Location	Objectives	Mitigation/ Strategies	Duration	Actors
Lack of conducive environment for early identification and nurturing of talents	Municipality	To identify, nurture and promote talent exploitation	Establishment of a functional talent centre at Sultan- Hamud and Matiliku urban centres.	Long	 Government of Makueni County Municipal Board Development Partners
Lack of day care centres	❖ Municipality	 ❖ To promote early childhood development ❖ To foster community connections and reducing disparities 	❖ Establishment adequate day care centres	Long	❖ Municipal Board❖ Residents

Emali-Sultan Hamud Municipal Integrated Development Plan (2023-2027)

Challenges	Location	Objectives	Mitigation/ Strategies	Duration	Actors
Lack of the	Municipality	❖ To provide	Establishment of the university	Long	❖ National
university		high-quality		term	Government
		education and			❖ Government
		facilitate			of Makueni
		research in a			County
		wide range of			❖ Development
		academic			Partners
		disciplines			

6.3.4 Energy

The primary energy source for lighting within the project area is electricity, facilitated through a connection to the national grid, benefiting the majority of residents. For cooking, firewood and charcoal are commonly used energy sources. However, the reliance on non-renewable energy is unsustainable due to its contribution to greenhouse gas emissions, particularly CO2, which significantly fuels global warming and climate change. To address this, the development of sustainable urban energy is imperative, aiming for optimal energy efficiency with minimal or zero carbon emissions. This energy should be readily available, accessible, fair, and dependable to users. The ultimate objective is to revolutionize energy and resource consumption throughout the community's functions.

Sustainable urban energy offers various advantages:

- Reduced Carbon Emissions
- Decreased Dependency on Fossil Fuels
- Introduction of Cleaner Fuels
- Expanded Use of Renewable Energy
- Promotion of Energy Source Diversification
- Enabling Citizens' Access to Energy Services and Energy-Efficient Practices Information to Alleviate Poverty.

Table 23: Sustainable Urban Energy Strategies

Challenges	Location	Objectives	Mitigation/ Strategies	Duration	Actors
Inadequate power connections to households	Municipality	To improve coverage of electricity to more households in the municipality	* Intensifying the rural electrification program	Long-term	 Kenya Power and Lighting company Rural Electrification and Renewable Energy Corporation (REREC)
Over reliance on non- renewable sources of energy	Municipality	To promote use of affordable and environmentally friendly sources energy	 Utilization of green renewable energy and gender parity. Exploitation of wind renewable energy at Nzeveni area and parts of Chyullu. 	Short-term Medium- term	 REREC Government of Makueni county Municipal Board

Challenges	Location	Objectives	Mitigation/ Strategies	Duration	Actors
			 Enhance usage of biogas and solar energy Creating awareness on the use of alternative sources of energy that are environmentally friendly Encourage use of clean cooking technologies, LPG and E cooking in the towns. 		
Increased power outage in the municipality	❖ Municipality	To ensure a reliable and efficient electrical distribution system.	 Establish power sub-station in Matiliku Create awareness on the importance of integration of renewable energy 	Short-term Medium- term	 REREC Government of Makueni county Municipal Board

Challenges	Location	Objectives	Mitigation/ Strategies	Duration	Actors
Inadequate	❖ Sultan –	❖ To maximize on	❖ Installation of adequate	Short term	Municipal
flood lights	Hamud	security for	flood-lights and street		Board
	Emali	businesses	lights		❖ Government
	Matiliku				of Makueni
	Kasikeu				County
					❖ Development
	❖ Nguuni			Medium	partners
	Kamuuani			term	
	Muua,				
	Kiuani,				
	Matiliku,				
	Itutu,				
	Kikumini,				
	Vutini,				
	Makutano				
	Ndauni,				
	Mbuthani,				
	Kavuthu,				
	Mbulutini,				

Challenges	Location	Objectives	Mitigation/ Strategies	Duration	Actors
	Other	To maximize on	Installation of adequate	Long term	Municipal
	market	security for	flood-lights and street		Board
	centres	businesses	lights		❖ Government
	within the				of Makueni
	municipality				County
					❖ Development
					partners

6.3.5 Information Communication Technology (ICT)

The municipality is distinguished by its internet cyber services and the presence of Safaricom boosters, which indicate a strong network coverage. Investing in Information and Communication Technology (ICT) will not only enhance residents' quality of life but also promote sustainability and cost-efficiency. Additionally, this investment will expedite government objectives at a reduced cost, while ICT players stand to tap into existing market opportunity. The ICT infrastructure also facilitates seamless interaction and connectivity among homes, office buildings, transportation systems, and urban utilities, simplifying daily urban tasks for residents. The current scenario presents the government with significant potential to craft a forward-looking municipality capable of becoming a growth catalyst by attracting talent and investments in a globally competitive environment. The proposed measures aimed at enhancing the ICT infrastructure are detailed in the table below:

Table 24: Information Communication Technology (ICT)

Challenge	Location	Objective	Mitigation/Strategies	Duration	Actors
Lack of ICT Master Plan	❖ Municipality	 To promote ICT skills To offer a better quality of life for the residents while being more sustainable and cost efficient 	❖ Preparation of the ICT Master Plan	Short term	 Government of Makueni County Municipal Board Development Partners
Inadequate ICT Infrastructure	❖ Municipality	❖ To promote ICT skills among residents	 Establishment of community empowerment centres with fully equipped ICT facilities 	Short- medium- long term	 Government of Makueni County Municipal Board Development Partners
Inadequate communication infrastructure such as fibre optic cable coverage,	Municipality	To enhance communication network	 Installation of fiber optic cable and communication masts 	Short- medium- long term	 ❖ Government of Makueni County ❖ Municipal Board ❖ Telecommunication Service Providers

Challenge	Location	Objective	Mitigation/Strategies	Duration	Actors
communication					❖ Private Investors
masts					❖ Development
					Partners
Ineffective management of infrastructure utilities	I I I I	❖ To improve the	❖ Deploy IoT (Internet	Short-	❖ Government of
		efficiency and	of Things) sensors to	medium-	Makueni County ❖ Municipal Board
		sustainability of	monitor and manage	long term	Municipal Board
		managing	public critical		
		various types of	infrastructure, such as		
		infrastructure,	water reticulation		
		such as	systems, waste		
		transportation	management, and		
		networks,	street lighting.		
		utilities,	❖ Implement a		
		buildings.	computerized		
			maintenance		
			management system		
			(CMMS) to		
			streamline		
			maintenance		
			operations for roads,		

Challenge	Location	Objective	Mitigation/Strategies	Duration	Actors
In amounted a system	№ Mynicinality	↑ To cofeeward	buildings, and utilities.	Chout	♣ Covernment of
Increased cyber security and data manipulation	* Municipality	digital information, networks, and systems from various forms of threats, breaches, and unauthorized access	 Establish robust cybersecurity measures to protect sensitive citizen data and critical infrastructure. Develop a data protection framework that cascades the national cyber security initiatives in compliance with privacy regulations. Educate businesses and individuals about data privacy best practices 	Short- medium- long term	 ❖ Government of Makueni County ❖ Municipal Board

Challenge	Location	Objective	Mitigation/Strategies	Duration	Actors
Low digital infrastructure development	* Municipality	To create and enhance the technological foundation and capabilities necessary to support the digital economy and society	❖ Invest in a unified digital infrastructure, such as high-speed broadband access, public Wi-Fi infrastructure. The entire ICT architecture to ride on existing Government allowed Cloud Services Platforms, to ensure that residents and businesses have reliable and fast internet connectivity and public services.	Short-medium-long term	❖ Government of Makueni County

6.3.6 Community facilities

Community facilities are pivotal in shaping dynamic neighbourhoods. They establish a sense of identity and offer spaces for social interaction, playing a crucial role in fostering vibrant communities. These facilities are integral to the health and vitality of the community, serving as shared spaces that emphasize inclusivity. Through their focus on inclusiveness, they nurture a spirit of unity and well-being among the residents they serve. The table below shows strategies proposed towards ensuring that the community facilities are adequate and functional to cater for the area residents:

Table 25: Community facilities

Challenge	Location	Objective	Mitigation/Strategies	Duration	Actors
Inadequate facilities for meetings and social gatherings	❖ All the urban centers	To enhance accessibility to social gathering facilities	Establishment of social halls	❖ Short term	❖ Government of Makueni County❖ Municipal Board❖ Development Partners
Inadequate recreational parks	 Emali Sultan- Hamud Matiliku Kasikeu Market centres 	To enhance accessibility to recreational parks	Establishment of Functional Recreational and green Parks	Short to medium term	 Government of Makueni County Municipal Board Development Partners

Challenge	Location	Objective	Mitigation/Strategies	Duration	Actors
Lack of requisite infrastructure to an existing stadium	❖ Sultan Hamud Town	To enhance its functionality, safety, and overall user experience.	Provision of adequate requisite infrastructure on the existing stadium such as seating areas, playing field, stadium lighting and parking lots among other facilities.	❖ Short term	 ❖ Government of Makueni County ❖ Municipal Board ❖ Development Partners
Lack of a mini- stadium	❖ Municipality	❖ To enhance accessibility to mini-stadiums	Stablishment of mini-stadium with requisite infrastructure at each ward	❖ Medium- long term	 Government of Makueni County Municipal Board Development Partners
Lack of playgrounds	One in each location in the municipality	To enhance accessibility to playgrounds	Establishment of community playgrounds	❖ Medium- long term	 Government of Makueni County Municipal Board Development Partners
Enhancement of the existing	Municipality	To increase the number of	Enhancement of the existing RehabilitationCentre & children's	Short - Medium - Long term	❖ Government of Makueni County❖ Municipal Board

Challenge	Location	Objective	Mitigation/Strategies	Duration	Actors
rehabilitation centre and a children's home Lack of community	❖ Municipality	rehabilitated residents * To empower	home at Emali-Mulala ward * Establishment of the	❖ Short –	Development Partners * Government of
empowerment centres		and improve the well-being of individuals and communities by providing them with resources, support, and opportunities for personal and collective growth.	empowerment centres with library, ICT hub and innovation hub at Emali, Sultan Hamud, Kasikeu and Matiliku	medium term	Makueni County Municipal Board Development Partners

Challenge	Location	Objective	Mitigation/Strategies	Duration	Actors
Inadequate cemeteries Lack of	 Municipality Emali 	 ❖ To establish a cemetery ❖ To undertake feasibility study for establishment of cemetery ❖ To establish 	 ❖ Acquisition of land for cemetery at Matiliku, sultan – Hamud and Emali urban centre ❖ Establish fully 	❖ Medium term ❖ Short term	 ❖ Government of Makueni County ❖ Municipal Board ❖ Development Partners
municipality offices	• Sultan- Hamud	offices for easier access to services	functional municipality offices		 Government of Makueni County Municipal Board Development Partners
Lack of cultural/heritage centre	Municipality	 To preserve culture To provide opportunities for residents to enrich the society by promoting the 	 Establishment of a fully functional cultural heritage centre at Emali and Kasikeu urban centres. Organize annual cultural festivals. 	❖ Short term	Municipal BoardDevelopmentPartners

Challenge	Location	Objective	Mitigation/Strategies	Duration	Actors
		arts, history, religion and heritage of diverse cultures	 Support community driven cultural centres and events. Support bi-annual investors forum to lobby resources for the development of cultural and tourism investments. 		
Lack of fire station and sub-station	Municipality	To provide essential fire protection and emergency response services to a community.	 Establishment of fully functional fire station at Emali and Sultan-Hamud Towns Establishment of the fire-sub-station at Kasikeu and Matiliku urban centres 	Short – medium term	 Government of Makueni County Municipal Board Development Partners

6.4 Water Supply Improvement Strategies

Enhancing water efficiency in the project area serves to mitigate water scarcity and optimize the potential of the existing water infrastructure. This endeavor not only allocates water for alternative purposes but also curbs environmental deterioration. The pursuit of water efficiency aligns with the area's developmental objectives, particularly for areas grappling with limited water resources or inadequate funding for water-related initiatives. The strategies outlined in table below on the following page address both present and expected fluctuations in water quality and availability. The primary emphasis lies on bolstering water supply and optimizing water catchment.

Table 26: Water Supply Improvement Strategies

Challenges	Location	Objectives	Mitigation/ Strategies	Duration	Actors
Inadequate	Municip	❖ To enhance	❖ Undertake an inventory of all	Short –	❖ Governme
supply of	ality	water supply	potential water sources within the	medium-	nt of
water		within the	municipality to enhance water resource management and planning.	long term	Makueni
		municipality	Rehabilitate water pans and earth		County
			dams.		Municipal
			 Continuously maintain the boreholes to ensure water supply efficiency. 		Board
			❖ Desilt existing dams and rehabilitate		Private
			existing boreholes.		developers
			Construct adequate earth dams and sand dams.		❖ Communit
			❖ Encourage rainwater harvesting at		y groups
			homes.		❖ NGOs

Challenges	Location	Objectives	Mitigation/ Strategies	Duration	Actors
			 Increase piped water connections to homes within the municipality. Repair and maintain the water circulation network to reduce the average distance to water points from 8 km to 3 km. Promote water harvesting, aiming to increase the volume harvested to over 73 million m3 per year. Promote water re-use and recycling, particularly in urban areas. Expand water connectivity to municipality residents by extending the distribution coverage of the Kitheini and Mwangini Water projects. Install a pump in the Kathikwani boreholes to enhance water supply. Construct water tanks at Muuni Hill for distributing water from the Muuni sump and pipeline distribution. Regulate and control borehole development - Borehole drilling to be regulated -200m in the rural areas & 250M depth in urban areas. 		

governance within the Municipality Solution * Establishment of the government water service provider Makueni County * Municipal	Challenges	Location	Objectives	Mitigation/ Strategies	Duration	Actors
❖ Communit		❖ Municipality	To improve urban and water governance within the	 Construct a mega water source along Muoni River. Utilize solar energy to power the Kyumbe water project. Build water infrastructure along Muooni River. Test pump Ndunguni Primary School BH and distribute water to the community. Rehabilitate Kwa Ndumbi BH. Rehabilitate Kwa Ngilu Water project Promote sustainable water management within the community Establishment of the government 	term	nt of Makueni County Municipal Board

Challenges	Location	Objectives	Mitigation/ Strategies	Duration	Actors
Contaminati on of water; heavy reliance on unimproved water sources	❖ Municipality	 Ensure access to clean and quality water 	 Treatment of water at source before distribution Testing to determine quality of water Protect all water towers through developing water resource governance and management regulations and enforcement policy. 		 ❖ Governme nt of Makueni County ❖ Municipal Board ❖ Private developers ❖ Communit
Lack of a we	*	*	*		y groups

6.5 Environmental Conservation Strategies

The purpose of this strategy is to mitigate the negative effects of human and natural activities on the environment. It aims to enhance the visual appeal of urban areas, establish diverse recreational spaces, wetlands, and riverine areas, and limit human activities in the municipality susceptible to disasters.

Table 27: Environmental Conservation strategies

Challenges	Location	Objectives	Mitigation/ Strategies	Duration	Actors
Climate	Municipality	❖ To reduce emissions,	Develop a municipal climate	Short	Municipal
Change		adapt to climate	change action plan	term	Board
		change impacts,			❖ Government
		improve			of Makueni
		sustainability, and			county
		enhance the overall			
		well-being and			
		resilience of the			
		community in the face			
		of climate change			
		challenges.			
		❖ To ensure the long-	 Preparation of Participatory 		
		term ecological	Forest/hills management plan		
		sustainability of the			

Challenges	Location	Objectives	Mitigation/ Strategies	Duration	Actors
		forest ecosystem by	to control and manage the		
		carefully managing	existing forest/hills		
		timber, non-timber			
		forest products, and			
		wildlife resources.			
Climate	Municipality	❖ To enhance	 Development of municipality 	Short –	o Government
Change		climate change	program that targets	medium	of Makueni
		resilience	community benefits from	term	county
			carbon		o NEMA
			credit facilities		o KFS
			 Entrenchment of a tree 		o Municipal
			planting and tree growing		Board
			mandatory requirement for		
			all		
			public infrastructure tenders		
			within the municipality		
			❖ Development of a		
			requirement / by law for		
			mandatory planting and		
			sustaining		

Challenges	Location	Objectives	Mitigation/ Strategies	Duration	Actors
			growth of trees in business		
			fronts in all urban centres		
			and market centers within the		
			municipality (One Plot/ Shop		
			One tree policy)		
			❖ Reforestation and		
			Afforestation of public		
			spaces within Emali – Sultan		
			Hamud Municipality		
			 The hills of Muuni, Maatha, 		
			Kathuma, Kyemundu, Masue		
			and KwaKamba;		
			 Alongside the Road stretch 		
			from Sultan-Hamud to Simba		
			 Alongside the Road stretch 		
			from Emali to Matiliku		
			 Alongside the Road stretch 		
			from KwaSomba to Mbenuu		

Challenges	Location	Objectives	Mitigation/ Strategies Du	uration	Actors
			- Alongoide the Dood stretch		
			o Alongside the Road stretch		
			from KwaMumbe to		
			Kikumini		
			❖ Sensitizing farmers on		
			agroforestry, afforestation		
			and re-afforestation to		
			achieve 10% forest cover		
			❖ Conducting impact		
			assessments and audits on		
			ongoing projects		
			 Plant trees and restore forests 		
			to absorb carbon dioxide		
			from the atmosphere		
			❖ Establishment of tree		
			nurseries in each sub-		
			location within the		
			municipality		
			Setting a municipal tree		
			planting day where		

everybody will be required to plant the trees To promote adaptation climate change and the importance of mitigation efforts. Implement green building codes and standards that promote energy-efficient and sustainable construction practices Promote use of green energy i.e., wind, solar and biogas Encourage appropriate house designs	Challenges	Location	Objectives	Mitigation/ Strategies	Duration	Actors
			adaptation	 ❖ Raise awareness about climate change and the importance of mitigation efforts. ❖ Implement green building codes and standards that promote energy-efficient and sustainable construction practices ❖ Promote use of green energy i.e., wind, solar and biogas ❖ Encourage appropriate 		

Challenges	Location	Objectives	Mitigation/ Strategies	Duration	Actors
Lack of an environmental management plan	Municipality	To establish guidelines in environment management and governance	 Develop a municipal environmental management plan Preparation of the environmental impact assessment and audits on all the projects. 	Short- term	 Municipal Board Government of Makueni county Development partners
Forest	Municipality	❖ To promote	❖ Preparation of the forest	Medium-	❖ Government
degradation		growth of forest	management plan which	term	of Makueni
and		and reduce	provides a structured and		county
encroachment		encroachment	sustainable approach to the		❖ KFS
		promotion of ecotourism	management of forest		Municipal
			resources		Board
			Establish and maintain		
			protected areas and		
			reserves with clearly		
			defined boundaries to		
			prevent encroachment and		
			degradation.		

Challenges	Location	Objectives	Mitigation/ Strategies	Duration	Actors
			Supply of drought resistant		
			tree seedlings to farmers in		
			the municipality.		
			❖ Diversifying forest uses		
			and benefits		
			❖ Promote eco-tourism		
			❖ Protection of gazetted		
			forests		
			❖ Promotion of pilgrimage		
			tourism by mapping the		
			available shrines within the		
			municipality, with special		
			consideration given to the		
			Mulala area.		
			❖ Promoting forest and land		
			restoration management in		
			the municipality		
			Sensitize and create		
			awareness among the		
			residents about the		
			residents about the		

Challenges	Location	Objectives	Mitigation/ Strategies	Duration	Actors
			importance of forest preservation and conservation		
Community	Municipality	❖ To enhance	❖ Establish wildlife-based	Medium-	❖ KWS
based wildlife		community-based	community enterprises	long term	❖ Government
conservation		wildlife	Establish animal safari		of Makueni
		conservation and	walks and orphanages		county
		management			Municipal
					Board
Riparian	* Rivers and	❖ To enhance	❖ Preserving and conserving	Medium-	❖ Government
degradation	streams	riparian	the riparian reserve by	term	of Makueni
and	Kwa Masue,	conservation	planting of the appropriate		county
encroachment	Barazani and		trees		Municipal
	Mbitini areas		❖ Development of the		Board
			riparian reserve policy		❖ NEMA
			 Controlled sand harvesting 		
			 Restrict development along 		
			wetlands		
			❖ Protection of biodiversity		
			on riparian areas		

Emali-Sultan Hamud Municipal Integrated Development Plan (2023-2027)

Challenges	Location	Objectives	Mitigation/ Strategies	Duration	Actors
Soil erosion	Hilly areas	❖ To control soil	❖ Afforestation along the	Short-	Government
	Grasslands	erosion	slopes	medium -	of Makueni
	❖ Bushlands		❖ Construction of gabions to	long term	county
			control gully erosion		Municipal
			❖ Terracing along steep		Board
			slopes		* Residents
			Encourage agroforestry		

6.6 Waste management strategies

The municipality is characterized by poor solid and liquid waste management making the residents' living conditions challenging and posing environmental risks. To address this issue, a comprehensive waste management strategy should be implemented.

Table 28: Waste management strategies

Challenges	Location	Objectives	Mitigation/ Strategies	Duration	Actors
Lack of solid	Municipality	❖ To enhance	❖ Develop a solid waste	Short-	Municipal
waste		efficient solid	management policy	term	Board
management		waste			❖ Government
policy		management			of Makueni
		within Emali			county
		municipality			
Poor solid	Municipality	❖ To promote a		Short-	❖ Municipal
management		clean and healthy	 Encourage waste separation 	term	Board
systems		environment	as source		
			Sensitizing the public on		
			the non-littering policy		
			❖ Providing appropriate		
			waste collection bins		
			 Privatizing waste collection 		
			to increase efficiency		

Challenges	Location	Objectives	Mitigation/ Strategies	Duration	Actors
			 Waste-to-Energy Initiatives Explore the possibility of waste-to-energy projects, which can help convert waste into energy while reducing the volume of solid waste. Implement technologies that can harness energy from waste without causing harm to the environment. 		
Lack of proper management of E-waste	❖ Municipality	❖ To promote a clean and healthy environment	 Set up dedicated collection centers or bins strategically located throughout the municipality where residents can deposit their old electronic devices. Collaborate with local businesses, schools, and 		Municipal BoardResidents

Challenges	Location	Objectives	Mitigation/ Strategies Duration Actors
			community organizations to
			host collection events
			❖ Provide incentives such as
			tax breaks or discounts for
			businesses or individuals
			who recycle their electronic
			devices through approved
			channels.
			❖ Encourage the
			refurbishment and reuse of
			functional electronic
			devices through donation
			programs or partnerships
			with local charities.
			❖ Establish repair cafes or
			workshops where residents
			can get assistance in fixing
			and extending the lifespan
			of their electronic devices.

Challenges	Location	Objectives	Mitigation/ Strategies	Duration Actors
Lack of solid	❖ Emali	❖ To increase	 Installing collection bins at 	Short
waste	township	accessibility to	convenient locations within	term Board
collection	❖ Sultan Hamud	waste collection	the urban centres	Government
points	Kasikeu	points	❖ Acquisition of skips and	of Makueni
	❖ Matiliku		skip loaders for easier waste	county
	❖ Market		management	❖ Development
	Centers			partners
T 1 0	A 16 11 11	A TT	A G 1 1 1 1 1 1 1 1 1 1 1 1 1 1 1 1 1 1	
Lack of	Municipality	❖ To promote a	❖ Color-coded Bins:	Short
proper		clean and healthy	Implement a system of	term Board
management		environment	color-coded bins for	❖ Health
of medical			different types of medical	facilities
waste			waste. For example, use	
			different colors for	
			infectious waste, sharps,	
			pharmaceutical waste, and	
			general medical waste.	
			❖ Training: Provide training	
			to healthcare staff, waste	
			handlers, and the general	

Challenges	Location	Objectives	Mitigation/ Strategies	Duration Actors
			public on proper segregation technique Proximity to Generation Points: Place collection containers close to areas where medical waste is generated to encourage proper disposal Incineration: Consider using incineration for certain types of medical waste, ensuring compliance with environmental regulations.	
Lack of a solid waste landfill site	 Municipality 	To enhance efficient solid waste	 Establishment of the sanitary land fill and recycling plant 	Medium- long term of Makueni county
		management within Emali municipality	 Undertake feasibility to determine the suitable 	MunicipalBoard

Challenges	Location	Objectives	Mitigation/ Strategies	Duration	Actors
Lack of a decentralized faecal facility (DTF)	❖ Sultan – Hamud	To enhance efficient solid waste management within Emali	location for sanitary landfill Conducting an environmental impact assessment Land acquisition for a sanitary land fill Fencing and construction of landfill Auditing and monitoring Establishment of Decentralized Faecal Facility (DTF)	Short * Term	Government of Makueni county Municipal Board
		municipality		*	Development partners

Challenges	Location	Objectives	Mitigation/ Strategies	Duration	Actors
Lack of waste	 Municipality 	❖ To effectively and	❖ Establishment of a fully	Medium-	❖ Government
water and		safely collect,	functional sewer	long term	of Makueni
sewage		transport, treat,	reticulation system and a		county
treatment		and dispose of	treatment site		Municipal
network		wastewater and	o Construction and		Board
		sewage generated	expansion of sewage		Development
		by homes,	collection and treatment		partners
		businesses, and	facilities		
		industries.	o Mapping of sewerage		
			system for proper		
			management of the		
			system		
Lack of	Municipality	*	❖ Establish a system to	Medium	❖ Government
monitoring			monitor the effectiveness of		of Makueni
and			waste management		county
evaluation			initiatives.		Municipal
			❖ Conduct regular		Board
			evaluations to identify areas		
			for improvement and adjust		
			strategies accordingly.		

6.7 Disaster Management Strategies

Implementing effective disaster management strategies in a municipality is imperative due to the unpredictable nature of natural and man-made disasters. Such strategies are essential for safeguarding lives, minimizing property damage, and maintaining societal functionality during and after emergencies. By identifying potential hazards and vulnerabilities through rigorous planning, a municipality can enhance its preparedness and response capabilities. Adequate disaster management strategies not only protect citizens but also contribute to the overall resilience and sustainability of the community. Timely and well-coordinated responses mitigate the impact of disasters, ensuring a more rapid recovery and reducing the strain on emergency services and resources. In essence, the development and implementation of robust disaster management strategies are pivotal for fostering a safer, more secure, and resilient municipality in the face of unforeseen challenges. The table below illustrates the disaster management strategies:

Table 29: Disaster Management strategies

Challenges	Location	Objectives	Mitigation/ Strategies	Duration	Actors
Lack of a	Municipality	❖ To establish a	❖ Development of a disaster	Medium-	o Government
disaster		structured and	management policy	term	of Makueni
management		comprehensive	framework		county
policy		approach to			o Municipal
framework		effectively			Board
		prevent, mitigate,			
		prepare for,			
		respond to, and			

Challenges	Location	Objectives	Mitigation/ Strategies 1	Duration Actors
		recover from		
		disasters		
Lack of a	Municipality	❖ To enhance risk	❖ Establishment of disaster I	Medium- o Government
disaster		reduction	management center in t	term of Makueni
management		measures and	Emali town	county
centre		preparedness to		o Municipal
		disasters		Board
Lack of risk	Municipality	❖ To enhance the	❖ Identify the type of Hazards \square	Short o Government
assessment		community's	that are likely to occur in t	term of Makueni
and planning		overall resilience	the municipality, such as	county
		and ability to	floods and pandemics.	o Municipal
		effectively	❖ Conduct a comprehensive	Board
		respond to,	assessment of community	
		recover from, and	vulnerability, taking into	
		mitigate the	account factors such as	
		impact of disasters	population density,	
		-	infrastructure resilience,	
			and economic activities.	
			❖ Develop detailed maps	
			pinpointing high-risk zones	

Challenges	Location	Objectives	Mitigation/ Strategies	Duration	Actors
			and critical infrastructure, enhancing the visualization		
			of potential threats to the municipality.		
Lack of Early	Municipality	❖ To create a safer	❖ Establish a robust early	Short	o Government
Warning		and more resilient	warning systems to provide	term	of Makueni
Systems:		environment for	timely information to		county
		its residents,	residents and the		 Municipal
		reduce the impact	municipality. These		Board
		of disasters, and	systems should include		
		improve overall	mechanisms for monitoring		
		disaster response	weather conditions and		
		and recovery	other potential hazards		
		efforts.	Establish an effective		
			communication channels to		
			ensure that warnings reach		
			the community promptly.		
			❖ Foster community		
			awareness and education		
			programs to inform		

Challenges	Location	Objectives	Mitigation/ Strategies	Duration	Actors
			residents about potential hazards and the necessary preparedness measures Allocate resources strategically, considering potential disaster scenarios. Maintain stockpiles of essential supplies, including food, water, medical supplies, and emergency equipment		
Lack of disaster management centre	Municipality	To address and mitigate the various challenges and risks associated with disasters effectively	 Establishment of disaster management centre at Sultan-Hamud and Matiliku urban centres 	Medium- term	Government of Makueni countyMunicipal Board

Challenges	Location	Objectives	Mitigation/ Strategies	Duration Actors
Frequent	✓ Municipality	❖ To mitigate	❖ Rehabilitate dams and	Short- o Government
droughts		effects of drought	water pans to promote	medium of Makueni
		in the	small-scale irrigation	to long county
		municipality	❖ Sensitization on growing	term o Municipal
			drought resistant crops	Board
			❖ Prioritizing rainwater	o NGOs
			harvesting	o Residents
Flooding	✓ Sultan	❖ To mitigate the	❖ Establishment of a proper	Short- o Government
	Hamud	flooding in the	storm water management	medium of Makueni
	Town,	municipality	infrastructure at Sultan	to long county
	Mbitini and		Hamud Town	term o Municipal
	Mutiswa and		 Construction gabions and 	Board
	Kwa Ngesu		flood control infrastructure	o NGOs
			at Mbitini and Mutiswa	
			areas	
			❖ Integration of green	
			infrastructure solutions,	
			like urban greening and	
			permeable surfaces, to	

Challenges	Location	Objectives	Mitigation/ Strategies	Duration	Actors
			manage storm water, reduce flood risk, and		
			improve overall urban resilience.		
Fire	Municipality	❖ To reduce the risk	 Establishment and 	Short	o Municipal
		of fires and	equipping of a fire	term	Board
		minimize their	station/emergency		o Governmer
		potential impact	response units at Emali and		of Makuer
		on life, property,	Sultan-Hamud Towns.		county
		and the			
		environment			
Increased	✓ Emali Town	❖ To create a safer	❖ Widening and maintaining	Medium-	o KeNHA
accidents	✓ Sultan –	environment for	the road to accommodate	long term	o Governmer
along	Hamud	all road users,	increasing traffic.		of Makuer
Mombasa		reduce the number	❖ Installing traffic signs,		county
road		of accidents, and	signals, and speed limits to		o Municipal
		prevent the	guide drivers		Board
		associated human	Creating designated lanes		o Residents
		and economic	for different types of		
		costs.	vehicles (e.g., separate		

Challenges	Location	Objectives	Mitigation/ Strategies	Duration	Actors
			lanes for cars, buses, and trucks). Launching public awareness campaigns on road safety, targeting both drivers and pedestrians. Establishing well-equipped and accessible emergency services for accident victims.		
Frequent sand floods	Municipality - Mbitini Ward (Kwa Mutisya)	*	 Educate local communities about the consequences of sand floods and the importance of sustainable land management. Use techniques such as terracing, and cover cropping to stabilize loose soil and prevent erosion. 	Short- medium to long term	 Government of Makueni county Municipal Board Residents Farmers

Challenges	Location	Objectives	Mitigation/ Strategies	Duration	Actors
			Employ soil conservation		
			practices, including no-till		
			farming to minimize soil		
			disturbance and prevent		
			sand drift.		

6.8 Housing Improvement Strategies

Providing sufficient, high-quality, and affordable housing can mitigate the growth of slums and informal settlements and mitigate potential social unrest resulting from the deprivation and frustration experienced by individuals living in substandard housing areas.

Table 30: Housing Improvement Strategies

Challenges	Location	Objectives	Mitigation/ Strategies	Duration Actors
Lack of housing	Municipality	❖ To guide and	❖ Domesticating the	Short-
policy		govern housing	national housing	term Board
		development	policy to housing	
			policies within Emali	
			Municipality	

Challenges	Location	Objectives	Mitigation/ Strategies	Duration Actors
Lack of affordable housing scheme	❖ Municipality	❖ To improve shelter conditions	 Developing low-cost housing units Tax relief on construction materials 	Long- term Sovernment Government of Makueni county Private investors
Unfriendly building designs for people living with disability and the elderly	 Emali township Sultan Hamud Market places 	To promote friendly designs to buildings and homes	Enforcing building designs and building codes friendly to people living with disability and the elderly	Short- term of Makueni county Municipal Board Development Partners
Poor levels of infrastructure	❖ Municipality	To improve infrastructure and services within Emali	Providing site and service schemes to undeveloped land, such as improving roads, water	Long- term Solution Government of Makueni county Municipal Board

Challenges	Location	Objectives	Mitigation/ Strategies	Duration	Actors
		Sultan Hamud	provision and		Development
		Municipality	connection to water		Partners
			and sewerage system		
			Development and		
			enhancement of		
			requisite housing and		
			infrastructure to		
			promote urbanization		

6.9 Urban Planning and Development Control

Urban planning is the process of organizing and structuring the physical design and growth of cities, towns, and urban areas. It encompasses decision-making and the implementation of strategies aimed at fostering sustainable development, optimal use of land, and the overall welfare of urban communities. Development control refers to the regulatory measures and processes implemented by authorities to manage and guide the physical development of land and buildings within an area. It involves controlling and monitoring construction activities, land use changes, and building designs to ensure compliance with zoning regulations, building codes, and planning policies.

Table 31: Urban Planning and Development Strategies

Challenges	Location	Objectives	Mitigation/ Strategies	Duration Actors
Lack of a municipality development control policy	Municipality	❖ To govern and guide the development of urban centers	 Prepare a municipal development control policy 	Short- Municipal Board term
Lack of municipal spatial plan	 Municipality Urban centres local physcal and land use development plans 	❖ To provide a framework for guiding the spatial development and land use within Emali municipality	Prepare a comprehensive municipal spatial plan	Short- term
		To provide a framework for guiding the spatial development and land use within urban centers	Reviewing and updating existing local urban land use plans	Short- term

Challenges	Location	Objectives	Mitigation/ Strategies	Duration Actors
Low land use plans implementation processes	 Emali town Sultan Hamud town Matiliku urban centre Kasikeu urban centre 	❖ To achieve effective implementation of the land use plans	 Establish a comprehensive implementation framework Establishment of intersectoral implementation 	Medium- term of Makueni County Municipal Board Development partners
			committee	* Residents
Emergence of informal settlements	 Sultan-Hamud Emali Matiliku Kasikeu 	To promote coordinated development and enhance tenure security	 Map all the informal settlements in the urban centres Planning and surveying of the informal settlements to enhance tenure security 	Short- term Board

Challenges	Location	Objectives	Mitigation/ Strategies	Duration	Actors
Lack of a	Municipality	❖ Achieve effective	❖ Establishment of a	Short	Municipal
development	• Winnerpanty	implementation of the	development	term	Board
control Unit		formulated plans	control unit	term	❖ Government
control ont		formulated plans			of Makueni
			Recruiting and		
			training of		County
			enforcement		
			personnel		
			❖ Acquisition of		
			adequate patrol		
			vehicles		
Lack of security	Municipality	❖ To increase land	 Adjudicate land and 	Short	❖ Government
of tenure		security of tenure	settlements	term	of Makueni
			❖ Promote surveying		County
			and mapping of		Municipal
			lands		Board
			Land succession		
Land	Municipality	❖ To sustainably	❖ Develop and	Short-	❖ Government
administration	WramespaneyUrban	manage land	implement a land	term	of Makueni
and			information system		County
	centres		imormation system		County
management		municipality			

Challenges	Location	Objectives	Mitigation/ Strategies	Duration	Actors
			 Digitize land records and optimize land-based revenue 		❖ Municipal Board
Lack of	Municipality	* To promote	Undertaking a	Short	Government
municipality		transparency,	public land	term	of Makueni
public land		efficient land	inventory		County
inventory		management, and			Municipal
		responsible urban			Board
		planning			
Lack of a	Municipality	❖ To establish a fair and	Establish the	Short	❖ Government
municipality		equitable system for	municipality land	term	of Makueni
land valuation		assessing the value of	valuation roll		County
roll		all properties within			Municipal
		its jurisdiction			Board

6.9.1 Urban Sprawl and Urban Decay Strategies

Urban sprawl refers to the uncontrolled and unplanned expansion of cities, towns and suburbs across a wide area, resulting in a low-density environment where residential and commercial areas are segregated. This type of development has detrimental effects on the residents of these areas.

Table 32: Urban Sprawl and Urban Decay Strategies

Challenges	Location	Objectives	Mitigation/ Strategies	Duration	Actors
Urban Decay	Urban centres	To enhance urban regeneration	 Formulation of urban renewal programs Landscaping and beautification Providing necessary 	Short- medium- long term	Municipal boardGovernment of MakueniCounty
			infrastructure		
Urban Sprawl	Urban	❖ To enhance	Review of existing	Short term	Municipal board
and Unplanned	centres	order and	integrated plans for		❖ Government of
settlements		accessibility	the municipality		Makueni
					County

6.10 Urban Agriculture Strategy

These are strategies facilitate improvement of agricultural activities within the municipality:

Table 33 Urban Agriculture Strategies

Challenges	Location	Objectives	Mitigation/ Strategies	Duration	Actors
Lack of municipal agriculture policy	Municipality	To foster sustainable agricultural practices within local communities.	 Preparation of the Municipal agriculture policy 	Short term	Municipal Board
Inadequate water supply for small scale farmers	❖ Rural hinterland	* To enhance local agricultural activity	 Promoting small scale irrigation through construction of dams Removing silts from existing earth dams Promotion of the planting of drought-resistant crop varieties, particularly in the lowlands 	Medium- term	❖ Government of Makueni County

Challenges	Location	Objectives	Mitigation/ Strategies	Duration	Actors
Lack of an Aggregation And Industrial	❖ Municipality	To promote economic growth, industrial	 Establishment of the municipality aggregation and 	Long term	Governmentof MakueniCounty
Park		development, and create a conducive environment for businesses to thrive.	industrial park at Emali		Municipal BoardDevelopment partners
Inadequate Abbatoirs	❖ Municpality	* To efficiently and humanely process livestock into meat products for human consumption.	 ❖ Establishment of abbatoirs at SultanHamud, Matiliku and kisikeu 	Medium term	 Government of Makueni County Municipal Board Development partners
Lack of agriculture training centre	Municipality	To promote agriculture production	 Establishment of municipality agriculture training centre at Kasikeu 	Medium- term	Government of Makueni CountyMunicipal Board

Challenges	Location	Objectives	Mitigation/ Strategies	Duration	Actors
					Development partners
Soil Erosion	Municipality rural hinterland	* Enhance crop cultivation	Control of soil erosion to minimize soil loss by planting vegetation, building gabions to control gulley erosion	Medium term	 Government of Makueni County Farmers Municipal Board
Land Subdivision	❖ Municipality	* Minimize reduction of land sizes	 ❖ Control sub-division of land within the highly productive crop agricultural zone of municipality ❖ The minimum subdivision is 1 acre of agricultural land 	Short	❖ Government of Makueni County❖ Municipal Board
to Urban agriculture	Municipality rural hinterland	 Increase economic and agricultural empowerment to farmers 	Sensitizing the farmers on the appropriate livestock breeds	Medium- term	Government of Makueni County

Challenges	Location	Objectives	Mitigation/ Strategies	Duration	Actors
			 Commercialization of agriculture through horticulture and fruits production Promotion of extension services on crops and livestock production Sensitization of the farmers on the agribusiness best practices 		 Municipal Board Development Partners
Poor systems of infrastructure	❖ Municipality	❖ Increase accessibility to farm	* Improving road networks connecting to farms and markets	Short- medium- long term	 Government of Makueni County Municipal Board KeRRA KURA

Challenges	Location	Objectives	Mitigation/ Strategies	Duration	Actors
Uncommercial	❖ Rural	❖ To commercialize	❖ Enhance market	Short-	❖ Government
agricultural	hinterland	agricultural	access to	medium-	of Makueni
activities		products	commodities	long term	County
			produced locally.		Farmers
					Municipal
					Board
health risks and	Municipality	❖ To minimize	 Collaborate with local 	Short-	Municipal
food safety		health risks and	health departments to	medium-	Board
hazards		food safety	identify and mitigate	long term	
		hazards	zoonotic disease		
			risks, including		
			regulating the		
			keeping of animals in		
			urban areas		
			 Establish a system for 		
			regular monitoring		
			and inspection of		
			urban agriculture sites		
			to ensure compliance		

Challenges	Location	Objectives	Mitigation/ Strategies	Duration	Actors
T 66 /			with food safety standards	GI .	
Ineffective utilization of urban waste for agricultural	Municipality	* To efficiently and sustainably utilize urban waste for agricultural purposes within the municipality, promoting resource conservation, reducing waste disposal costs, and increasing local food production.	 Provide training and resources for urban gardening and rooftop farming, utilizing recycled waste as soil and fertilizers. Collaborate with waste management private companies and agricultural enterprises to enhance efficiency and promote innovation. Develop and implement policies 	Short- medium – long term	 ❖ Municipal board ❖ Residents ❖
			that encourage and regulate the use of		

Challenges	Location	Objectives	Mitigation/ Strategies	Duration	Actors
			urban waste for agriculture		
Low production	❖ Urban	To promote the	Organize workshops,	Short-	Municipal
of vegetables	Centres	establishment of	seminars, and	medium –	board
through kitchen		kitchen gardens	awareness campaigns	long term	Residents
gardens		throughout the	to educate residents		*
		municipality to	about the benefits of		
		improve access to	kitchen gardens and		
		fresh and	sustainable gardening		
		nutritious	practices.		
		vegetables.	❖ Provide subsidized or		
			free seeds, seedlings,		
			and compost to		
			encourage residents		
			to start their kitchen		
			gardens.		

6.11 Social Issues and marginalized groups Strategy

This strategy aims to mainstream inclusivity within the municipality promoting equality.

It involves the following

- i. Social inclusion of the youth, persons living with disability and vulnerable groups in decision making processes.
- ii. Programs aimed at empowering and providing support to the elderly, orphaned children, and individuals with disabilities to alleviate their challenges.
- iii. Provision of ramps/inclined planes in entrances and within buildings that are accessed by the public.
- iv. Friendly designs of facilities and utilities used by people living with disability.
- v. Provision of rehabilitation centers
- vi. Promoting local culture by setting up a local cultural center.

Table 34 Social Issues Strategies

Challenges	Location	Objectives	Mitigation/ Strategies	Duration Actors
_				
Poverty	Municipality	* To increase	Implement policies that	Short-
		economic	attract and retain	term of Makueni
		empowerment in	investments in the	County
		the municipality	municipality.	Municipal
		Stimulate	❖ Promote diversification of	Short- Government of
		sustainable	the economy to reduce	term Makueni
		economic	over-dependence on a	County
		growth within	single sector	Municipal
		the Emali		Board
		municipality		Investors

Challenges	Location	Objectives	Mitigation/ Strategies	Duration	Actors
Persons living	Municipality	❖ To enhance	Mandatory participation of	Short-	Municipal
with disability		representation of	representatives of women,	medium-	Board
		community	the elderly and PWDs in all	long term	Government of
		issues in the	municipality decision-		Makueni
		municipality	making processes		County
			❖ Provision of ramps/inclined		Development
			planes in entrances and		partners
			within buildings that are		
			accessed by the public.		
			❖ Friendly designs of		
			facilities and utilities used		
			by people living with		
			disability		
			• equal participation of		
			persons with disability in all		
			decision-making processes		
			through their governing		
			body		

Challenges	Location	Objectives	Mitigation/ Strategies	Duration	Actors
			 Capacity building committees to take care of the interests of the PWDs Inclusion of the physically challenged in decision making organs within Emali and recruitment process Establish a PWD training center in Emali township Set aside net funds and bursaries kitty for the PWDs to deal with the special needs of the group within Emali 		
Low youth empowerment	❖ Municipality	To increase the skills of youth entrepreneurship and enhance their	Empowering youth participation in governance and leadership through capacity building and mentorship.	Short- Medium- long term	❖ Municipal Board

Challenges	Location	Objectives	Mitigation/ Strategies	Duration	Actors
		participation in	❖ Strengthen youth led		
		municipal	movements and networks		
		economic	as well as enhancing access		
		activities and	to information and		
		development.	opportunities.		
			❖ Promote business		
			mentorship Programme and		
			closely monitor adherence		
			of the affirmative action on		
			the 30% procurement		
			opportunities for the youth		
			to enhance their		
			participation in		
			entrepreneurship.		
			Roll out youth employment		
			programme by linking		
			youths to the various		
			sectors such as agriculture,		
			roads and infrastructure,		
			service and ICT industry.		

Challenges	Location	Objectives	Mitigation/ Strategies	Duration	Actors
			Combat drug and substance abuse by aggressive youth mentorship programmes and policing with relevant authorities.		
Lack of a databases for	Municipality	To address specific social,	Establishment of the municipality database for	Short	MunicipalBoard
the people		economic, and	the people living with		❖ Government
living with		healthcare needs	disability and the socially		of Makueni
database and		of these	marginalized groups.		County
the marginalized		populations while promoting			
groups		inclusivity and			
		equitable access to resources and			
		opportunities			
Increased	Municipality	❖ To implement	Establish early intervention	Short-	Municipal
drug and	• winnerparity	comprehensive	programs that identify and	medium-	Board
substance use		strategies aimed	address risk factors for drug	long term	Doma
		at reducing the	use in young individuals	Tong tonn	

Challenges	Location	Objectives	Mitigation/ Strategies	Duration Actors
Challenges	Location	increased prevalence of drug and substance use among the youth, with a focus on prevention, education, and support	 ❖ Create community-based programs that engage youths in positive activities, such as sports, arts, and volunteer work, to reduce boredom and idle time. ❖ Expand access to affordable and effective treatment and rehabilitation services for individuals struggling with substance abuse ❖ Foster collaboration between government agencies, schools, healthcare providers, community organizations, 	Duration
			, ·	

Challenges	Location	Objectives	Mitigation/ Strategies	Duration	Actors
Increased commercial workers	❖ Emali Town ❖ Sultan- Hamud Town	❖ To promote entrepreneurship skills	 ❖ Facilitate the growth of small businesses and startups in different sectors. ❖ Provide financial incentives, mentoring programs, and infrastructure support for entrepreneurs ❖ Design urban areas with mixed-use zoning to promote a balance of residential and commercial spaces. 	Short- medium- long term	❖ Government of Makueni County❖ Municipal Board

6.12 Municipal Revenue Generation Strategy

This strategy identifies various methods of increasing revenue within the municipality

- i. Reliance on local revenue sources such as parking fees and market place fees, land subdivision.
- ii. Computerizing systems of accounting and financial reporting
- iii. Reviewing property tax systems to adopt development rating.
- iv. Supervision of revenue collection
- v. Grants and donor funds and prioritization of resources
- vi. Privatization of services by seeking development partners

The table below explains the proposed revenue generation strategies in details:

Table 35: Revenue Generation Strategies

Challenges	Location	Objectives	Mitigation/Strategies	Duration	Actors	
Tax evasion	❖ Municipality	❖ To enhance tax	❖ Discourage tax	Short-	❖ Government	
- 4 4 4		Enforcement and	evasion by imposing	term	of Makueni	
		Compliance	significant penalties,		County	
		measures	fines, and legal		Municipal	
			consequences on		Board	
			offenders			

Challenges	Location	Objectives	Mitigation/Strategies	Duration	Actors
			 Computerizing systems of accounting and financial reporting 		
Limited sources	Municipality	* To improve	❖ To improve financial	Short-	❖ Government
of local revenue		financial	sustainability	term	of Makueni
		sustainability	* Reliance on local		County
			revenue sources such		Municipal
			as parking fees and		Board
			market place fees,		
			land subdivision		
			* Reviewing property		
			tax systems to adopt		
			development rating.		
			❖ Automate land-based		
			revenue sources		
			Enhance revenue		
			forecasting and		
			targeting		

Challenges	Location	Objectives	Mitigation/Strategies	Duration	Actors
			❖ Enhance own source revenue		
Poor financial	Municipality	To Improve	❖ Develop a municipal	Short-	❖ Government
management		governance and	financial	term	of Makueni
		transparency in	management system		County
		collection and	❖ Auditing municipal		Municipal
		management of	finances to ensure		Board
		local revenue	accountability and		
			transparency		
			❖ Computerizing		
			systems of		
			accounting and		
			financial reporting		
			❖ Automating revenue		
			collection		
Weak tax	Municipality	❖ To strengthen	❖ Strengthening tax	Long-	❖ Government
administration		revenue	administration to	term	of Makueni
systems		mobilization	minimize revenue		County
		capacity	leakages		

Emali-Sultan Hamud Municipal Integrated Development Plan (2023-2027)

Challenges	Location	Objectives	Mitigation/Strategies	Duration	Actors
			❖ Broaden own source		Municipal
			revenue streams by		Board
			expanding the		
			taxpayer base		

6.13 Municipal governance and strategic direction

This section outlines the vision and mission statements of Emali-Sultan Hamud municipality. The successful execution of the comprehensive urban development plan will be integrated into the existing institutions already identified, necessitating effective leadership and coordination.

6.13.1 Vision Statement

A sustainable, economically resilient and Green Municipality with a high quality of life

6.13.2 Mission Statement

To improve the livelihoods of each household through integration of technology, socio-economic development and nature-based solutions for inclusive, effective and efficient service delivery

6.13.3 Core Values

- Citizen focused
- Creativity & Innovativeness
- Transparency and Accountability
- Teamwork
- Integrity
- Efficiency

6.13.4 Municipal Governance and Management

The municipality of Emali-Sultan Hamud lacks a proper governance structure, which hinders its effective functionality. Although the municipal board has been established, it lacks office spaces, required qualified personnel, and the necessary working equipment, such as computers. Moreover, the municipality has not yet been operationalized, thereby hindering its service delivery to the residents of the municipality. For an effective municipality governance there is need to establish the following:

i. Operationalization of the municipality - This refers to the process of fully setting up and activating the municipality so that it can start delivering services to the community. To achieve this, the remaining tasks that need to be carried out by the municipal board should be officially assigned to them by the county government as stipulated in the Urban Areas

- and Cities Act, 2011 (amended, 2019). This ensures that the municipality has a clear mandate and the authority to act.
- ii. **Office accommodation and facilitation for board** Providing suitable office spaces for the municipal board is crucial. Adequate office facilities create a conducive environment for decision-making, planning, and coordination of activities. Having dedicated spaces for meetings and administrative work enables the board to function efficiently.
- iii. **Recruitment of the qualified staff** Hiring staff members with the necessary qualifications and expertise is essential for effective governance. Qualified personnel can carry out various tasks efficiently, such as managing administrative affairs, providing specialized services, and implementing development projects.
- iv. **Preparation of scheme of services** the scheme of services outlines the roles, responsibilities, and functions of different positions within the municipality. This document will ensure clarity in job descriptions, prevents overlaps in duties, and establish a structured framework for the municipality's operations.
- v. Capacity building of the staff through annual training Regular training sessions for staff members are crucial to enhance their skills and keep them updated with the latest practices and knowledge. Annual training opportunities will enable employees to improve their performance and contribute effectively to the municipality's objectives.
- vi. **Establishment of key offices for management and governance** Setting up key offices within the major towns in the municipality that are dedicated to management and governance functions will ensure that various aspects of the municipality's operations are well-coordinated and devolved to the lowest levels.
- vii. **Establish a digital governance and citizen services** Implement a seamless Digital Government platform to offer online access to public services, including online payment options for revenues, business permits, land records, and public information. Create a citizen portal for residents to access information, report issues, and participate in municipal governance.
- viii. **Establishing service delivery and monitoring systems** Developing systems to monitor service delivery is essential to ensure that the municipality is meeting the needs of its residents. Monitoring mechanisms will allow for the assessment of progress, identification of areas needing improvement, and the overall enhancement of service quality.

- ix. Comprehensive and all-inclusive public participation Achieving comprehensive and all-inclusive public participation is essential for successful municipal governance. This involves actively engaging a wide range of stakeholders, ensuring that their voices are heard, and fostering an inclusive environment for decision-making. To effectively implement this, several important aspects need to be addressed:
 - Stakeholder engagement: Engage not only residents but also businesses, community organizations, civil society groups, and other relevant entities. This broader engagement will capture a diverse array of perspectives and interests.in order to enhance engagement, there is need to:
 - ✓ Develop a mobile application for residents to provide feedback, report issues, and participate in municipality decision-making.
 - ✓ Use social media and other digital platforms to engage with the community and gather input on development projects.
 - Gender sensitivity: Ensure that gender perspectives are considered in decision-making processes. This means understanding and addressing the unique needs and experiences of women, men, and gender-diverse individuals within the community.
 - Inclusion of vulnerable groups: It's crucial to involve vulnerable and
 marginalized groups, such as people with disabilities, ethnic minorities, and lowincome individuals. Including their voices will help prevent exclusion and leads to
 more equitable outcomes.

The strategies are aimed at providing a comprehensive approach to enhance the governance of the municipality. By ensuring its operationalization, providing necessary resources and facilities, recruiting qualified personnel, defining roles and responsibilities, investing in staff development, establishing key management offices, and implementing effective monitoring systems, the municipality can achieve improved service delivery and better meet the needs of its resident.

Table 36: Municipal Governance and Management

Challenges	Location	Objectives	Mitigation/ Strategies	Duration	Actors
Lack of a proper municipal system of governance	* Municipality	To ensure effective and sustainable service delivery within the municipality	 Operationalization of the municipality Capacity build the existing municipal board to oversee all activities and functions within the municipality Creation of municipal organizational structure Establish offices for proper management and governance of the municipality Staff recruitment Preparation of the scheme of services 	Short-term Medium-term	Municipal Board
Lack of established service delivery	Municipality	To enhance efficiency in service delivery to the residents	Developing a monitoring system to monitor service delivery in order to ensure that the municipality is meeting the needs of its residents	Medium- term	Municipal Board

Challenges	Location	Objectives	Mitigation/ Strategies	Duration	Actors
and monitoring systems					
Lack of digital governance and citizen services	❖ Municipality	*	 Establish a digital governance and citizen services Implement a seamless Digital Government platform to provide online access to public services such as online payment options for revenues and services, business permits, land records, and public information. Create a citizen portal for residents to access information, report issues, and participate in municipality governance. 	Short-term	Municipal Board

Challenges	Location	Objectives	Mitigation/ Strategies	Duration	Actors
Inadequate digital skills and workforce development	❖ Municipality	❖ To enhance digital skills and workforce development	 Establish Digital hubs in order to promote digital literacy and provide training programs to enhance the digital skills of the workforce and citizenry Collaborate with local educational institutions to create relevant digital empowerment programs. 	Medium- term	Municipal Board
Comprehensive and all-inclusive public participation	*	❖ To ensure inclusivity in decision-making	Undertake stakeholder engagement by holding workshops, meetings, and barazas with a wide range of stakeholders. Engage not only residents but also businesses, community organizations, civil society groups, and other relevant entities.	Continuous	Municipal Board

Challenges	Location	Objectives	Mitigation/ Strategies	Duration	Actors
			 Ensure that gender perspectives are considered in decision-making processes. It's crucial to involve vulnerable and marginalized groups, such as people with disabilities, ethnic minorities, and low-income individuals Develop a mobile app for residents to provide feedback, report issues, and participate in municipality decision-making. Use social media and other digital platforms to engage with the community and gather input on development projects. 		

7 CHAPTER SEVEN

PRIORITY PROJECTS, CAPITAL INVESTMENT AND INSTITUTIONAL ARRANGEMENT

This chapter presents the priority projects, the capital investment plan and resource framework and the institutional arrangement for realizing this plan

7.1 Prioritized Projects

This section identifies the priority projects, the strategic statements and targets to be met when executing them.

Table 37: Priority Projects

Priority Area	Strategic Statement	Target	
Development of municipal structures for	❖ Operationalization of the	* Review of organization structure.	
governance and management	municipality.	❖ Establish road map for phased transfer of	
		functions.	
		❖ Staff establishment.	
		❖ Job descriptions.	
		 Establish Standard operating procedure. 	
		 Establishment of the relevant directorates. 	
		❖ Development of staffing norms for the	
		board of municipality.	
		Capacity building	
		❖ Recruitment and training of staff.	
		❖ Acquisition of the offices and equipment.	

Priority Area	Strategic Statement	Target	
Preparation of the Municipal Spatial Plan.	❖ Framework to guide	Land use zoning.	
	municipality development.	 Establishment of development guidelines. 	
		* Establishment of economic, environment,	
		agriculture and transportation improvement	
		strategies.	
		❖ Provision of adequate social and physical	
		infrastructure.	
Preparation of the local physical and land	❖ Framework to guide urban	Land use zoning.	
use development plans for the market	development.	 Establishment of development guidelines. 	
centres		* Establishment of economic, environment,	
		agriculture and transportation improvement	
		strategies.	
		❖ Provision of adequate social and physical	
		infrastructure.	
Preparation of a municipal solid waste	❖ Sustainable solid waste	❖ Solid waste collection, transportation and	
management policy	management	disposal strategies	
		❖ Amount and type of solid waste collected	
		Solid waste management mechanisms	
Establish Sustainable solid waste	❖ Sustainable solid waste	Sensitizing the residents on the importance	
management system	management.	of waste re-use and recycling	

Priority Area	Strategic Statement	Target
		 Provision of adequate and well labelled bins
		in the urban centers
		 Acquisition of skips and skip loaders
		Stablishment of solid waste sanitary
		landfill.
		❖ Designation of waste collection sites in
		urban areas.
		❖ Provision of waste collection bins and
		receptacles.
		❖ Establishment of solid waste segregation
		and collection mechanisms.
		Sensitization of the residents on the best
		practices of solid waste management.
Establish recreational facilities and other	❖ Provide a space for leisure,	* Construction of the well planned and
open spaces/ aesthetics within the Emali,	relaxation, and various outdoor	deigned recreational facilities such parks
Sultan Hamud, Kasikeu, Matiliku and	activities for individuals,	and playgrounds.
other urban centres	families, and communities	
Upgrading and opening up of the Emali	Improve accessibility.	Upgrade to bitumen standards.
and Sultan Hamu towns access roads		❖ Opening up of the closed roads
		❖ Construction of pedestrian walkways.

Priority Area	Strategic Statement	Target	
Disaster Management Centre.	To increase level of preparedness	Establish a well-equipped disaster	
	against disasters.	management center.	
Water supply.	❖ To have adequate portable	❖ Proper maintenance of the existing	
	water.	boreholes.	
		* Rehabilitation of water pans and earth dams	
		Establishment of water treatment facility.	
		Increase water supply through:	
		o Mapping all potential water sources	
		within the municipality	
		o Regulating construction of boreholes to	
		avoid over-extraction	
		o Desilting and constructing of more earth	
		dams	
		o Continuously maintenance of the	
		existing boreholes	
		o Sensitizing residents on the importance	
		of water harvesting	
		o Expand water connectivity to	
		municipality residents by extending the	

Priority Area	Strategic Statement	Targe	et
			distribution coverage of the Kitheini and
			Mwangini Water projects.
		0	Install a pump in the Kathikwani
			boreholes to enhance water supply.
		0	Construct water tanks at Muuni Hill for
			distributing water from the Muuni sump
			and pipeline distribution.
		0	Regulate and control borehole
			development.
		0	Construct a mega water source along
			Muoni River.
		0	Utilize solar energy to power the
			Kyumbe water project.
		0	Build water infrastructure along
			Muooni River.
		0	Test pump Ndunguni Primary School
			BH and distribute water to the
			community.
		0	Rehabilitate Kwa Ndumbi BH.
		0	Rehabilitate Kwa Ngilu Water project

Priority Area	Strategic Statement	Target		
Liquid waste management.	Proper liquid waste management.	Establishment of decentralized fecal treatment facility.		
		Increased Sewer reticulation network in the municipality.		
		Construction of modern sewerage treatment facility.		
Adequate and efficient drainage system.	Proper storm water drainage systems within urban areas.	Construction of closed drainage systems within urban areas.		
Creation of Land information system.	Proper and efficient land management system.	Efficient land management and administration.		
Undertaking public land inventory	 To promote transparency, efficient land management, and responsible urban planning 	Identifying mapping and demarcating all the public land within the municipality		
Preparation of Land valuation roll	Plays a significant role in property taxation, urban planning, and various administrative and governance functions	 Preparation of the land valuation containing: Property Information, Assessed value of the property for taxation purposes, 		

Priority Area	Strategic Statement	Target
		Details about the physical characteristics of
		the property, such as the number of
		bedrooms, bathrooms, and other amenities
		Information on recent property sales in the
		area to support market-based valuations
		Public Inspection Period
		Ownership Changes among others
Development of the marginalized group	Promote social equity, informed	Creation of an marginalized group database
database.	policymaking, and targeted	containing a wide range of information and
	development efforts.	data related to specific groups of people
		who are marginalized due to various factors
		such as socioeconomic status, ethnicity,
		gender, disability, or other characteristics.
Beautification of Emali and Sultan	❖ Increase urban aesthetic.	Planting of trees and flowers.
Hamud CBD.		 Proper landscaping.
Installing flood lights within the urban	❖ Enhance security and promote	❖ Installation of adequate flood lights and
centres with priority being in the	economic vibrancy in the area	street lights
following urban centres:		
✓ Emali		
✓ Matiliku Market Centre		

Priority Area	Strategic Statement	Target
✓ Sultan Hamud		
✓ Kwa Kakulu market centre		
✓ Kasikeu		
Regular maintenance through grading	✓ Improve accessibility.	* Regular maintenance of the proposed roads
and gravelling of proposed arterial and Collector roads		 Upgrading to bitumen in the long term
		❖ Establishing pedestrian foot paths along the
		arterial, collector and feeder roads
Opening and establishing of the proposed	✓ Improve accessibility.	 Opening up and gravelling the feeder roads
Feeder roads		in the short term
		❖ Upgrading to bitumen in the long term
		❖ Establishing pedestrian foot paths along the
		feeder roads
Establishment of modern markets within	✓ Conducive environment for	* Construction of the three storey modern
Emali, Sultan-Hamud, Kasikeu and	undertaking business	market
Matiliku urban centres	✓	

Priority Area	Strategic Statement	Target
Establishment of modern bus terminus	✓ Transformation of urban	Construction of bus terminus containing
at Sultan-Hamud, Kasikeu and Matiliku	mobility and accessibility by	physical structures but also utilities like
urban centres	undertaking the construction	lighting, signage, seating, ticketing systems,
	of a state-of-the-art bus	waiting areas, and other facilities that
	terminus that is fully	passengers and staff require
	equipped and operational	
Establishment of adequate parking lots	✓ Addresses the pressing need	Construction of adequate parking lots well
within Emali, Sultan-Hamud, Kasikeu	for organized and accessible	labelled and designed
and Matiliku urban centres	parking facilities in these	
	areas, enhancing	
	convenience for residents	
	and visitors alike.	
Agriculture productivity.	❖ Improve food security.	❖ Construction of dams and water pans for
	❖ Improve revenue from	small scale irrigation.
	agricultural produce.	❖ Sensitizing farmers on the agri-business
		best practices.
		❖ Increased value addition through
		establishment of more agro-based
		industries.

Priority Area	Strategic Statement	Target
Establishment of a stadium within the	❖ Provision of an a venue for	❖ Planning, designing, constructing, and
municipality	sports and entertainment, boost	operating a sports facility within the
	local economy, and enhance the	municipality. This facility is will be
	overall quality of life for	designed to host various sporting events,
	residents	such as football (soccer), baseball,
		basketball, concerts, and other
		entertainment functions.
Preparation of the following by-laws;	❖ Proper management of the	Preparation and enactment of the by-laws.
✓ Solid waste management policy.	municipal sectors.	
✓ Environmental management plan.		
✓ Climate action plan		
✓ Integrated transport management		
policy.		
✓ Urban planning and development		
control policy.		
✓ Urban housing policy.		
✓ Urban disaster management		
policy.		

Priority Area	Strategic Statement	Target
Establish a business incubation center in	✓ To boost economic activity,	* Construction of an incubation business
the Emali and Sultan Hamud Towns	encourage entrepreneurship,	centre containing resources such as physical
	and provide a supportive	workspaces, mentorship, access to funding,
	environment for startups to	networking opportunities, training
	thrive in these specific	programs, and more
	locations.	
	✓ To nurture and accelerate the	
	development of early-stage	
	businesses, increasing their	
	chances of becoming	
	sustainable and profitable	
	enterprises.	
Establishment of an empowerment center	✓ Create a holistic	❖ Establishment of an empowerment center
in Emali and Sultan Hamud, consisting of	environment where	containing the following:
cultural centers, an ICT hub, and a	individuals can gain	❖ Cultural Centers - provide a space for
library, in order to uplift and empower	knowledge, skills, and a	local residents to engage in various cultural
the local communities	strong sense of identity,	activities, such as traditional art, music,
	ultimately leading to	dance, and storytelling
	personal empowerment and	
	community advancement.	

Priority Area	Strategic Statement	Ta	rget
		*	ICT Hub (Information and
			Communication Technology) - provides
			access to computers, internet connectivity,
			and training in various aspects of
			information technology
		*	Library - the community gains access to a
			diverse range of books, magazines, research
			materials, and educational resource.
Digital Governance and Citizen Services:	Empowering Citizens,	*	Implement a seamless Digital Government
	Transforming Governance		platform to provide online access to public
			services such as online payment options for
			revenues and services, business permits,
			land records, and public information.
		*	Create a citizen portal for residents to access
			information, report issues, and participate in
			municipality governance

Priority Area	Strategic Statement	Target
Cybersecurity and Data Protection:	Safeguarding sensitive information,	 Establish robust cybersecurity measures to
	ensuring the privacy of residents	protect sensitive citizen data and critical
	and stakeholders, and protecting	infrastructure.
	critical infrastructure from cyber	❖ Develop a data protection framework that
	threats.	cascades the national cyber security
		initiatives in compliance with privacy
		regulations.
		 Educate businesses and individuals about
		data privacy best practices
Smart Infrastructure Management	To create an interconnected, data-	❖ Deploy IoT (Internet of Things) sensors to
	driven, and responsive	monitor and manage public critical
	infrastructure ecosystem that	infrastructure, such as water reticulation
	enhances the quality of life for our	systems, waste management, and street
	residents, supports economic	lighting.
	growth, reduces environmental	❖ Implement a computerized maintenance
	impact, and ensures the long-term	management system (CMMS) to
	vitality of our community.	streamline maintenance operations for
		roads, buildings, and utilities.

7.2 Capital Investment Plan – Resource Framework

The framework highlights the identified projects aimed at addressing the challenges experienced by the municipality's residents. These projects are intended to be implemented over the next five years. The framework provides specific details, including the cost of each project and its scheduled implementation year.

7.3 Capital Investment Plan

Need for a Capital Investment Plan

The existing infrastructure within Emali-Sultan Hamud municipality includes road networks, electricity supply, institutional infrastructure, social and community facilities may constitute the bear minimum that may be used to put the municipality to initiate the much-needed economic transformation. The CIP will ensure sustainable resource allocations to various sectors within the municipality.

Implementation of the Capital Investment Plan

The Investment Plan Implementation shall:

- i. Guide asset management and financial management within the municipality
- ii. Shall guide the budgeting process for a specific project in the municipality
- iii. Inform planning efforts within the municipality
- iv. Advance the process of acquiring, holding, managing, operating, and disposing of capital assets
- v. Provide detailed description for each project within the municipality

Capital Investment Plan Development

The capital Investment Plan is based on the priorities which support agricultural development in Emali, Promote tourism, sustainable development, Urbanization, profitable trade and commerce. The municipality needs to utilize a comprehensive investment framework to strategically utilize the advantageous geographical position, economic prospects, and growth possibilities within the county. This plan will offer guidance on directing investments towards infrastructure and other assets that enhance social development. The goal is to ensure the efficient and sustainable

utilization of the county's resources, ultimately leading to enhanced well-being for households in Emali.

The proposed strategies and developments were taken through a review and prioritization using the following factors:

- i. Urgency of need
- ii. Significance in achieving strategic goals
- iii. Scope of service
- iv. Financial feasibility
- v. Community priority and impact

The Emali-Sultan Hamud IDeP capital investment plan runs for 5 years (2023 to 2027) has a total expenditure of **8.1526B**

7.3.1 Municipal Governance

Project	Project / Programme	Location	End results	Performance	Propose	ed Target	S			Total
ID				Indicators	2023/	2024/	2025/	2026/	2027/	Budget
					24	25	26	27	28	(ksh)
MG1	Development of	Municipality.	Functional Municipal	No. of	4					10M
	municipal governance		directorates	Directorates						
	structure			fully						
				functional						
MG2	Human resource	Municipality.	Recruited staff	No. of Staff	100%					11M
	capacity building.			Recruited						
			Competent staff	No. of Staff						
				Capacity						
				build						
MG3	Establish	Municipality.	Operational M&E	No.		1				3.5M
	Municipality		system	operational						
	Monitoring and			Monitoring						
	Evaluation system.			and						
				Evaluation						
				system.						
MG4	Office Infrastructure.	Municipality.	Functional office fully	No. of offices						10M
			equipped with	fully						
			furniture, computers,	equipped						
			printers							
MG5	Public Participation	Municipality	People centered	No. of fora		4	10	10	10	20M
			development	held						

Project	Project / Programme	Location	End results	Performance	Proposed Targets					Total
ID				Indicators	2023/	2024/	2025/	2026/	2027/	Budget
					24	25	26	27	28	(ksh)
MG6	Digital Governance	Municipality	Established governance	Enhanced		1				10m
	and Citizen Services		and citizen services	and effective						
				governance						
MG Sub	-Total				•					64.5M

7.3.2 Urban Planning and Development

Project	Project / Programme	Location	End results	Performance	Propose	ed Target		Total		
ID				Indicators	2023/	2024/	2025/	2026/	2027/	Budget (ksh)
					24	25	26	27	28	
UPD1	Development of the	Municipality.	Approved Municipal	No. of	1					15M
	Municipal Spatial		Spatial plan.	Approved						
	Plan.			Municipal						
				Spatial plans						
				developed						
UPD2	Development of Local	Emali,	Approved Local	No. of	2	2				28M
	Physical and Land	Sultan-	Physical and Land Use	Approved						
	Use Development	Hamud,	Development Plans.	Local						
	Plan for major urban	Kaseve		Physical and						
	centres	Matiliku		Land Use						
				Development						

Project	Project / Programme	Location	End results	Performance						Total
ID				Indicators	2023/	2024/	2025/	2026/	2027/	Budget (ksh)
					24	25	26	27	28	
				Plans						
				developed						
UPD3	Development of Local	9 Market	Approved Local	No. of			3	3	3	31.5M
	Physical and Land	centres	Physical and Land Use	Markets with						
	Use Development	within	Development Plans for	Approved						
	Plan for market	Municipality	markets.	Local						
	centres			Physical and						
				Land Use						
				Development						
				Plans.						
UPD4	Development of the	Municipality.	Approved development	No. of		1				10M
	Municipal		control policy.	Approved						
	Development Control			development						
	Policy.			control						
				policy						
UPD5	Beautification and	Emali	Enhanced aesthetics in	No. of Urban						100M
	landscaping of the	Sultan-	urban areas.	areas with						
	urban centres through	Hamud		enhanced						
	planting of trees,			aesthetics						
	urban regeneration									
	and renewal									

Project	Project / Programme	Location	End results	Performance	Propose	ed Target	S			Total
ID				Indicators	2023/	2024/	2025/	2026/	2027/	Budget (ksh)
					24	25	26	27	28	
UPD6	Road, streets and	Emali	Road, streets and	No. of named						5M
	estates naming	Sultan-	estates named for easy	roads, streets						
		Hamud	reference	and estates						
UPD7	Establishment of land	Municipality	land Information	No. of Land	1					7M
	Information System		System (LIS)	Information						
	(LIS)		established	System						
				established						
UPD8	Development of land	Municipality	Land Valuation Roll	No. of Land			1			7M
	valuation Roll		developed	Valuation						
				Roll						
UPD9	Land Titling in major	Emali	Increased land tenure	No. of plots	No.	No.	No.	No.	No.	70M
	urban centres plots	Sultan-	security	owners with	400	400	400	400	400	
	(approximately 2000	Hamud		title deeds	plots	plots	plots	plots	plots	
	plots)									
UPD Sul	b –Total		·							273.5M

7.3.3 Economy Sector

Project	Project / Programme	Location	End results	Performance	Propose	ed Target	ES .			Total Budget
ID				Indicators	2023/	2024/	2025/	2026/	2027/	(ksh)
					24	25	26	27	28	
ES1	Development of	Municipality	Approved	No. Approved		1				7M
	Municipal Economic		Municipal	Municipal						

Project	Project / Programme	Location	End results	Performance	Proposed Targets					Total Budget
ID				Indicators	2023/ 24	2024/ 25	2025/ 26	2026/ 27	2027/	(ksh)
	Development Strategy Framework		Economic Development Strategy Framework	Economic Development Strategy Framework						
ES2	Development of database for the Micro Small and Medium Scale Enterprises (MSMEs) in the municipality	Municipality	MSMEs database established	No. of MSMEs database established			1			10M
ES3	Development of Local Development plans for the special economic zones	Emali Sultan hamud	Approved Local Development plans for the Special Economic Zones	Local						400M
ES4	Construction of Modern Light Industrial park	Emali Town	Modern light industrial park constructed					1		300M

Project	Project / Programme	Location	End results	Performance	Propose	ed Target	S			Total Budget
ID				Indicators	2023/ 24	2024/ 25	2025/ 26	2026/ 27	2027/	(ksh)
ES5	Establishment of Jua Kali Sheds	Sultan Hamud Town Matiliku urban centre Kwa Kakulu urban centre Kasikeu urban centre	Jua kali sheds Constructed	No. of Jua kali sheds Constructed		1	1	1	1	200M
ES6	Construction of four storey modern markets	Sultan Hamud Town, Emali Town, Matiliku urban centre, Kasikeu urban centre.	Four storey modern market Constructed	No. of storey modern market Constructed		1	1	1	1	300M
ES7	Establishment of entrepreneurial training programs for youths and traders	Municipality	Entrepreneurial training programs established	No. of entrepreneurial training programs established No. of Youths and traders trained	10M	10M	10M	10M	10M	50M

Project	Project / Programme	Location	End results	Performance	Propose	ed Target	Total Budget			
ID				Indicators	2023/	2024/	(ksh)			
					24	25	26	27	28	
ES Sub -	-Total									1.267B

7.3.4 Infrastructure and services

Project	Project / Programme	Location	End results	Performance	Propos	ed Target		Total Budget		
ID				Indicators	2023/	2024/	2025/	2026/	2027/	(ksh)
					24	25	26	27	28	
Transpo	ort Sector									
IS 1	Development of the	Municipality	Approved	No. of Integrated		1				7M
	Integrated		Integrated	Transportation						
	Transportation Plan		Transportation	Plan						
			Plan							
IS 2	Upgrading of the	Emali Town,	Roads upgraded	Length of roads in	2km	2km	2km	5km	5km	640M
	urban access roads	Sultan-Hamud	to bitumen	Kms upgraded to						
	and provision of	Town		bitumen						
	support infrastructure									
IS 3	Construction of storm	Emali Town	Storm water	Length of storm						100M
	water Drainage	Sultan-Hamud	Drainage system	drainage systems						
	system.	Town.	constructed	Constructed						
IS4	Upgrading of feeder	Municipality.	Feeder and	Length in Kms of		25km	25km	25km	25km	75M
	and classified roads		classified roads	link and classified						
			upgraded	roads upgraded.						

Project	Project / Programme	Location	End results	Performance	Propose	ed Target	S			Total Budget
ID				Indicators	2023/	2024/	2025/	2026/	2027/	(ksh)
					24	25	26	27	28	
IS5	Upgrading of the earth roads to bitumen (low volume seal) and provision of pedestrian walkways (Identified primary, secondary and link	Municipality	Earth roads upgraded to bitumen standards	Lengths in Kms of earth roads upgraded to bitumen standards			20.19	20.19	20.19	2.4B
IS6	roads) Construction of parking lots	Emali Town, Sultan Hamud Town, Matiliku urban centre, Kasikeu urban centre	Parking lots Constructed	Area in M ² of Parking lots constructed						100M
IS7	Construction of modern bus terminus	Matiliku urban center, Kasikeu urban centre	Bus terminus constructed	No. of bus terminus constructed				1	1	40M
IS8	Acquisition of road construction/ maintenance equipment's - Motor	Emali Town	Road construction/	No. of Road construction/						250M

Project	Project / Programme	Location	End results	Performance	Propose	ed Target	S			Total Budget
ID				Indicators	2023/	2024/	2025/	2026/	2027/	(ksh)
					24	25	26	27	28	
	Graders, Pedestrian		maintenance	maintenance						
	Rollers, Vibrating		equipment	equipment						
	compactor, Self-		acquired	acquired						
	propelled vibrating									
	rollers, Excavators,									
	Water Tanker buzzers,									
	Backhoe, Tipper									
	trucks,									
	Compressors, Wheel									
	Loader									
Energy										
IS9	Installation of the high	110 no. urban	Installed high	_	No.	No.	No.	No.	No.	275M
	mast flood lights one	centres	mast flood lights	flood lights	22	22	22	22	22	
	in each urban centre			installed						
IS10	Installation of street	Emali Town	Installed street	No of street lights		2	2			50M
	lights	Sultan Hamud	lights	installed						
		Town								
		Matiliku urban								
		centre								
		Kasikeu urban								
Y 0		centre								
Informa	tion and communication	n								

Project	Project / Programme	Location	End results	Performance	Propose	ed Target	S			Total Budget
ID				Indicators	2023/ 24	2024/	2025/ 26	2026/ 27	2027/	(ksh)
IM1	Establishment of an empowerment center in Emali and Sultan Hamud, consisting of cultural centers, an ICT hub, and a library, in order to uplift and empower the local communities		Established empowerment centers	No. of empowered residents Fully functional empowerment centres	24	25	1		20	20M
IM2	Cybersecurity and Data Protection- Develop a data protection framework that cascades the national cyber security initiatives in compliance with privacy regulations	Municipality	Availability of the data protection framework	No. of cases of Cybersecurity		1				6M

Project	Project / Programme	Location	End results	Performance	Proposed Targets 2022/ 2026/ 2026/ 2026/					Total Budget
ID				Indicators	2023/	2024/	2025/	2026/	2027/	(ksh)
					24	25	26	27	28	
IM3	Establishment of	Municipality	Established	Effective			1			6M
	Smart Infrastructure		Smart	management and						
	Management –		Infrastructure	operations of						
	establishment of		Management	infrastructure						
	computerized									
	maintenance									
	management system									
	(CMMS) to									
	streamline									
	maintenance									
	operations for roads,									
	buildings, and utilities									
Health so										
IS11	Establishment of a		Fully equipped	No of Health				1	1	1B
	fully equipped health	Ndunguni	health centres	centres						
	center		constructed	constructed and						
				equipped						
IS 12	Construction and	Municipality	Dispensaries	No. of						280M
	equipping of		constructed and	dispensaries						
	dispensaries.		equipped	constructed and						
				equipped						

Project	Project / Programme	Location	End results	Performance	Propose	ed Target	S			Total Budget
ID				Indicators	2023/	2024/	2025/	2026/	2027/	(ksh)
					24	25	26	27	28	
IS13	Public awareness on diseases preventive measures	Municipality.	Public awareness fora on diseases preventive measures held	No. of public awareness fora on diseases preventive measures held						9M
Education	onal Facilities									
IS14	Establishment of special school for the people physically impaired	Emali	Special school Constructed	No. of Special school Constructed No. of learners enrolled				100%		150M
Commu	 nity Facilities									
IS15	Establishment of	Emali town	Recreational	No. of		1	1			20M
	recreational parks	Sultan hamud	parks	recreational parks						
		town	constructed	constructed						
IS16	Construction of a	Emali town	Mini-stadiums	No of mini-				2		50m
	Mini-stadium	Sultan hamud	Constructed	stadiums						
		town		Constructed						

Project	Project / Programme	Location	End results	Performance	Propose	ed Target	S			Total Budget
ID				Indicators	2023/	2024/	2025/	2026/	2027/	(ksh)
					24	25	26	27	28	
IS17	Construction of social halls	Emali Town Sultan Hamud Town Matiliku urban centre Kasikeu urban centre	Social halls constructed	No. of social halls constructed		2	2			6M
IS18	Establishment of an Empowerment center consisting of cultural centers, an ICT hub, and a library	Emali and Sultan Hamud towns	Empowerment centres constructed	No. of empowerment centres constructed			1	1		20M
IS19	Land acquisition for cemetery	Emali Town	Land acquired for cemetery	No. of Lands acquired for Cemetery		1				5M
IS20	Establishment of playgrounds with track, podium, terraces and drainage	Each ward.	Playgrounds established	No. of the playgrounds established.			N0.1	N0.1	N0.1	18M
Water So										
1S 21	Construction of water treatment facility	Sultan – hamud and Emali Towns	Functional water treatment facility constructed	No. of functional water treatment						50M

Project	Project / Programme	Location	End results	Performance	Propose	ed Target	S			Total Budget
ID				Indicators	2023/	2024/	2025/	2026/	2027/	(ksh)
					24	25	26	27	28	
				facility						
				constructed						
1S 22	Drilling and	Municipality	Boreholes drilled	No. of boreholes		2.No	2.No	2.No	2.No	40M
	distribution of		and distributed	drilled and						
	boreholes			distributed						
1S 23	De-siltation of the	Municipality	Earth dams	No. of earth dams						200M
	earth dams		desilted	desilted						
IS Sub –	Total									5.817B

7.3.5 Environmental, Conservation and Disaster Management Sector

Project	Project / Programme	Location	End results	Performance	Propos	ed Target	S			Total Budget
ID				Indicators	2023/	2024/	2025/	2026/	2027/	(ksh)
					24	25	26	27	28	
ECD 1	Development of Solid	Municipality	Approved Solid	No. of Approved	1					5M
	waste management		waste	Solid waste						
	policy		management	management						
			policy	policy						
ECD 2	Installation of	Emali town	Collections	No. of collections	400					0.6m
	collection	Sultan –hamud	bins/receptacles	bins/receptacles						
	bins/receptacles at	town	installed	installed						
	convenient locations	Kasikeu urban								
		centre								

Project	Project / Programme	Location	End results Performance		Propose	ed Target	S			Total Budget
ID				Indicators	2023/	2024/	2025/	2026/	2027/	(ksh)
					24	25	26	27	28	, ,
		Matiliku urban								
		centres								
ECD3	Acquisition of 2 skip	Municipality	skip loaders	No. of skip		2				20M
	loaders		acquired	loaders acquired						
ECD4	Acquisition of 20	Emali town	skips acquired	No. of skips		20				7M
	skips	Sultan –hamud		acquired						
		town								
ECD5	Acquisition of 2 dump	Municipality	Dump trucks	No. of dump				2		20m
	trucks		acquired	trucks acquired						
ECD 6	Establishment of a	Municipality	Sanitary landfill	No. of Sanitary					1	60M
	Sanitary landfill		established	landfill						
				established						
ECD7	Construction of sewer	Municipality	Sewer	No. of Sewer				1		400M
	reticulation system		reticulation	reticulation						
	and sewer treatment		system	system						
	site		constructed	constructed						
			Sewer treatment	No. of Sewer					1	
			site constructed	treatment site						
				constructed						
ECD8	Domestication of the	Municipality	Approved	No. of Approved		1				5M
	national Disaster		Municipal	Disaster						
	Management Policy		Disaster	Management						
				Policy						

Project	Project / Programme	Location	End results		Performance		Propose	ed Target	S			Total Budget
ID					Indicators		2023/	2024/	2025/	2026/	2027/	(ksh)
							24	25	26	27	28	
			Management									
			Policy									
ECD9	Establishment of	Emali	Disaster		No. of Disa	aster				1		40M
	Disaster Management		Management		Management							
	Centre		Centre		Centre							
			established		established							
ECD 10	Development of the	Municipality	Approved		No. of Appro	oved		1				5M
	Environmental		Environment	al	Environmenta	al						
	Management Plan		Management		Management	Plan						
			Plan									
ECD 11	Establishment and	Municipality	Annual	tree	Annual	tree	1	1	1	1	1	10M
	Celebration of Annual		planting	day	planting	day						
	tree planting day		established	and	established	and						
			celebrated		celebrated							
ECD Sul	ECD Sub –Total										572.6 M	

7.3.6 Housing Sector

Project	Project / Programme	Location	End results	Performance	Proposed T	Cargets				Total Budget
ID				Indicators	2023/24	2024/25	2025/26	2026/27	2027/28	(ksh)
HS1	Domestication of the	Municipa	Approved	No. of approved		1				3M
	National Housing	lity	Municipal	Municipal						
	Policy		Housing	Housing policy						
			policy							

Project	Project / Programme	Location	End results	Performance	Proposed T	Proposed Targets					
ID				Indicators	2023/24	2024/25	2025/26	2026/27	2027/28	(ksh)	
HS2	Land Acquisition for	Municipa	30 acres of	Size of land						20M	
	housing projects	lity	land	acquired for							
			Acquired	housing project							
			for housing								
			Project								
HS3	Construction of	Municipa	Affordable	No. of						300M	
	Affordable Houses	lity	houses	Affordable							
			Constructe	houses							
			d	Constructed							
HS Sub-	HS Sub-Total										

7.3.7 Social Welfare and Urban Agriculture

Project	Project / Programme	Location	End results	Performance	erformance Proposed Targets						
ID				Indicators	2023/24	2024/25	2025/26	2026/27	2027/28	(ksh)	
SWUA1	Development of a	Municipa	social	No. of social		1				10M	
	social welfare	lity.	welfare	welfare							
	framework.		framework	framework							
			developed	developed							
SWUA2	Development of the	Municipa	Marginaliz	No. of			1			5M	
	marginalized group	lity	ed group	Marginalized							
	database.		database	group							
			developed	database							
				developed							

Project	Project / Programme	Location	End results	Performanc	erformance Proposed Targets							
ID				Indicators		2023/24	2024/25	2025/26	2026/27	2027/28	(ksh)	
SWUA3	Construction of	Municipa	Abattoirs	No.	of			1		1	20M	
	abattoirs	lity	constructed	Abattoirs								
				constructed								
SWUA4	Establishment of	Emali	Agriculture	No.	of			1			100M	
	agriculture training	Town	training	agriculture								
	institute.		institute	training								
			established	institute								
				established								
SWUA Su	SWUA Sub-Total											
Total capi	Total capital investment cost											

7.3.8 Funding the Capital Investment

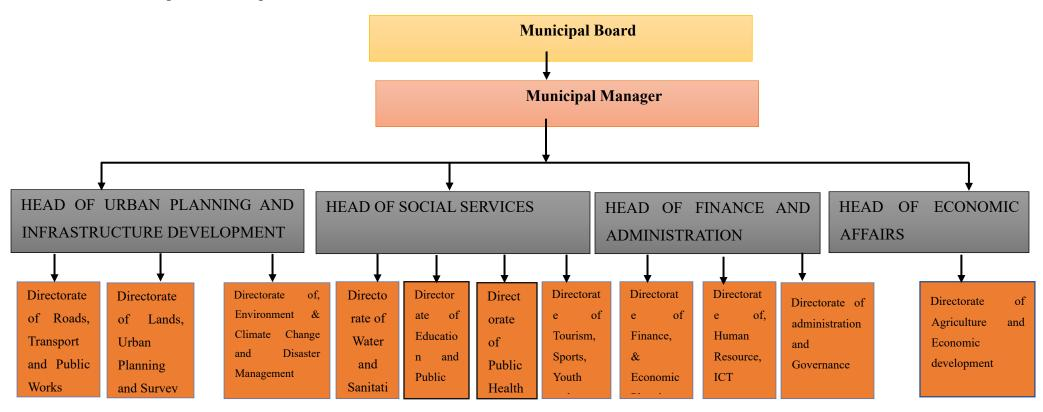
Municipal projects within the first year of the plan represents the most immediate investments priorities. With this objective in mind, the Capital Investment Plan (CIP) is designed to be a flexible framework, open to modification on an annual basis as priorities are reevaluated and as clearer details about funding sources emerge. The crucial aspect is the efficient gathering of these funds, which is imperative for the municipality's active participation in advancing the broader objectives of promoting economic advancement within Emali-Sultan Hamud Municipality. The sources of funds include, Funds from County and National governments, Taxes and revenues from municipal assets, Funding from development partners such as Banks, WWF, Private collaborators, Local communities through saccos etc.

7.3.9 Institutional Framework

The implementation of Municipal functions is governed by the institutional framework outlined in the County Governments Act of 2012 and the Urban Areas and Cities Act of 2011 (amended in 2019). This framework establishes a connection between the County Government and the national government to facilitate the execution of Municipal functions as outlined in the plan.

Collaboratively, the semi-autonomous Municipality coordinates with various departments of the County government to ensure the effective realization of the plan's objectives.

7.3.9.1 Proposed Municipal Institutional Structure



8 CHAPTER EIGHT MONITORING AND EVALUATION MECHANISM

8.1 Overview

This chapter gives a brief description of the Monitoring and Evaluation framework in the County. It outlines the M&E methodology and reporting as well as dissemination and citizen engagement mechanisms. Furthermore, it uses the Capital Investment Plan to identify anticipated public infrastructure and investment projects, as well as a financing approach and describe the municipality policies and financial abilities to manage the investment needs associated with its spatial development and built environment.

8.2 Objectives of the Municipal Monitoring and Evaluation framework

- a) **To facilitate Informed Decision-making**: This will provide valuable insights into how the programmes are being implemented, the extent to which it is serving the intended beneficiaries, its strengths and weaknesses, its cost effectiveness and potentially productive directions for the future.
- b) **Effect Impact Assessment**: This will entail measuring and judging the impact of the programmes in relation to the planned outcomes.
- c) Accountability: Programmes' planning accountability will entail an effort to meet the diverse information interests and expectations of all those who have a stake in the Sector – the citizens.
- d) **Learning Process**: This will seek to maximize on citizens' participation. This evaluation will be a human centred assessment of the extent of citizens' participation, how well participation is doing and what is effect of the programme on the citizens. This is guided by the notion that to live is to learn, and to neglect lessons from life experience is to waste the life itself.
- e) Establishing implementation status and assess delivery of expected accomplishments.
- f) Identifying "correctional" actions as necessary and inform subsequent design of an effective intervention strategy.

8.3 Importance of Monitoring and Evaluation

- i. It provides the only consolidated source of information showcasing project progress within the municipality
- ii. It allows actors to learn from each other's experiences, building on expertise and knowledge
- iii. It often generates (written) reports that contribute to transparency and accountability within the municipality, and allows for lessons to be shared more easily
- iv. It reveals mistakes and offers paths for learning and improvements in the municipality
- v. It provides a basis for questioning and testing assumptions
- vi. It provides a way to assess the crucial link between implementers and beneficiaries on the ground and decision-makers
- vii. It adds to the retention and development of institutional memory
- viii. It provides a more robust basis for raising funds and influencing policy

8.4 Data Collection, Analysis and Reporting

A monitoring and evaluation division will be established by the municipality, with the responsibility of gathering both primary and secondary data, conducting analysis, and providing updates on the progress of project and program implementation. This division will be reinforced through additional staff and ongoing training to effectively carry out its duties. For each significant outcome area within municipal projects and programs, a designated officer will be appointed. Consistent supervision will be conducted, resulting in the creation of quarterly and annual progress reports by the municipality. These reports will evaluate the advancement of implementation and facilitate the identification and resolution of emerging challenges.

Effective communication of information and reporting will play a vital role in the assessment of the Integrated Development Plan (IDeP) execution. Quarterly meetings of the monitoring and evaluation committee will be convened to review progress.

8.5 Evaluation Design and Approach

Monitoring and Evaluation Steps

- i. Identifying key objectives and result areas within the IDeP
- ii. Identifying management actions for each set objective to evaluate the effectiveness of the identified management action
- iii. Outlining key M&E questions to determine whether processes are in line with the intended objectives
- iv. Identifying Key Performance indicators and targets
- v. Establishing baseline for selected indicators
- vi. Monitoring indicators on a regular basis
- vii. Analyze, evaluate and interpret monitored data
- viii. Communicate results to decision makers and stakeholders
- ix. Use results to inform the next update to the IDeP

8.6 Municipality Monitoring and Evaluation Systems

Assessing and overseeing performance constitute crucial aspects of executing the Integrated Development Plan (IDeP). It is essential to develop a Monitoring and Evaluation System (MMES) that offers a framework for tracking the progress of the highlighted major priority projects and programs.

8.7 Dissemination, Feedback Mechanism, Citizen Engagement and Learning

The municipality will ensure that Monitoring and Evaluation (M&E) information is accessible to stakeholders, promoting informed decision-making. This data will be communicated through various means, including the state of municipality, verbal presentations during stakeholder gatherings, written reports, concise fact sheets, press releases, visual materials like posters and flyers, social media platforms, official county websites, devolution conferences, interactive peer-to-peer events, webinars, and live presentations.

Furthermore, the government will enhance avenues for citizen input through direct engagement forums, the installation of suggestion boxes, a bulk SMS platform, and digital channels. The objective is to establish avenues for receiving and addressing citizen feedback concerning plan implementation. To oversee the execution of each program and project, a citizen Project Management Committee will be established. All updates on progress will be posted on the county website and the e-CIMES platform, facilitating real-time sharing of information and feedback.

8.8 Evaluation Plan

The municipality will create thorough strategies to ensure ongoing supervision of the execution of the Municipality Integrated Development Plan initiatives and the systematic monitoring of outcome measures. Assessments will be carried out for policies, strategies, initiatives, and projects, involving both internal and external technical experts. Stakeholders will be actively engaged in all stages of implementation, including the preparatory phase, actual execution, and the post-implementation phase.

8.9 Monitoring and Evaluation Outcome Indicators

This section presents programmes and projects output indicators by sector as captured in the capital investment plan:

Output Indicator Reporting

Programme /Project	Outcome	Key Performance	Baseline	e	Mid	End	Reporting
		Indicator	Value	Year	Term Target	Term Target	Responsibility
A. Municipal Gove	ernance						
Development of	Functional Municipal	No. of Directorates	4	2023	4	4	Municipality
municipal governance	directorates	fully functional					Board
structure							
Human resource	Recruited staff	No. of Staff Recruited	17	2023			Municipality
capacity building.							Department
Establish Municipality	Operational M&E	No. of operational	0	2023	1	1	Municipality
Monitoring and	system	Monitoring and					Board
Evaluation system		Evaluation system					
Office Infrastructure	Municipal Office	No. of offices	1	2023	75%	100%	Municipality
	constructed	constructed					Board
Public Participation	People centered	No. of fora held	5	2023	17	34	Municipality
	development						Board
B. Urban Planning	and Development						
Development of the	Approved Municipal	No. of Approved	0	2023	1	1	Municipality
Municipal Spatial Plan.	Spatial plan.	Municipal Spatial					Board
		plans developed					

Programme /Project	Outcome	Key Performance	Baseline	e	Mid	End	Reporting
		Indicator	Value	Year	Term Target	Term Target	Responsibility
Development of Local	Approved Local	No. of Approved Local	4	2023	2	2	Municipality
Physical and Land Use	Physical and Land Use	Physical and Land Use					Board
Development Plan for	Development Plans.	Development					
major urban centres							
Development of Local	Approved Local	No. of Markets with	3	2023	3	9	Municipality
Physical and Land Use	Physical and Land Use	Approved Local					Board
Development Plan for	Development Plans for	Physical and Land Use					
market centres	markets.	Development Plans.					
Development of the	Approved development	No. of Approved	0	2023	1	1	Municipality
Municipal	control policy.	development control					Board
Development Control		policy					
Policy.							
Beautification and	Enhanced aesthetics in	No. of Urban areas	0	2023	5	5	Municipality
landscaping of the	urban areas.	with enhanced					Board
urban centres through		aesthetics					
planting of trees, urban							
regeneration and							
renewal							
Road, streets and	Road, streets and	No. of named roads,	0	2023	5	5	Municipality
estates naming	estates named for easy	streets and estates					Board
	reference						
Establishment of land	land Information	No. of Land	1	2023	1	1	Municipality
Information System	System (LIS)	Information System					Board
(LIS)	established	established					

Programme /Project	Outcome	Key Performance	Baselin	e	Mid	End	Reporting
		Indicator	Value	Year	Term Target	Term Target	Responsibility
Development of land valuation Roll	Land Valuation Roll developed	No. of Land Valuation Roll	1	2025	1	1	Municipality Board
Land Titling in major urban centres plots (approximately 2000 plots)	Increased land tenure security	No. of plots owners with title deeds	0	2023	No. 1000 plots	No. 2000 plots	Municipality Board
C. Economy Sector	r				<u> </u>		
Development of Municipal Economic Development Strategy Framework Development of	Economic Development Strategy Framework	No. Approved Municipal Economic Development Strategy Framework No. of MSMEs		2023	1	1	Municipality Board
Development of database for the Micro Small and Medium Scale Enterprises (MSMEs) in the municipality		database established	Ü	2023	1	1	Municipality Board
= =	Approved Local Development plans for the Special Economic Zones	11	0	2023	1	1	Municipality Board
Construction of Modern Light Industrial park	Modern light industrial park constructed	No. of Modern light industrial park constructed	0	2023	0	1	Municipality Board

Programme /Project	Outcome	Key Performance	Baseline	e	Mid	End	Reporting
		Indicator	Value	Year	Term Target	Term Target	Responsibility
Establishment of Jua	Jua kali sheds	No. of Jua kali sheds	0	2023	2	4	Municipality
Kali Sheds	Constructed	Constructed					Board
Construction of four	Four storey modern	No. of storey modern	0	2023	2	4	Municipality
storey modern markets	market Constructed	market Constructed					Board
Establishment of	Entrepreneurial	No. of entrepreneurial	0	2023	2	5	Municipality
entrepreneurial training	training programs	training programs					Board
programs for youths	established	established					
and traders							
		No. of Youths and					
		traders trained			100	500	
D. Infrastructure and services							
Transport Sector							
Development of the	Approved Integrated	No. of Integrated	0	2023	1	1	Municipality
Integrated	Transportation Plan	Transportation Plan					Board
Transportation Plan							

Programme /Project	Outcome	Key Performance	Baseline	e	Mid	End	Reporting	
		Indicator	Value Year		Term Term Target Target		Responsibility	
Upgrading of the urban access roads and provision of support infrastructure	Roads upgraded to bitumen	Length of roads in Kms upgraded to bitumen	0	2023	8km	16km	Municipality Board/County Government	
Construction of storm water Drainage system.	Storm water Drainage system constructed	Length of storm drainage systems Constructed	0	2023	5	10	Municipality Board	
Upgrading of link and classified roads	Link and classified roads upgraded	Length in Kms of link and classified roads upgraded.	0	2023	50km	100km	Municipality Board	
Upgrading of the earth roads to bitumen (low volume seal) and provision of pedestrian walkways (Identified primary, secondary and link roads)	Earth roads upgraded to bitumen standards	Lengths in Kms of earth roads upgraded to bitumen standards		2023	50km	100km	Municipality Board	
Construction of parking lots	Parking lots Constructed	Area in M ² of Parking lots constructed	0	2023	500 M ²	1000 M ²	Municipality Board	
Construction of modern bus terminus	Bus terminus constructed	No. of bus terminus constructed	0	2023	1	2	Municipality Board	
Acquisition of road construction/	Road construction/ maintenance equipment acquired	No. of Road construction/	0	2023	2	5	Municipality Board	

Programme /Project	Outcome	Key Performance	Baseline	e	Mid	End	Reporting
		Indicator	Value	Year	Term Target	Term Target	Responsibility
maintenance		maintenance					
equipment's - Motor		equipment acquired					
Graders, Pedestrian							
Rollers, Vibrating							
compactor, Self-							
propelled vibrating							
rollers, Excavators,							
Water Tanker buzzers,							
Backhoe, Tipper							
trucks,							
Compressors, Wheel							
Loader							
Energy							
Installation of the high	Installed high mast	No of high mast flood	4	2023	55	110	Municipality
mast flood lights one in	flood lights	lights installed					Board
each urban centre							
Installation of street	Installed street lights	No of street lights	0	2023	2	4	Municipality
lights		installed					Board
Health Sector							
Establishment of a fully	Fully equipped health	No of Health centres	0	2023	1	1	Municipality
equipped health center	centres constructed	constructed and					Board/ County
		equipped					Government/
Construction and	Dispensaries	No. of dispensaries	26	2023	10	20	Municipality
equipping of	constructed and	constructed and					Board/ County
dispensaries.	equipped	equipped					Government

Programme /Project	Outcome	Key Performance Indicator	mance Baseline		line Mid End Term Term		Reporting Responsibility
		Indicator	Value	Year	Target	Target	Responsibility
Educational Facilities					•		
Establishment of special school for the people physically impaired	Special school Constructed	No. of Special school Constructed No. of learners enrolled	0	2023	50	100	Municipality Board
Community Facilities							
Establishment of recreational parks	Recreational parks constructed	No. of recreational parks constructed	0	2023	1	2	Municipality Board
Construction of a Ministadium	Mini-stadiums Constructed	No of mini-stadiums Constructed	0	2023	0	2	Municipality Board
Construction of social halls	Social halls constructed	No. of social halls constructed	0	2023	2	4	Municipality Board
Establishment of an Empowerment center consisting of cultural centers, an ICT hub, and a library	Empowerment centres constructed	No. of empowerment centres constructed	0	2023	1	2	Municipality Board
Land acquisition for cemetery	Land acquired for cemetery	No. of Lands acquired for Cemetery	4	2023	1	1	Municipality Board
Establishment of playgrounds with track, podium, terraces and drainage	Playgrounds established	No. of the playgrounds established.	3	2023	1	3	Municipality Board
Water Sector				•	•	•	•

Programme /Project	Outcome	Key Performance Indicator	Baselin	e	Mid Term	End Term	Reporting
		indicator	Value Year		Target	Term Target	Responsibility
Construction of water treatment facility	Functional water treatment facility constructed	No. of functional water treatment facility constructed	0	2023	1	2	Municipality Board
Drilling and distribution of boreholes	Boreholes drilled and distributed	No. of boreholes drilled and distributed	92	2023	4	8	Municipality Board
De-siltation of the earth dams	Earth dams desilted	No. of earth dams constructed/desilted	37	2023	2	5	Municipality Board
E. Environmental, Conservation and Disaster Management Sector							
Development of Solid waste management policy	Approved Solid waste management policy	No. of Approved Solid waste management policy	0	2023	1	1	Municipality Board
Installation of collection bins/receptacles at convenient locations	Collections bins/receptacles installed	No. of collections bins/receptacles installed	0	2023	400	400	Municipality Board
Acquisition of 2 skip loaders	Skip loaders acquired	No. of skip loaders acquired	0	2023	2	2	Municipality Board
Acquisition of 20 skips	Skips acquired	No. of skips acquired	0	2023	20	20	Municipality Board
Acquisition of 2 dump trucks	Dump trucks acquired	No. of dump trucks acquired	0	2023	0	2	Municipality Board
Establishment of a Sanitary landfill	Sanitary landfill established	No. of Sanitary landfill established	0	2023	0	1	Municipality Board

Programme /Project	Outcome Key Performance I		Baseline		Mid		Reporting
		Indicator	Value	Year	Term Target	Term Target	Responsibility
Construction of sewer reticulation system and sewer treatment site	Sewer reticulation system constructed	No. of Sewer reticulation system constructed	0	2023	0	1	Municipality Board
	Sewer treatment site constructed	No. of Sewer treatment site constructed		2023	0	1	
Domestication of the national Disaster Management Policy	Approved Municipal Disaster Management Policy	No. of Approved Disaster Management Policy	0	2023	1	1	Municipality Board
Establishment of Disaster Management Centre	Disaster Management Centre established	No. of Disaster Management Centre established	0	2023	0	1	Municipality Board
Development of the Environmental Management Plan	Approved Environmental Management Plan	No. of Approved Environmental Management Plan	0	2023	1	1	Municipality Board
Establishment and Celebration of Annual tree planting day	1 0	Annual tree planting day established and celebrated	0	2023	2	5	Municipality Board
F. Housing Sector							
Domestication of the National Housing Policy	Approved Municipal Housing policy	No. of approved Municipal Housing policy	0	2023	1	1	Municipality Board
Land Acquisition for housing projects	Acres of land Acquired for housing Project	Size of land acquired for housing project	0	2023			Municipality Board

Programme /F	Project	Outcome	Key Performance	Baseline	e	Mid	End	Reporting
			Indicator	Value	Year	Term Target	Term Target	Responsibility
Construction	of	Affordable houses	No. of Affordable	0	2023			National
Affordable Ho	uses	Constructed	houses Constructed					Government
G. Social	Welfare a	and Urban Agriculture						
Development	of a	Social welfare	No. of social welfare	0	2023	1	1	Municipality
social	welfare							Board
framework.								
Development	of the	Marginalized group	No. of Marginalized	0	2023	1	1	Municipality
marginalized	group	database developed	group database					Board
database.			developed					
Construction	of	Abattoirs constructed	No. of Abattoirs	0	2023	1	2	Municipality
abattoirs			constructed					Board
Establishment	of	Agriculture training	No. of agriculture	0	2023	1	1	Municipality
agriculture	training	institute established	training institute					Board
institute.			established					

REFERENCES

- 1) Government of Kenya (2012). Agriculture Act. Chapter 318 National Council for Law Reporting
- 2) Government of Kenya (2011- Amended, 2019). Urban Areas and Cities Act, National Council for Law Reporting.
- 3) Government of Kenya. (2019). Physical and Land Use Planning Act No.13. Nairobi: National Council For Law Reporting.
- 4) Government of Kenya (2012) County Government Act No. 17 of 2012. Revised edition 2013 National Council for Law Reporting.
- 5) Government of Kenya (1999- Amended, 2015)). Environmental Management and Coordination Act No. 8 of 1999 (amended, 2015). National Council for Law Reporting.
- 6) Government of Kenya (2007) Kenya Vision 2030. The Popular Version, Government Press Government of Kenya (2019) Kenya Population and Housing Census. Analytical Report on Gender Dimensions, XII, 9–62. Government of Kenya (2009). Sessional paper no. 3 of 2009 on National Land Policy, Nairobi: Government Printer.
- 7) Government of Kenya (2010) Constitution of Kenya Revised second edition, National Council for Law Reporting
- 8) Government of Kenya (2013) National Climate Change Action Plan 2013-2017 National Council for Law Reporting Government of Kenya (2016) National Spatial Plan, Nairobi: Government Printer.
- 9) Government of Kenya (2016) Water Act, 286 National Council for Law Reporting
- 10) vernment of Kenya..Public Health Act, Cap 242. Nairobi: National Council for Law Reporting.
- 11) *Government* of Kenya. (2012). Public Finance Management Act. Nairobi: National Council for Law Reporting.
- 12) Government of Kenya. (2009). National Land Policy: Sessional Paper No. 3. Nairobi: Government Printers.
- 13) Government of Kenya. (2007). Kenya Vision 2030. Nairobi: Government Printers.
- 14) Government of Kenya. (2004). National Housing Policy. Nairobi: Government Printers.

- 15) Government of Kenya. (2009). National Land Policy: Sessional Paper No. 3. Nairobi: Government Printers.
- 16) Government of Kenya. (2005). Poverty Reduction Strategy Paper. Nairobi: Government Printers.
- 17) Government of Kenya. (2012). Integrated National Transport Policy. Nairobi: Government Printers.
- 18) United Nation Development Program. (2015). Sustainabl Development Goals.New york.

APPENDIX 1: STAKEHOLDER ENGAGEMENT CONCERNS SENSITIZATION AND AWARENESS CREATION WORKSHOP HELD ON 11TH SEPTEMBER, 2023 AT EMALI-SULTAN HAMUD MUNICIPALITY ON PREPARATION OF MUNICIPALITY IDeP

EMALI – SULTAN HAMUD MUNICIPALITY IDEP STAKEHOLDERS COMMENTS

Ward	Sector	Comments From The Stakeholders
Kasikeu ward	Urban	Upgrading of the earth roads to murram
Sultan- Hamud	Infrastructure Improvement	Opening and grading of access roads as per the approved plan
		Establishment of storm water drainage channels
		Increase street-lights and floodlights especially
		along Kima market, old Kasikeu road
		o Petrol station-hospital-Isungulu-railway
		and along the open-air market
		Establishment of the bus terminus and adequate
		parking lots
	Water Supply	Drilling of more boreholes and connecting the
		residents with piped water
		Sensitizing the residents on the importance of
		Water harvesting
		Construction of dams
		Desilting of existing dams and rehabilitation of
		boreholes
	Waste Management	Establishment of the sewer reticulation system
		and sewer treatment site
		Establishment of waste collection bins
		Establishment of the sanitary land fill
		Provision of skips and skip loaders

Ward	Sector	Comments From The Stakeholders
	Community	Establishment of the social hall
	facilities	Establishment of the recreational parks
		Establishment of the community empowerment
		centres
		Establishment of a fully functional fire station
		Upgrading of the Sultan-Hamud sub-county
		hospital to level (v)
		• Establishment of the rehabilitation and GBV
		center
		Construction of sanitation blocks
		Construction of slaughter house
		Establishment of the municipality disaster and
		management centres
		Establishment of children homes
	Commerce	Construction of the modern market
		Establishment of the business incubation centre
		• Establishment of the municipality agriculture
		aggregation centre
		• Training the youth on the entrepreneur skills and
		available business opportunities
	Education centre	Construction of PWD facility
		Establishment of a TVET within the ward
		Establishment of a medical training college at
		Sultan Hamud
	Environmental	Demarcating of the riparian reserves and
		planting of the appropriate trees
		• Establishment of the tree nursery within the
		town

Ward	Sector	Comments From The Stakeholders
		Setting a municipality day for planting trees
	Agriculture	Promote smart agriculture - drought resistant
		crops
		 Provision of the extension services
	Land and urban	Creation of the land information system to
	planning	maintain the land records efficiently.
		• Implementing of the approved plan
		Beautification of the town through repainting
		the houses and planting of the trees within the
		town
		• Undertaking of the public land inventory for
		proper recording of the public land
		• Undertaking land valuation to determine the
		value of the properties
		 Adequate street lights and flood lights
		• Preparation of the master plans for the health
		facilities and educational institutions
		• Removing of roaming animals in urban areas
Kasikeu ward -	Urban	• Most of the roads within the market centers are
Kasikeu town	Infrastructure	unpaved, so there is a need to upgrade them to
and its environs	Improvement	cabro to enhance accessibility.
		• The installation of streetlights from Sultan
		Hamud to Kasikeu is aimed at enhancing security
		and promoting a 24-hour economy in the area.
		Expanding Matiliku-Kasikeu-Kiungwani road
		Tarmacking of Kasikeu-Kathiwani-Barazani road
		• Construct a bridge along Kasikeu-Sultan Road at
		River Kaluku

Ward	Sector	Comments From The Stakeholders	
		Opening up Mwangani to Kalamba road	
	Water Supply	Increase water connectivity to the mun	nicipality
		residents through expanding the dis	tribution
		coverage of the Kitheini and Mwangir	ni Water
		projects	
		Installing a pump in the Kathikwani bore	eholes to
		enhance water supply.	
		Installing a pump in the Kathikwani bore	eholes to
		enhance water supply.	
		Sensitize the residents on the importance	e of rain
		water harvesting and storage	
		Construction of adequate earth dams a	and sand
		dams	
		Continuously maintaining the boreholes t	to ensure
		water supply efficiency.	
		Construction of adequate sand dams	
	Environment	Tree planting at Kioo, Kivambe and	Nduluni
		hills	
		Demarcation of the riparian reserve a	long the
		streams and planting the appropriate tree	es s
		Establishment of community tree nurs	series in
		Kasikeu market centre	
	Waste Management	Establishing waste collection points at	t market
		center	
		Installation of waste collection bins at	t market
		places	
		Acquisition of the adequate skips and skip	p loaders

Ward	Sector	Comments From The Stakeholders
		Establishment of the sanitary land fill within the municipality
		Establishment of the sewer reticulation system and sewer treatment centre
	Education	Establishment of TVET in Kasikeu
		Construction of the adequate ECDE centres
	Community	Establishment of the recreation parks
	facilities	• Establishment of the mini-stadiums and adequate play grounds
		 Upgrading of the Kasikeu health centre to sub- county hospital
		• Establishment of a rehabilitation center in Kasikeu
		• Establishment of a social hall
		• Upgrading of Kasikeu Police post to a police station and installation of floodlights at the police station
		• Establishment of a disaster preparedness committee and construction of a fully equipped fire sub-station in Kasikeu market centre
		 Construction of sanitation blocks

Ward	Sector	Comments From The Stakeholders
	Land and urban	• Installation of the adequate flood lights and
	development	streets within Kasikeu market and the following
		market centres: Mbiani, Kathikwani and Kwanzai
		• Preparation of the local physical and land use
		development for the market centres within the
		municipality
		Beautification of the Kasikeu market centre
		through planting the appropriate trees and
		undertaking urban renewal programme
		• Creation of the land information system for
		proper municipality land administration and
		management
		• Surveying and titling of land to enhance security
		of tenure within the market centre
	Commerce	Construction of the modern markets
		• Establishment of the municipal youth fund
		• Establishment of the various categories of
		business database for easier management and
		policy formulation
	Agriculture	• Upgrade the earth roads to murram to enhance
		transportation of the agriculture products
		• Establishment of more earth dams and boreholes
		for irrigation purposes
		• Desiliting of the earth dams and proper
		maintenance of the existing boreholes for
		effective water supply
		• Training farmers on the smart agriculture
		• Provision of the extension services to the farmers

Ward	Sector	Comments From The Stakeholders
		Tapping water from River Mikuyu to provide water for irrigation
NZaui Kilili	Urban	Installation of 4 floodlights and 3 streetlights
Kalamba -	Infrastructure	Establishment of bus park along Emali- Ukia road
	Improvement	Construction of drainage channels to prevent
Matiliku		flooding
TYTUCTING		• Installation of requisite infrastructure in the
		existing bus terminus
		Storm water drainages in the market and bus stage
		Opening and upgrading of the roads to murram
		status
		Establishment of the parking lots
		Establishment of the bus park
	Water Supply	• Extend Kilimanjaro water connectivity to
		Matiliku
		Construction of Tangini borehole
		Construction of Kaiani earth dam
		Construction of earth dam at Manyenyoni
		Muooni river
		Construction of sand dams along kikuuu river
	Waste management	Acquisition of the adequate receptacles to
		promote proper waste management
		Designate a site for a sanitary land fill within the
		municipality
		Establishment of sewer reticulation system and
		sewer treatment site within the municipality
		Increase market cleaners and equipment
	Community	Equipping the Matiliku sub-county with requisite
	facilities	infrastructure

Ward	Sector	Co	omments From The Stakeholders
		•	Establishment of the community empowerment
			centre
		•	Establishment of a social hall
		•	Construction of slaughter house
		•	Establishment of Rehabilitation centre
		•	Establishment of disaster preparedness and
			management centre
	Land and urban	•	Implementation of the approved plan
	development	•	Formulation of the market centre plan
			implementation committee for the purpose of
			monitoring and evaluating the plan
			implementation.
		•	Restriction of animals in the market to avoid
			animal - human conflicts within the market
			centre
		•	Provision of the pedestrian lanes within the roads
		•	Beautification of the market centre through urban
			renewal programme
		•	Surveying and tiltling the plots within the market
			centre
	Environment	•	Planting of trees in Nzaui forest
		•	Plant trees at Maatha Hill
		•	Construction of gabions to prevent soil erosion
		•	Establishment of the meteorological station
			within the municipality
		•	Establishment of the municipality tree planting
			day

Ward	Sector	Comments From The Stakeholders
		Demarcation of the riparian reserve and planting
		of appropriate trees for conservation purposes
	Urban Agriculture	Training farmers on the smart agriculture
	improvement	•Provision of extension services
		Construction of adequate earth dams for irrigation
		purposes
Emali/Mulala	Urban	Cabro paving from Eden matt to slaughter and
	Infrastructure	establish market stalls
	Improvement	Surveying of all roads in the municipality
		Opening of feeder/access roads
		Installation of street lights and street floods
	Water supply	Water tank construction at muuni hill for
		distributing water from muuni sump and pipeline
		distribution
		Regulation and Control of borehole development
	Housing sector	Establishing housing cooperative and housing
		fund
	Urban Agriculture	Construction of aggregation centers in the
		municipality
		Recruit additional extension officers
		Value addition of agricultural produce
		Strengthen market linkages
		Provision of certified farm inputs
	Community	Establish youth empowerment programmes
		including sports
		Establish recreation centers
		Establishment of the municipality talent centre

Ward	Sector	Comments From The Stakeholders
	Health Sector	•Upgrade Emali health center to Level 4 status
	Waste Management	 Construction of modern sewer sytem for Emali town Establish a DTF in Emali town Establish school feeding programme Acquisition and installation of the receptacles Acquisition of skips and skip loaders Establishment of the sanitary land fill
	Land and urban development	 Undertaking public land inventory to identify public land Surveying and titling of the market plots Beautification of the town through planting of appropriate trees Enforcement of animal control in Emali town to avoid human-animal conflict
	Environment	 Collaborate with national government to enforce road safety Promote sustainable sand conservation and utilization Planting of appropriate trees in the riparian reserve to conserve water
Mbitini Ward	Urban Infrastructure Improvement	 Construction of bridges along Muoni river upgrading of all earth roads installation of the flood lights and street lights within the municipality Proper drainage system within the municipality

Ward	Sector	Comments From The Stakeholders
	Water Supply	Water mapping on the potential sources of water
		within the municipality
		Construction of a mega water source along Muoni
		river
		Use of solar energy to power Kyumbe water
		project
	Urban Agriculture	Operalization of Kavuthu cold room
		Provision of extension of services to increase
		sustainability
	Community	Establishment of rehabilitation centers
	facilities	Establishment of social halls
		Establishment of a cemetery
		Construction of the sanitation blocks
	Waste management	Installation of adequate receptacles within the
		urban centres
		Acquisition of skips and skip loaders for waste
		management
		• Establishment of the sanitary land fill and
		recycling plant
		Establishment of the sewer reticulation system
		and treatment site
Nguu ward	Urban	Upgrading earth roads to murram status:
	Infrastructure	Grading Simba-uutini-Nthunguni-Kikumini-
	Improvement	Matiliku Road
		Grading Emali-Makasa-Kikumimi-
		Masumba- Wote road

Ward	Sector	Comments From The Stakeholders
		 Kikau- Mbulutini-Uthasyo- Mbukani-Thithi- Makasa Road Installation of street lights in Itutu, Kikumimi, Uutini and Makutano Markets
	Environment	 Afforestation of Matha hill Supply tree seedlings to farmers Awareness creation on Climate change adaptation
	Water Supply	 Construction of water infrastructure along Muooni River Test pumping Ndunguni Pri. School BH and distribute water to the community Water in Kaluki, Kikumini, Mithumoni and Ndunguni BHs Rehabilitatyion Kwa Ndumbi BH Rehabilitatation Kwa Ngilu Water project
	Land and urban planning	Planning and surveying of Thithi, Makutano and Matutu Market centres
	Urban Agriculture	Construction of dams for irrigation process Enhance credit access to farmers
	Community facilities	Establishment of Nursing home for the elderly
	Waste Management	Installation of the receptacles in the urban centres Establishment of the sanitary landfill

APPENDIX 2: ATTENDANCE LISTS

Mobilization, Sensitization and Awareness Creation Workshops Attendance List

	- 24	TIENT		
	GOVERNMENT OF MAKE	UEM		
	AND AWARENESS CREATION WORKSHO	OP ON CONSULIANCE SE	RVICES FORTRE	TARATION
SiNo	VENUE COMMING	DATE 1 9 2 CE Designation Mobile 1 mose	022 ID. No	Signature
	VENUE COMON COLONIA CO	Designation Model 1 192	022 ID. No	Signature
S.No	VENUE COMON COLONIA CO	DATE 1192 Designation 1496 01499042 011953	1D. No AB3TSIT T360372	Signature
S.No 1.	VENUE EMALI-SULTAN HAMUD MUST VENUE	DATE 1192 Designation 1496 01499042 011953	1D. No AB3TSIT T360372	Signature
S.No 1. 2.	VENUE EMALI-SULTAN HAMUD MUST VENUE	DATE 1192 Designation 1496 01499042 011953	1D. No AB3TSIT T360372	Signature
S.No 1. 2. 3.	VENUE EMALI-SULTAN HAMUD MUST VENUE	DATE 1192 Designation 1496 01499042 011953	1D. No AB3TSIT T360372	Signature
S.No 1. 2. 3.	VENUE EMALI-SULTAN HAMUD MUST VENUE	Designation Model 1 192	1D. No AB3TSIT T360372	Signature

No	Name	Department/Organization	Designation	ID. No	Signature
7.	PETER K. HIMLK		6740349992	1361924	ge-
	Dominic M- NAMBUA	E	0111323650		()
9.	TRaces N. Muire		07/3 3-2 945		
10.	Fines Mutual		0712639471		
11.	WILLIAM KINGER		0706271507		
	Abdreco mutula.		0492626754		
13.	Norah k. Muniq				
14.	Sechine m mutica		0722349714		
15.	Security for mutica		076583143	21186382	0
16.					
17.	JosePH . K. KavivyA		0725973578	2600026	- Sitt
8.	Theophillus Dunba		0711953299	10799172	丰
8.	Garge Mulings		0723398764	1201468	11/10

S.No	Name	Department/Organization	Designation	ID. No	Signature
7.	PETER V. MANCH		6740349992	7361924	de
0.	Bominic M- NAMBUA	26	0111323650		
9.	JAMES N. Muia		07/3 5-8 445		
10.	FARES MUTICAL		0712689471	7360276	THES
11.	WILLIAM KINDLIGH		0706271501	10759789-	and
12.	Abedneco mutaini		0492626454		
13.	Moran u. muner		0722349714		
14.	Sickline m mutter		0705583143		
15.			0,0000140	1100352	
16.	JOSEPH . K. KAVINYA		270562774	0/ 06	Sinak
17.	Theophillus Dunba		0725973578	103000	JOHN
18.	GOVE Mulings		0723398764		THE

S.No	Name	Department/Organization	Designation	ID. No	Signature
19.	JOSEPHAT MULTON MUNDALY		19220	2608551	New
20.	Mwanzia Karlo		0729044111		March 16
21.	Jan 1900	Hawkers	0722 236208	8725037	DMM
22.	Grace M. Mawer	Manuero	0701294176		
23.	I and will amile	<i>a</i> 01	0722143 699		all
24.	Joseph M. Suka	J. sond as how	070 486491	2/2024	Na.
25.	Stephen Kimma		1,100111	701002463	14
26.			6724367272	2666236	figuet.
27.	Simox' MNSDI		07-2088172		-a-
28.	Max Neamer	Micc. Der.	0717210574	27193645	de
29.	Anne Muthra	Emali-Sulta	Wy 072237081	15 99327	()
30.	Alex Athrie	Consultant	0423291681	22757581 3	HAMA

.No	Name	Department/Organization	Designation Phone Number	ID. No	Signature
31.	asfrey N. Satin	1 - 0-	1 Mone Mynsy		6
32.	Rose Mulio	Land	Planel	28259585	
33.	0	Finance	Male	Barriere1	ag.
34.	Pasco n Komy		0721 907002	21337065	#
35.	Kreacon Talion	F,	071221308	72720	47 0
35.	John Mus Michael		0791709273	37911603	livel
36.	Beatice Kambua		0707438960		NA P
37.	Angaracia Kakumbi		-	_	100
38.	How Cosmos Roca	roca	0723415921	20293614	wh'
39.	Samuel Mander	B 1500-	0728903317		112
40.	Joseph Janti	Mes office	0768679081	2887071	THE
41.		,			1
42.	Ruth holonge	B. Lasy	07-107-77-373		Ruth

S.No	Name	Department/Organization	-Designation	ID. No	Signature
43.	/ 01		Phone Number		Signature
44.	Joseph Malling		07/1497567	9834267	Alle
45.	DEUBEN M. NOUMA	bron Chamman	0213115351	14429241	AL ANDE
46.	ELIZABRIH	Residence	0734987829	28923044	Llox
47.	John	MUTYA	0294198390		
	Rose obidi		0720680655		
48.	Ruth Maing			28509295	
49.	party		0700876810	9634366	mwthat'
50.	n				
51.	Ruth m. munds		0700002616	5058226	R
52.	Erick Museulos		07256313	11108073	And
	Mutua Kanyumu		0722603115	7000548	
53.	Also Mwendwa	amo	0720938567	21194637	Land
54.	Kinjantin Cleanes	Touth Clader	0713235113	26893464	11

S.No	Name	Department/Organization	Designation	ID. No	Signature
55.	Pung Tolige	EMGLI-Sulten Hamuel Khanc	PG Procumentage	13616109	pre
56.	Alex Muendus	amc	Village Admin	21194637	Andreh
57.	Aron Natus	Guc.	Ward Achs.		Al
58.	ROSALIA N. KITILI	EMMU AGRI-CBD		28501143	Resc
59.	May N N dota		07 29 260849	20805954	Mari
60.	Faith mumo		0707665339	25532709	Fair
61.	Magret Musyoki		07200 55525	134906253	Mus
62.	winted maingi		0794486638	11001	March
63.	Rose m. muine		0791217625	7792 880	0
64.	catherine ndulku		0708902096	3a 99588A	6
55.	Lucy rdam		0724898931	30,500,481	416
6.	Many Nyambura		0715386914		HM

S.No	Name	Department/Organization	Designation	ID. No	Signature
67.	JUBBLI MUTHANI		Resident	1989507	Meetalu
68.	elly Trubucation		VIC- charty Cross	1345733	Heary
69. F	Rockey Nolony	151 10 10 10 10 10	Memsor	21008141	Cielenio
70.	HUSSIER MUIDS		D720734723	38126607	Ca.
71. D	4. Somma Xeriam		CECM	2209175	72
72. V	Killiamson m. Kalwii		524 W. Klass 0796520034		Alteres -
16	NOTITE NATIONALLY LEANUS K. PETER		0768524588	34060150	+
75.	osephones. Mm c		071875463	15496266	un
76. Z	oranic M Mulans		0716309004	2868,8690	NO.

S.No 43.	Name	Department/Organization	Designation Phone Number	ID. No	Signature
	Joseph Molhery		0711497567	9834267	Alle
44.	BEUGEN M. NOUMA	bon chairman	0213115351	14424241	A Anthon
45.	ELIZABETH	Residence	0731987829	28923044	Llox
46.	John	MUTYA	0294198390		-
47.	Rose obudi	7+	0720680655	28509295	
48.	Ruth Maingi		0700876810		
49.	, so in		10081000	1034366	True france
50.	Buth m. munds		0700002616	5058226	10
51.	Exile Musembri		072256313	11108033	And
52.	Mutua Kinyuma		0722603115	7000548	
53.	Alas Mwendwa	ame	0720938167	21194637	and

Presentation of the Draft Plan to the Stakeholders Workshop for Validation -Attendance List



HTHGA



DEPARTMENT OF LANDS, URBAN DEVELOPMENT, ENVIRONMENT AND CLIMATE CHANGE EMALI-SULTAN HAMUD MUNICIPALITY OFFICE OF THE MUNICIPAL MANAGER P.O. BOX 78-90300

	P.O. BOX 78-9 MAKUEN PUBLIC ATTEND	NI IN			
Veb: www.makueni.go.ke				Email: emalisultan munic	ipality@makueni go.kc
activity Emali - Cultan Han	NO LOOP VALIDA	TION			
- · · · · · · · · · · · ·	Don of Market		5	29th SEPT	EMBER 2023
Venue: - Sultan Hamud &	Jean and I tarked		Date:		
		GENDER	AGE BELOW 35 ABOVE 35	PHONE NO.	SIGNATURE
NO NAME	DESIGNATION	MALE FEMALE	BELOW 35 ABOVE 35	0727215114	des &
Stansa Fedhili M.	Renaissance limited		12	071637700	
Kennedy Mutungo	Denaissance limited		1	07-1596379	
Wignitten Frie	Ranaissance Ylan Lte		1.	072524616	700
EVERLYN M. MULL	DA WARD ADMINI - KASI	KEU	1,/	6729479D4	(2)
ISAMMY -M. MULI	Business man	1	1	07124	09 843 Da
REGINA NOW				07715243	200 000
JOSEPHINE MWOLDLE	o PUTEACHER BUSINES	ss V		272116	
AGRES MUTINDA	CHARLALDY	1./	1 1/2	07242776	
CIABRIEL NGONYO	Boda Bode	1	1	102787022	
. Julius nutua	Cercal Man	1	-	0723227	11.0
Mhatha Kimeis	Clman Sultan		1	0721424	
1	Countre Mor.			6721.241	11 1110
	Digwesna	V		0752658	1 00 1-1
1 Jabliae Mara	Besones	V	1	07/5268	
- 20 20'S Musing	Control of the Contro		1111	10112632	840

	NO	NAME			GEN	NDER	A	GE	PHONE NO.	SIGNATURE
			DESIGNATION	ID NO.	MALE	FEMALE	S35			10-1
	17.	HAWA AHMED		20276982		V		V	0721426249	120
	18.	Dungan Nzing	Sutter Hemil	13686887	/			V	0724 19049	
	19.	FEFTON MY 1150	Cultan Hamud	2/397112	2				07033600	He
	20.	Kolum Muhimin	101 office (Municipal	40137253	./		V		0748288206 -	1/2
	21.	SAMUEL UMBWI	PHO	3,16331-69	U		V		0798382188	9
	22.	11 Lus 11- Hz Kali	Lumin Sua Loc.	2979115	1	20			0727 264808	II kel
	23.	hoise while	Scotines HAMUS	7794274	1	L			0722156945	100
,	24.	Mathous tolk!	S-TriD	24478213	V		T	1	107282 to2335	ann
		Deusese to. HANDI	m·C·A	11647379	1			1	10727963176	713
	20	Nicholas M. Kitetu	Sultan hanned	25464092	1/		V		079895045	ps.
	1 27 1	Tames MULA 29	farmer	160096					0717/40364	1
	20	Estres Mangela	1	23959557	V			~	0729491311	Saugel
	29	, , , , ,	NON'S Office	282[4592]	V			,	N722 277959	DA ST
	30.		B-Maen	10274114	V			1	0974-889832	1 11
	31.		Sulfan Hamud	42484003		1			0115 393242	100
		Uzabeth Mutiso	VAC.	10799303	1			v	07/4659729	Combra
	10	snalhati m wouldo	Sultan - Humand	CON 1068113	0		1		070195952	# Adabal
		- Mamne		2/1905/			1	L	-	
	34. PA	TRICLE MINITHAVA	SILJan HAMUD	0 100	15 V		+	+	09-10 35018	100



DEPARTMENT OF LANDS, URBAN DEVELOPMENT, ENVIRONMENT AND CLIMATE CHANGE EMALI-SULTAN HAMUD MUNICIPALITY OFFICE OF THE MUNICIPAL MANAGER

	www.makueni.go.ke ity: EMALI - SULTAN HAMI	STAFF ATTENDAD D MUNICIPALITY ID			MOITA	MEE	mail: emalisultan municip	pality a makueni go ke
enu	SULTAN HAMUD OPEN	AIR MARKET			Date		TH SEPTEMBE	e 2023
0	NAME	DESIGNATION	GE	NDER	AGE BELOW 35	ABOVE 35	PHONE NO.	SIGNATURE
	Thomas Tuta	Deputy Danger	V	FEVERE	BELOW 33	ABOVESS	CASIMUS H37	HAT:
	STEPHEN MUHANIA	MUNICIPAL SUR ACCOUNTANT	1		1		2711352008	4
	Evan Thisily	E Conomist	1	-	1		07207465	1
	Geoffrey Muting	Sc Physical Planner	N	1	V		0721921861	
	Frank! Muli Jeseph	Municipal Water officer	1		1		24177145	Sagar
	EVERYN MULLIA	GMC - W/ADMINI KASKE	4	~		1	0725246168	4 HILLS
	BONIFACE K. KAMUYA	CHIEF	V			/	0722 999 93	31 (m)
	BERIRICE HGULI	M.C.A Officer		1	V	1	072486881	4
	CAMURE M. MAWEY	me a offer	5 V				0729324 63/	Soul
	Allquit y, Naonzi	SCA-KiloMi	1			/	07229197	- 12ther -
	GLORIA MHGA	A.C.C - KIOY		-	1		07126358	42
	REUBCII JOI. LANAI	m.c.A.	V			1	07229631	74 112
	TO NATHAN M. WAMBUA	Y/Ad- Kiou	V			\ v	1 107974110	87 perone
	SHADRACK MAKAN	MCN's Office	V	/	1 4	1	0722277	98 Jan
		The same of the sa						



GOVERNMENT OF MAKUENI COUNTY



DEPARTMENT OF LANDS, URBAN DEVELOPMENT, ENVIRONMENT AND CLIMATE CHANGE EMALL-SULTAN HAMUD MUNICIPALITY OFFICE OF THE MUNICIPAL MANAGER P.O. BOX 78-90300 MAKUENI PUBLIC ATTENDANCE LIST

enu					LIDATIO			
	EMALI CATHOLIC CHU	RIH SOCIAL HALL			Dat	e:2 \$	10912023.	
			GE	NDER	AGE		PHONE NO.	SIGNATURE
0	NAME	DESIGNATION	MALE	FEMALE	BELOW 35	ABOVE 35	PHONE NO.	AA A
	(10 P 1/M. 10.00	VAdmin		~		~	0720699658	V
	Alex Muney	levassance Latel	-			-	A25791681	- dana
_		Committee	V.			V	0727939814	tree.
	PETER SILA MAILE	Chairmany Hawkers	V			~	0769954-339	Jew 11
	Francis Mwangangi		1		~		072725514	MAZ.
	LATENSE FROMIT	Renaissance Planning Ltd	V		~		0716377507	1
	Kennedy Mutunga		/		1/		0716963799	ell
	Kirgithe Eric	Renaissance Planning Ital	V	~			-	
	FEPHEN KISING'II	PrA		. /		17	071115200	on proof
	MARY-M. MOLABER	rava control part				/	0722398228	1
	Cours Mutet	Commenty Concern	V				0703596796	Thu PAI MA
	DETER MULY PM-MACK	LAND /BAD /com/see	V				0/035/0/10	the best of the
1	110107 1111	SHIP'	-			V	U721907001	*
+	O - Jaran	CDC EMPLIMILALA	V					
1	PASCO MUTHIAM LOMY			/			0729200849	Marie
.	Many N Ndata	Degident - Emili	1				011367706	C. C.

NO	NAME.	Dreicy error		GE	NDER	A	GE		
	4	DESIGNATION	ID NO.	MALE	FEMALE	≤35	>35	PHONE NO.	SIGNATURE
17.	KRUBEN NEUMA	TOOUN CHATENAN	14624241	/			1	0213115351	THE P
	Andrew Kitwi	Municipal Engineer.	2324948	V			V	0726226673	Atte -
19.	anima Kina	GREEN GREEN	21735275))	01131 291 49	4.
20.	SIMAN MUTHORA	GRRETT AMEDI	13791687)			~	0726667606	Rungille
21.	LETHER MULKEL Kijo	GREEN STILL	21403033		V		V	0717099037	BR
22.	Agnes NAINELS Kins	Edimer	21031482		~		~	0721727262	Minda
23.	Dorothy Muni Hzamo	Green Groccer	963444		~		V	0729313334	Derway
24.	Florence Karante 14	CHECK Gracce	9635409		~		5		tempe
25.	James mutua	Green 11	20548423					0720546637	For
26.	Samuer I Sombe	Green Grocer	4641393	L			V	0745359414	AMORAL
27.	Rodals Moleny	Green Graces	21208141	-	4		-	-072087550	recip
28.	Ratings mutie	Tourism	1055716	1				0/24761020	10 -
29.	Dominic M. Mulania	Catethist / 32 cramentals	2565 8640	V			V	0716309004	CHAN'
30.	Dose on Muting	Soka minga	7792880				87	0791217625	200
31.	monica cammy	SOKODÍ	P165089	-				0 92 93 60	06 0
32.	Mary N Francis	Green grocer	2996687		U	1	V	67000 59295	MAD
33.	EMBERT MUTHERNI GHEOI	Risidera	0989507					0721416670	Strelahr
34.	James Wanting	BUS DARK Chr	2601999	-				07/72/9/16	-4





DEPARTMENT OF LANDS, URBAN DEVELOPMENT, ENVIRONMENT AND CLIMATE CHANGE EMALI-SULTAN HAMUD MUNICIPALITY OFFICE OF THE MUNICIPAL MANAGER P.O. BOX 78-90300 MAKUENI

Web:	www.makueni.go.ke	STAFF ATTEND	ANCE	LIST			Email: emalisultan mun	icipality a makueni go ke
	ity:.NNUNLLIPALNATEOLATEO	•						
10	NAME	PESICNATION	GE	NDER	AGE		PHONE NO.	SIGNATURE
	NAME	DESIGNATION	MALE	FEMALE	BELOW 35	ABOVE 35		SIGNATURE
	THOMAS TOTA	DIDIE	~			V	0721448437	MALE .
	Jennifer Mwenze	VAdmin		V		V	J-20699658	THE !
	Kelvin Mutungwa	ICT	1		V		0748868306	the
	Marin Ayus.	Municipal GIS officer.	~		~	1	0716726126	7 ·
	Angela Mwania	HRMOD		/	/		0701994998	無心
	Mark Namez	Admiy	V		1		67135735616	18than
	muladi mutad	land swuger	V		V		0,40924250	1
	Shadrow Ndanto Ki	Drives	-		V		0719738486	ATTO
	JoHN michael	ICT			/	1	0791709273	duste
).	STEPHEN KISING'U	pra senator	V		V	1	07/040917	o As
	FRANCIS MISTISS	Wilstamone	V			~	0722491104	
2.	While North	m· m	/			/		1
1.	Samel May	ptto	V		V		AX08385166	
1.	An Mahr	Wood Admi.	V		1		021015752	5 Ach
i.		Structural Engineer	V			1	072779722	Jan Xa
_	Dan OKeyo	1111 05	/		1/		2260620-01	Model

NO	NAME	DESIGNATION	ID NO.	MALE	NDER FEMALE	A SJS	GE >35	PHONE NO.	SIGNATURE
17.	Robert Kamula	ward manager small mutalet			FEMALE	535	>35	1490825212	1-2
18.	BOMFACE MANIBUA	BO'M Lyan hence		V		-	-		them
19.	Merry VISI	- 0.					-	0723384229	
20.	STEPHEN MYLIA		24178733	1	V	/	V	0725230089	
21.	CARO KINUYA	MusiciPAL ACCOUNTING				1			9
22.	Kuliamson m. Kalwii	OCA - W. Wast	204843406	V	V	/		0711642517-	1 11 11 11 11 11 1
23.	Semson Main	WA. Kront	7001620	1		-	1	072131981	The state of the s
24.	Rose Mutici	NAKO	39td 1tt1	-	V	-	1	10 12929994	
25.	Alex Namby	A SCEET- K-WET	21 13676	V		1	1	0727839M	Ostor
26.	ALEXCEN NORIEI	SCA K-WEST DRIVER	21873089	V		1	1	0721621239	Minio
27.	1) 200	The Market British	118/3041	+		1	1	0/2/02/251	-Amu
28.				1	1		1		
29.	1			1	1	+			1
30.			1.5	1			1		
31.	* Jan 1977		-						
32.			1	1					
33.			1						
34.							1		
35.	200					1	1		
36.			6 7						
37.									
38.									
39.									
40.							1		
					1	1	1		
41.						1	1		
42.	No. of the last of			-	_	-	-		



GOVERNMENT OF MAKUENI COUNTY



DEPARTMENT OF LANDS, URBAN DEVELOPMENT, ENVIRONMENT AND CLIMATE CHANGE EMALI-SULTAN HAMUD MUNICIPALITY OFFICE OF THE MUNICIPAL MANAGER P.O. BOX 78-90300 MAKUENI PUBLIC ATTENDANCE LIST

Web	: www.makueni.go.ke							
Acti	vity: MUNITERRY INTERRA	TED DEVELOPMENT P	LAN VA	HOAL	an ·		Email: emalisultan muni	cipality@makueni.go.ke
Veni	ue:EMALI CATHOLIC CHO	ECH SOCIAL HALL			Da	e: 21	09/2023.	
NO	NAME	DESIGNATION		NDER	AGE			
1.		DESIGNATION	MALE	FEMALE	BELOW 35	ABOVE 35	PHONE NO.	SIGNATURE
2.	JOHN S. MUTUA					V	079083835	Milin
3.								
4.								
5.								
6.								
7.								
8.	3.7							
9.	de la companya de la							
10.								
11.								
12.								
13.								
14.								

esentation of the Draft Plan to the Municipal Board A	ttendance List

Emali-Sultan Hamud Municipal Integrated Development Plan (2023-2027)

GOVERNMENT OF MAKUENI COUNTY





EMALI-SULTAN HAMUD MUNICIPALITY

OFFICE OF THE MUNICIPAL MANAGER P.O. BOX 78-90300 MAKUENI

Web: www.makueni.go.ke

Email: emalisultan.municipality@makueni.go.ke

ATTENDANCE LIST.

Date: 6TH October, 2023

EVENT: EMALI-SULTAN HAMUD MUNICIPAL BOARD SPECIAL MEETING

VENUE: SEO HOTEL-MACHAKOS

S/NO	NAME	DESIGNATION	P/NO/ID	MOBILE	SIGNATURE
		0	No.	No.	110
1	JULIUS MUSAU	MEMBER	31579293	0708542133	thun
2	Anderson Maltik		5273795	07225255	
3	Justeson Dundi	Col board Herber	20880792	antheast	
1	Philip Ngila	Board Secretary	21262234	0724111029	Luleh
5	Stanley Ryglo	Board Member	23265089	072039602	5
5	MARY NDWKY	Boad Member	12721022	SINISSOCEO	Def.
7	Anne Muthos	CHAIR	9932767	072237081	+T De
1	Doninic M. Hathele	Board Member	4835977	0721236334	Michie
1	Bij Kenneth Ngley	Droebo Lard Pan	2006043991	0721249469	892:
.0	, ,				20
1					

GOVERNMENT OF MAKUENI COUNTY





EMALI-SULTAN HAMUD MUNICIPALITY

OFFICE OF THE MUNICIPAL MANAGER P.O. BOX 78-90300 MAKUENI

Web: www.makueni.go.ke

Email: emalisultan.municipality@makueni.go.ke

ATTENDANCE LIST.

Date: 6TH October, 2023

EVENT: EMALI-SULTAN HAMUD MUNICIPAL BOARD SPECIAL MEETING

VENUE: SEO HOTEL-MACHAKOS

S/NO	NAME	DESIGNATION	P/NO/ID No.	MOBILE No.	SIGNATURE
1	Kiroithe Eric	Consultant. Eng.	33804922	071596379	Ed
2	phineas musiti	consultant	29451493	0778634574	A
3	Ctansa Fashir	Consultant.	36472609	0127255	e the
4	Jacinta Mathey	Consultant	32443531	0706458497	· The .
5	Hex other	Conscientant	22151581	0725741681) whater
6					
7					
3					
)					
0					
1					
2					
3					